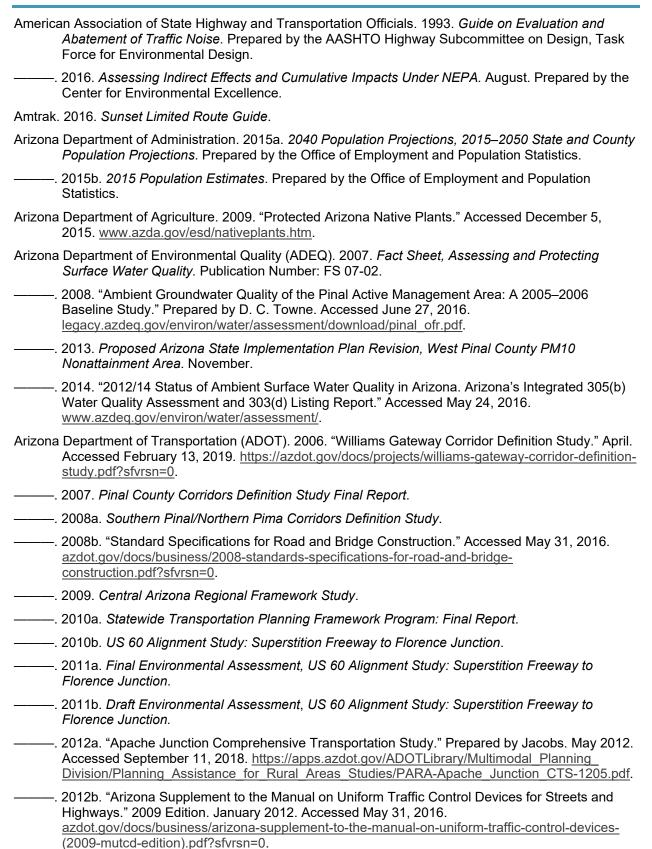
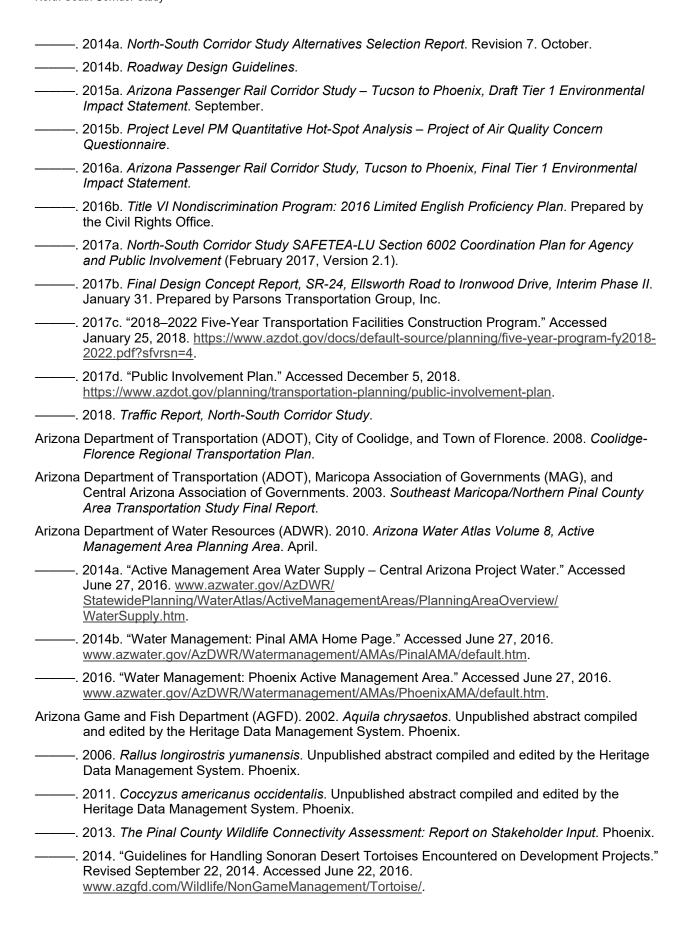
7 References





- ——. 2017. On-Line Environmental Review Tool, Project ID: HGIS-02473. Accessed November 16, 2017.
- Arizona Geological Survey (AZGS). 2000. "Geologic Map of Arizona." Accessed February 2016. <u>www.azgs.az.gov/services_azgeomap.shtml</u>.
- ———. 2011. "Suggested Guidelines for Investigating Land-Subsidence and Earth Fissure Hazards in Arizona." Arizona Land Subsidence Interest Group; Contributed Report CR-11-D. Accessed June 22, 2016. repository.azgs.az.gov/sites/default/files/dlio/files/nid1272/cr-11-dazef guidelines final 0.pdf.
- ——. 2016a. "AZGS Maps Earth Fissures." Accessed February 2016. www.azgs.az.gov/effc.shtml.
- ———. 2016b. Geologic Map Database for Aggregate Resource Assessment in the Phoenix Metropolitan Area and Surrounding Regions, Arizona.
- Arizona Wildlife Linkages Workgroup. 2006. *Arizona's Wildlife Linkages Assessment*. Accessed May 9, 2016. https://www.azdot.gov/docs/planning/arizona wildlife linkages assessment.pdf.
- Beier, P., D. Majka, and T. Bayless. 2006. *Arizona Missing Linkages: Ironwood-Picacho Linkage Design*. Report to Arizona Game and Fish Department. School of Forestry, Northern Arizona University.
- Brodbeck, Mark. 2018. Supplemental Inventory of Historic Buildings, Structures, and Districts for the North-South Corridor Study, Pinal County, Arizona. HDR. Phoenix, Arizona.
- Central Arizona Governments (CAG). 2015. CAG Regional Transportation Plan. March.
- ——. 2017. "Transportation Improvement Program." Accessed January 25, 2018. www.cagaz.org/Departments/tpt/TIP/CAGTIP FY2017 FY2027 RCApproved.pdf.
- City of Apache Junction. 2010. "Apache Junction 2010 General Plan." Accessed March 1, 2016. www.ajcity.net/DocumentCenter/Home/View/3412.
- ——. 2012. Comprehensive Transportation Study.
- City of Coolidge. 2014. "City of Coolidge 2025 General Plan." Accessed March 1, 2016. www.coolidgeaz.com/index.asp?Type=B_BASIC&SEC={62B5BDAF-48FC-48AE-BB3F-87EE09242ECC}.
- City of Eloy. 2011. "City of Eloy General Plan Update." Accessed March 1, 2016. <u>eloyaz.gov/</u> DocumentCenter/Home/View/41.
- City of Mesa. 2014. "Mesa 2040 General Plan." Accessed March 17, 2016. www.mesaaz.gov/home/showdocument?id=12298.
- Corman, T. E., and R. T. Magill. 2000. Western Yellow-billed Cuckoo in Arizona: 1998 and 1999 Survey Report. Nongame and Endangered Wildlife Program Technical Report 150. Arizona Game and Fish Department, Phoenix, Arizona.
- Darling, Andrew J. 2016. Technical Summary Traditional Cultural Property Overview for the Proposed North-South (NSC) and SR 24 (Pinal County) Freeway Corridors, Maricopa and Pinal Counties, Arizona. Southwest Heritage Research, LLC. Dallas, Texas.
- ——. 2017. Traditional Cultural Property (TCP) Evaluation of Proposed Alternative Alignments for the North-South Corridor (NSC) Project, Pinal County, Arizona. Southwest Heritage Research, LLC. Dallas, Texas.
- Ehrlich, P. R., D. S. Dobkin, and D. Wheye. 1988. *The Birder's Handbook: A Field Guide to the Natural History of North American Birds*. New York: Simon & Schuster, Inc.
- Energy Information Administration. 2012. Monthly Energy Review.
- Environmental Data Resources Inc. (EDR). 2015. EDR Datamap Environmental Atlas, ADOT North/South Corridor Study. May 28.
- Federal Highway Administration (FHWA). 1981. Visual Impact Assessment for Highway Projects.

- ——. 1987. FHWA Technical Advisory T 6640.8A Guidance for Preparing and Processing Environmental and Section 4(f) Documents. —. 1992. Secondary and Cumulative Impact Assessment in the Highway Project Development Process. April. https://www.environment.fhwa.dot.gov/nepa/impact_assessment highway dev.aspx. -. 1996a. Community Impact Assessment: A Quick Reference for Transportation, Publication No. FHWA-PD-96-036. September. Accessed June 21, 2016. www.fhwa.dot.gov/livability/cia/quick reference/index.cfm. 1996b. Measurement of Highway-related Noise, Publication No. FHWA-PD-96-046. —. 2001. "Migratory Bird Treaty Act and Executive Order 13186." Accessed November 15, 2015. www.fhwa.dot.gov/environment/migbird.htm. —. 2009. "Manual on Uniform Traffic Control Devices." Accessed May 31, 2016. mutcd.fhwa.dot.gov/. —. 2010. "Interim Guidance on the Application of Travel and Land Use Forecasting in NEPA." Accessed June 17, 2016. https://www.environment.fhwa.dot.gov/projdev/travel_landUse/ travel landUse rpt.pdf. —. 2011a. Supplement to January 28, 2008 "Transportation Planning Requirements and their Relationship to NEPA Process Completion." February 9. —. 2011b. Highway Traffic Noise: Analysis and Abatement Guidance. ——. 2012a. Information: Interim Guidance Update on Mobile Source Air Toxics Analysis in NEPA. December 6. —. 2012b. "Section 4(f) Policy Paper." Accessed December 19, 2018 https://www.environment.fhwa.dot.gov/legislation/section4f/4fpolicy.aspx. ———. 2015a. Guidelines for the Visual Impact Assessment of Highway Projects. —. 2015b. Environmental Justice Reference Guide. April 1. —. 2016. "Livability Initiative." Accessed June 21, 2016. www.fhwa.dot.gov/livability/.
- Federal Transit Administration. 2012. Environmental Justice Policy Guidance for Federal Transit Administration Recipients. FTA C4703.1. August 15.
- Gila River Indian Community. 2015. "About Gila River Indian Community." Accessed May 8, 2016. www.gilariver.org/index.php/about/history.
- Griffith, G. E., J. M. Omernik, C. B. Johnson, and D. S. Turner. 2014. *Ecoregions of Arizona* (poster). U.S. Geological Survey Open-File Report 2014–1141, with map, scale 1:1,325,000. Accessed December 3, 2015. dx.doi.org/10.3133/ofr20141141.
- Haynes, L., and S. Schuetze. 1997. A Sampler of Arizona's Threatened and Endangered Wildlife. A Cooperative Project between the Arizona Game and Fish Department and Arizona Department of Agriculture.
- Hughes, J. M. 1999. "Yellow-billed Cuckoo (*Coccyzus americanus*)." In *Birds of North America*, No. 148, edited by A. Poole and F. Gill. Philadelphia: Birds of North America, Inc.
- Johnson, R. R., L. T. Haight, and J. M. Simpson. 1977. "Endangered Species vs. Endangered Habitats: A Concept. In *Importance, Preservation, and Management of Riparian Habitat: A Symposium* (proceedings), R. R. Johnson and D. A. Jones, technical coordinators, 68–74. July 9. USDA Forest Service General Technical Report RM 43, Tucson, Arizona.
- King, Thomas F., and Ethan Rafuse. 1994. *NEPA and the Cultural Environment: An Assessment and Recommendations*. Prepared for the Council on Environmental Quality. CEHP, Washington, D.C.
- Krueper, David J. 1993. "Effects of Land Use Practices on Western Riparian Ecosystems." In *Status and Management of Neotropical Migratory Birds*, Deborah M. Finch and Peter W. Stangel, editors,

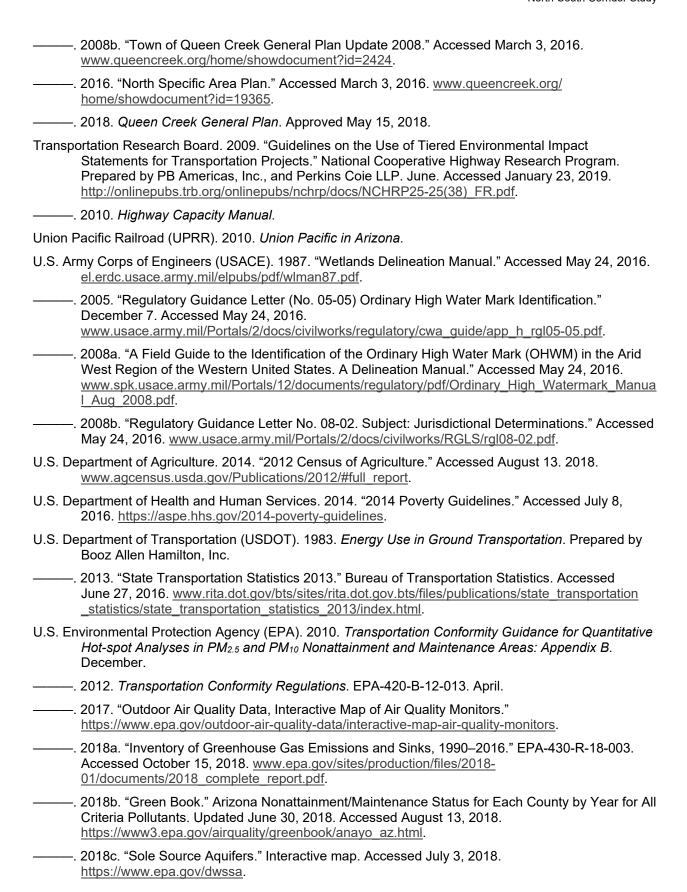
- 331–338. September 21–25, 1992, Estes Park, Colorado. General Technical Report RM-229. Rocky Mountain Forest and Range Experiment Station, U.S. Department of Agriculture Forest Service. Fort Collins. Colorado.
- Lang, Robert E., and Dawn Dhavale. 2005. "America's Megapolitan Areas." Lincoln Institute of Land Policy. *Land Lines* 17(3): 1–4.
- Laymon, S. A., and M. D. Halterman. 1987. *Distribution and Status of the Yellow-billed Cuckoo in California:* 1986–1987. Draft Administrative Report, California Department of Fish and Game. Nongame Bird and Mammal Section, Wildlife Management Division, Sacramento, California.
- Levick, L., J. Fonseca, D. Goodrich, M. Hernandez, D. Semmens, J. Stromberg, R. Leidy, M. Scianni,
 D. P. Guertin, M. Tluczek, and W. Kepner. 2008. The Ecological and Hydrological Significance of Ephemeral and Intermittent Streams in the Arid and Semi-arid American Southwest.
 U.S. Environmental Protection Agency and USDA/ARS Southwest Watershed Research Center, EPA/600/R-08/134, ARS/233046.
- Lower Colorado River Multi-Species Conservation Program. 2008. Species Accounts for the Lower Colorado River Multi-Species Conservation Program. Bureau of Reclamation, Lower Colorado Region, Boulder City, Nevada. September.
- Maricopa Association of Governments (MAG). 2017. "FY 2018–2022 MAG Transportation Improvement Program." Accessed January 25, 2018. azmag.gov/portals/0/Documents/TIP_2017-06-28 FY2018-2022-MAG-TIP.pdf.
- Maricopa County. 2016. "Vision 2030, Maricopa County Comprehensive Plan." Adopted January 13, 2016. Accessed March 7, 2016. https://www.maricopa.gov/planning/pdf/vision-2030-plan.pdf.
- Maricopa County Department of Transportation. 2011. Major Streets and Routes Plan.
- ——. 2017. "Transportation Improvement Program, Fiscal Years 2018–2022." Accessed January 25, 2018. www.maricopa.gov/DocumentCenter/View/30572.
- McClure, C. J. W., E. A. Johnson, and R. Unnasch. 2016. Southwestern Willow Flycatcher (Empidonax traillii extimus) (SWFL) Basic Conceptual Ecological Model for the Lower Colorado River. Bureau of Reclamation, Lower Colorado Region, Boulder City, Nevada. June.
- Morrison Institute for Public Policy. 2008. Megapolitan: Arizona's Sun Corridor.
- Natural Resources Conservation Service (NRCS). 1991. *Soil Survey for Pinal County, Arizona Western Part*. U.S. Department of Agriculture, Soils Conservation Service.
- . 2016a. "Farmland Protection Policy Act." Accessed May 19, 2016. www.nrcs.usda.gov/wps/portal/nrcs/detail/?cid=nrcs143_008275.
- . 2016b. "Web Soil Survey." Accessed May 19, 2016. websoilsurvey.nrcs.usda.gov/app/.
- ———. 2016c. "Land Evaluation and Site Assessment." Accessed May 19, 2016. www.nrcs.usda.gov/wps/portal/nrcs/detail/national/landuse/?cid=nrcs143 008438.
- NatureServe. 2015. "NatureServe Explorer: An Online Encyclopedia of Life, Version 7.1." NatureServe, Arlington, Virginia. Accessed December 4, 2015. explorer.natureserve.org.
- NCS Consultants, LLC. 2011. *Memorandum (Draft) Geotechnical Assessment North-South Corridor Study US 60 to I-10, Pinal County, Arizona*. Federal Aid No. STP-999-A (BBM), ADOT Project No. 999 PN 000 H7454 01L. June 1.
- Oak Ridge National Laboratory. 2002. "Transportation Energy Data Book: Edition 22." Prepared by S. C. Davis and S. W. Diegel. Accessed June 27, 2016. cta.ornl.gov/cta/Publications/Reports/ORNL-6967.pdf.
- Pinal County. 2006. Small Area Transportation Study.
- ——. 2007. *Pinal County Open Space and Trails Master Plan*. Prepared by Logan Simpson Design Inc. Accessed August 13, 2018.
 - www.pinalcountyaz.gov/OpenSpaceTrails/Documents/FINAL%20Open%20Space%20and%20Trails%20Master%20Plan.pdf.

—. 2008. Regionally Significant Routes for Safety and Mobility Final Report. —. 2009. "Pinal County Comprehensive Plan." Updated November 30, 2015. Accessed March 1, 2016. pinalcountyaz.gov/CommunityDevelopment/Planning/Documents/CompPlan/ 00%20Comprehensive%20Plan%202013.pdf. —. 2011. Pinal County Transit Feasibility Study Final Report. 2015. Pinal County Comprehensive Plan. —. 2017a. "Regionally Significant Routes for Safety & Mobility – 2017 Update. Pinal Region." Accessed August 10, 2018. www.pinalcountyaz.gov/PublicWorks/TransportationPlanning/Documents/RSRSM%202017%20U pdate/FINAL%20APPROVED%20RSRSM 2017Update%2006%2008%2017.pdf. —. 2017b. "2017 Five-Year Transportation Improvement & Maintenance Program, 2016–2017 through 2020-2021." Accessed January 25, 2018. www.pinalcountyaz.gov/PublicWorks/TransportationPlanning/Documents/2017%20TIMP/06%200 7%2017%20FINAL%20APPROVED%202017%20TIMP%20BYS%2016-17%20THRU%2020-21%20Full%20Rpt%20w%20Map.pdf. Pinal Regional Transportation Authority. 2016. Pinal Regional Transportation Plan. May. Rautenstrauch, K. R., and P. R. Krausman. 1989. "Preventing Mule Deer Drownings in the Mohawk Canal, Arizona." Wildlife Society Bulletin 17: 280-86. Reijnen R., and R. Foppen. 2006. "Chapter 12: Impact of Road Traffic on Breeding Bird Populations." In The Ecology of Transportation: Managing Mobility for the Environment, edited by J. Davenport and J. L. Davenport, 255-74. The Netherlands: Springer. Southwest Traffic Engineering, LLC. 2015. Traffic Impact Analysis: Inland Port Arizona and Pinal Logistics Park, State Route 87/Houser Road. Prepared for Pinal Land Holdings. SRK Consulting. 2010. Technical Report for the Florence Project, Pinal County, Arizona, USA. Prepared for Curis Resources Ltd. and PCI-1 Capital Corp. April 25. Stewart, Caitlin, and Mark Brodbeck. 2017. Supplemental Class I Cultural Resources Inventory for the North-South Corridor Study, Pinal County, Arizona. HDR, Phoenix, Arizona. Stromberg, Juliet, Andrea F. Hazelton, Margaret S. White, Jacqueline M. White, and Richard Fischer. 2009. "Ephemeral Wetlands Along a Spatially Intermittent River: Temporal Patterns of Vegetation Development." Wetlands 29: 330-342. 10.1672/08-124.1. Sun Corridor Metropolitan Planning Organization (SCMPO). 2017. "Transportation Improvement Program, Fiscal Year 2016-2025." Accessed January 25, 2018. https://scmpo.org/wp-content/uploads/2014/05/16 32.pdf. Superstition Vistas. 2011. "Final Report & Strategic Actions. Full Report from the Consulting Team to the Steering Committee. A Vision for 21st Century Opportunities." Accessed June 27, 2016. www.superstition-vistas.org/2011/05/the-sv-final-report-is-now-available/. Texas Transportation Institute. 2011. 2011 Urban Mobility Report. Prepared by David Schrank, Tim Lomax, and Bill Eisele. September. Tohono O'odham Nation. 2014. "History & Culture." Accessed May 8, 2016. www.tonationnsn.gov/history culture.aspx. Town of Florence. 2008a. Town of Florence 2020 General Plan. 2008b. "Town of Florence Parks, Trails and Open Space Master Plan." Prepared by J2 Engineering and Environmental Design and Coffman Design. Accessed August 13, 2018. www.florenceaz.gov/wp-content/uploads/documents/Parks%20and%20Recreation

Town of Queen Creek. 2008a. Queen Creek Small Area Transportation Study.

-. 2014. General Plan Future Land Use Map.

/Documents/Parks,%20Trails%20and%20OPen%20Space%20Master%20Plan.pdf



N	2019. "2008 Rapanos Guidance and Related Documents under CWA Section 404." Accessed May 10, 2019. https://www.epa.gov/cwa-404/2008-rapanos-guidance-and-related-documents-under-cwa-section-404 .
V 8 <u>h</u>	rironmental Protection Agency (EPA) and U.S. Army Corps of Engineers (USACE). 2008. "Clean Nater Act Jurisdiction Following the U.S. Supreme Court's Decision in Rapanos v. United States & Carabell v. United States." Accessed May 24, 2016. https://www.epa.gov/sites/production/files/201602/documents/cwa_jurisdiction_following_rapanos_120208.pdf.
	n and Wildlife Service (USFWS). 2002. <i>Southwestern Willow Flycatcher Recovery Plan.</i> Region 2, Albuquerque, New Mexico.
	2009. <i>Yuma Clapper Rail (</i> Rallus longirostris yumanensis) <i>Recovery Plan</i> . Draft First Revision. Albuquerque, New Mexico.
٧	2014. Endangered and Threatened Wildlife and Plants; Designation of Critical Habitat for the Western Distinct Population Segment of the Yellow-billed Cuckoo. <i>Federal Register</i> 79(158): 48548–48652; Proposed Rule.
iı	2015. Candidate Conservation Agreement for the Sonoran Desert Tortoise (Gopherus Morafkai) in Arizona. Agreement between the U.S. Fish and Wildlife Service and Cooperating Agencies comprising the Arizona Interagency Desert Tortoise Team.
	2017. <i>Information for Planning and Conservation System Official Species List</i> . Consultation Code: 02EAAZ00-2016-SLI-0401. Accessed November 15, 2017.
	ological Survey (USGS). 2000. "Physiographic Provinces of the United States." Accessed October 6, 2015. www2.nature.nps.gov/geology/usgsnps/province/basinrange.html .
	2004. "Southwest Regional GAP Analysis Project Final Report; Digital Landcover Dataset for the Southwestern United States." <u>earth.gis.usu.edu/swgap/</u> .
	2015. "Earthquake Hazards Program, Quaternary Faults and Folds Database." Accessed February 24, 2016. <u>earthquake.usgs.gov/hazards/qfaults/</u> .