Date Processed	NO.	ADOT / COG / MPO	DESCRIPTION	NOTES	Date Approved by the FHWA/FTA	Processed By
3/18/2011	<u>87</u>	ADOT	New projects and project modifications.	Approved by the State Transportation Board March 18, 2011.	3/22/2011(FHWA)	Lupe Harriger
2/18/2011	011 <u>86</u> ADOT Highway Projects.		Highway Projects.	Approved by State Transportation Board on February 18, 2011.	3/15/2011(FHWA)	Lupe Harriger
2/14/2011	<u>85</u>	WACOG	WACOG 2011-2015 TIP Amendment #1.	Approved by Executive Board February 10, 2011.	2/22/2011(FHWA)	Lupe Harriger
1/28/2011	<u>84</u>	PAG	TIP Amendment #8.	Approved by PAG Regional Council January 27, 2011.	2/22/2011(FHWA)	Lupe Harriger
2/2/2011	Pinal Co. Hunt H Construction; Ac deleted projects Deleted Star Val Private and Loca		Amendment to the 2011-2017 CAAG TIP; Pinal Co. Hunt Hwy from ROW to Construction; Add Casa Grande SRTS; deleted projects in years 2018 and 2019; Deleted Star Valley Moonlight Dr project; Private and Local projects have been moved to their own category.	Approved by CAAG TTAC November 4, 2010, Management Committee November 18, 2010 and Regional Council January 26, 2011.	2/22/2011(FHWA)	Charla Glendeninç
1/24/2011	4/2011 82 CYMPO Add two Transportation Enhancement Grants: SR89 White Spar Bikeway Phase III, \$877,489, Gurley St. Pedestrian Enhancements, \$395,033, Add one Safe Routes to School Grant: Washington Elementary Infrastructure, \$190,659.		Grants: SR89 White Spar Bikeway Phase III, \$877,489, Gurley St. Pedestrian Enhancements, \$395,033, Add one Safe Routes to School Grant: Washington Elementary Infrastructure,	Approved by Executive Board January 19, 2011.	2/22/2011(FHWA)	Charla Glendening
1/21/2011	<u>81</u>	ADOT	Highway Projects.	Approved by State Transportation Board on January 21, 2011.	2/22/2011(FHWA)	Lupe Harriger
1/18/2011	<u>80</u>	MAG	Highway & Transit projects.	Approved by MAG Regional Council Executive Committee January 18, 2011.	1/19/2011(FHWA) 1/19/2011(FTA)	Lupe Harriger
1/18/2011	<u>79</u>	ADOT	ADOT Transit Projects for FY 2011.		3/17/2011(FTA)	Lupe Harriger
12/17/2010	<u>78</u>	ADOT	Four new projects.	Approved by the State Transportation Board December 17, 2010.	1/13/2011(FHWA)	Lupe Harriger
12/14/2010	77	FMPO	Transit Table 5		12/20/2010(FTA)	Lupe Harriger
12/9/2010	<u>76</u>	MAG	Amendment & Administrative modification, Highway & Transit.	Approved by MAG Regional Council December 8, 2010.	1/13/2011(FHWA) 1/13/2011(FTA)	Lupe Harriger
12/9/2010	<u>75</u>	PAG	PAG TIP FY 2011-2015 Amendment #7.	Approved by Regional Council December 9, 2010.	1/13/2011(FHWA) 1/13/2011(FTA)	Lupe Harriger
12/1/2010	<u>74</u>	ADOT	Procurement projects approved by PPAC December 1, 2010.		1/13/2011(FHWA)	Lupe Harriger
11/19/2010	<u>73</u>	ADOT	Various new projects & one deferred project.	Approved by the State Transportation Board November 19, 2010.	12/7/2010(FHWA)	Lupe Harriger
11/4/2010	<u>72</u>	PAG	Request to include PAGs FY 11-13 projects from their FY 2011-2015 TIP into the FY 2010-2013 STIP, also to include PAG TIP Amendments #1 thru 6.	Approved by PAG Regional Council on November 3, 2010.	12/8/2010(FHWA) 12/8/2010(FTA)	Lupe Harriger
11/3/2010	<u>71</u>	ADOT	Procurement projects approved by PPAC on November 3, 2010.		11/24/2010(FHWA)	Lupe Harriger

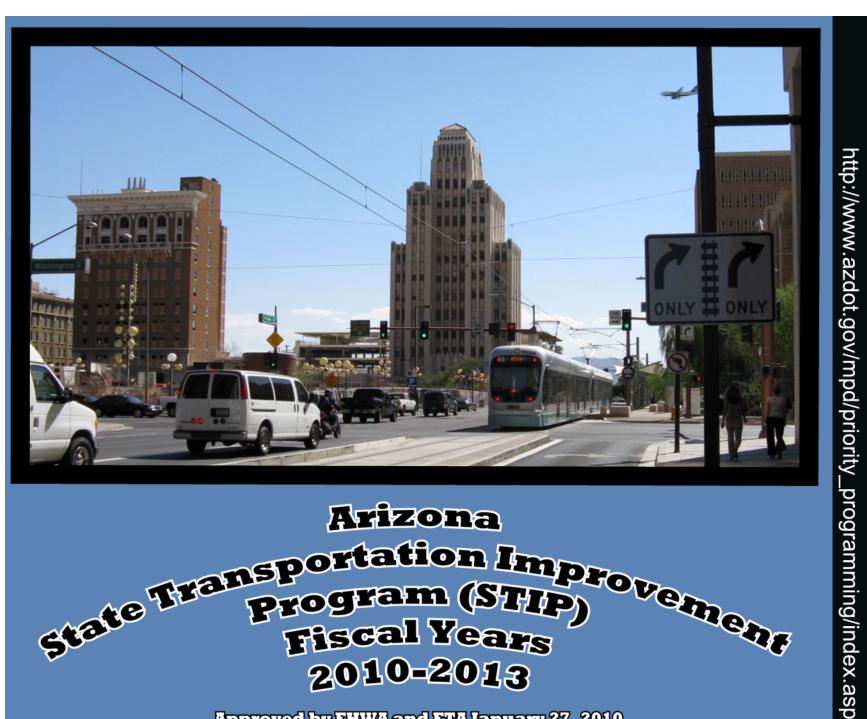
10/29/2010	<u>70</u>	MAG	Miscellaneous Highway & Transit projects.	Approved by Regional Council on October 27, 2010.	11/24/2010(FHWA) 11/24/2010(FTA)	Lupe Harriger
10/18/2010	<u>69</u>	ADOT	One new project approved by the TB 10/15/2010 and 2 previous deferrals.		11/19/2010(FHWA)	Lupe Harriger
10/1/2010	<u>68</u>	PAG	PAG TIP FY 2011-2015, Amendment #5 - Items A thru F.	Approved by Regional Council September 30, 2010.	11/19/2010(FHWA)	Lupe Harriger
10/1/2010	<u>67</u>	CAAG	Amendment to add Pinal County Hunt Highway, \$500,000 to the high Priority Project section of the TIP (earmark funds).	Approved by CAAG Regional Council 9/22/2010, CAAG Management Committee 9/9/2010 and CAAG TTAC on 9/2/2010.	11/19/2010(FHWA)	Charla Glendening
9/16/2010	<u>66</u>	ADOT	New projects & project modifications.	Projects approved by the State Transportation Board September 16, 2010.	9/22/2010(FHWA)	Lupe Harriger
9/14/2010	<u>65</u>	MAG	Highway ARRA project modifications and one new Safety project.	Approved by MAG Regional Executive Committee on September 13, 2010.	9/15/2010(FHWA)	Lupe Harriger
9/3/2010	<u>64</u>	ADOT	Procurement projects approved by PPAC on 9/3/2010 and one Scenic Byways project.		9/13/2010(FHWA)	Lupe Harriger
9/3/2010	<u>63</u>	MAG	Request is to add MAG's FY 2011-2015 TIP to the FY 2010-2013 STIP.	TIP approved by MAG Regional Council on July 28, 2010. Conformity analysis approved by FHWA on August 25, 2010.	10/26/2010(FHWA) 10/26/2010(FTA)	Lupe Harriger
8/25/2010	<u>62</u>	YMPO	Increase funding from \$240K to \$360K for Yuma County Load rating in-depth bridge inspection project (Table 5).	Approved by YMPO Executive Board on June 24, 2010.	9/13/2010(FHWA)	Lupe Harriger
8/9/2010	<u>61</u>	MAG	Delete PHX09-809T. Modify funding source on VMT07-618T to include \$245K (from deleted project) of Section 5309- Bus & Bus Facilities Discretionary funds, total project costs do not change.	Administrative amendment, did not go to Regional Council for approval.	12/6/2010(FTA)	Lupe Harriger
8/9/2010	<u>60</u>	MAG	CMAQ Flex transfer from FHWA to FTA.		8/23/2010(FHWA) 8/23/2010(FTA)	Teresa Kennedy
8/4/2010	<u>59</u>	MAG	One ADOT project, reconciliation of Local ARRA funds due to bid savings and one new Transit project.	Approved by MAG Reginal Council July 28, 2010.	8/9/2010(FHWA) 8/9/2010(FTA)	Lupe Harriger
7/21/2010	<u>58</u>	SEAGO	STIP amendment includes minor funding changes for the SEAGO Approved SHIP projects, change to Sierra Vista Fry Blvd, project from an ARRA to STP funded project for 201, and other minor changes to provide consistency for the local projects that are programmed to obligate in 2010.	SEAGO TIP amendment #5 approved by the SEAGO TAC July 15, 2010 and by the Administrative Council and Executive Board July 21, 2010.	8/13/2010(FHWA)	Mark Hoffman
7/21/2010	<u>57</u>	CAAG	Add ARRA Bid Savings project for Apache Junction Ironwood Drive, 16th Avenue to Broadway Ave, \$689,275.	Approved by CAAG TTAC June 2, 2010, CAAG Management Committee June 11, 2010 & CAAG Regional Council June 25, 2010.	8/13/2010(FHWA)	Charla Glendening
8/17/2010	<u>56</u>	PAG	TIP amendment #3, Item A dated 8/11/2010 and TIP amendment #4, Items A & B	Amendment #3 adjusts funding of the JARC and New Freedoms grants to actual amounts available and Amendment #4 adjusts funding of ARRA projects due to bid savings & adjusts	10/26/2010(FHWA) 10/26/2010(FTA)	Lupe Harriger

				STP Flexed funds to Transit.		
7/19/2010	<u>55</u>	ADOT	Deferred projects & new projects funded with FY 2010 Closeout.	Approved by the Transportation Board July 16, 2010.	8/13/2010(FHWA)	Lupe Harriger
7/15/2010	0 54 PAG PAG TIP Amendment #2, new project to purchase buses with STP Flex Transfer to FTA.			Administratively approved July 15, 2010 per direction from Regional Council July 1, 2010.	8/2/2010(FTA)	Lupe Harriger
7/12/2010	<u>53</u>		NACOG requested a STIP amendment or a number ofprojects to allocate ARRA bid savings.		8/13/2010(FHWA)	James Zumpf
7/8/2010	<u>52</u>	ADOT	Change funding from State to Federal for Lukeville Port of Entry.		8/13/2010(FHWA)	Lupe Harriger
7/8/2010	<u>51</u>	PAG	Amendment #1 to the FY 2011-2015 PAG TIP.	Approved by PAG Regional Council on July 1, 2010.	7/27/2010(FHWA)	Lupe Harriger
7/6/2010	<u>50</u>	FMPO	Revised Transit Table #5/Flex ARRA to Transit.	Approved by Executive Board on June 23, 2010.	7/30/2010(FHWA) 7/30/2010(FTA)	Lupe Harriger
	49	MAG	>>>VOID<<< SEE AMENDMENT NO. 48	Approved by Regional Council on June 30, 2010.		Lupe Harriger
7/6/2010	<u>48</u>	MAG	Miscellaneous Highway projects & ARRA related Local projects, reconciliation of Transit Projects & STP-Flex and CMAQ Flex.	Approved by Regional Council on June 30, 2010.	7/28/2010(FHWA) 7/28/2010(FTA)	Lupe Harriger
6/30/2010	<u>47</u>	ADOT	New & modifications to projects approved by PPAC on June 30, 2010.	Procurement Projects, will not be forwarded to the Transportation Board.	7/27/2010(FHWA)	Lupe Harriger
6/25/2010	<u>46</u>	FMPO	Corrections to 5307 Program, Tansit Table 5.	Approved by FMPO Executive Board on May 26, 2010.	7/2/2010(FTA)	Lupe Harriger
6/22/2010	<u>45</u>		Add Regional Signage and Striping in FY10, using HSIP funding and changing the project amount previously programmed using STP funding for the Pioneer Parkway for the total amount of \$1,133,000.	Approved by Executive Board on June 16, 2010.	7/27/2010(FHWA)	Charla Glendening
6/21/2010	<u>44</u>	MAG	Miscellaneous project modifications.	Approved by MAG Regional Council on May 26, 2010.	7/27/2010(FHWA)	Lupe Harriger
6/18/2010	<u>43</u>	ADOT	Miscellaneous new projects & project revisions.	Approved by PPAC June 2, 2010 and the Transportation Board June 18, 2010.	7/27/2010(FHWA)	Lupe Harriger
	42	PAG	>>>VOID<<< SEE AMENDMENT NO. 41	Approved by Regional Council on May 27, 2010.		Lupe Harriger
7/26/2010	<u>41</u>	PAG	TIP Amendment No. 9 (Two ADOT & various Local Project modifications).	Approved by Regional Council on May 27, 2010.	7/28/2010(FHWA)	Lupe Harriger
5/21/2010	<u>40</u>		Amendment to the MTIP to program Pioneer Parkway Reconstruction Project in FY 10 and 11 using STP funds.	Approved by Executive Board May 19, 2010.	7/8/2010(FHWA)	Charla Glendening
5/21/2010	<u>39</u>		Miscellaneous project modifications and new projects.	Approved by State Transportation Board on May 21, 2010.	7/8/2010(FHWA)	Lupe Harriger
5/20/2010	<u>38</u>		Several amendments to the NACOG TIP, including the addition of HSIP projects to FY 2010-2014 TIP.	NACOG Regional Council approved April	7/8/2010(FHWA)	James Zumpf
5/17/2010	<u>37</u>	YMPO	Amendment to Table 6 to add 2010 HSIP safety projects.	Safety projects approved by the YMPO Executive Board April 29, 2010.	7/8/2010(FHWA)	Mark Hoffman

8/2/2010	<u>36</u>	ADOT	\$6.5M STP Flex Fund transfer.		8/9/2010(FHWA) 8/9/2010(FTA)	Teresa Kennedy
	35	MAG	>>>VOID<<< SEE AMENDMENT NO. 34	Approved by MAG Regional Council on April 28, 2010.		Lupe Harriger
7/26/2010	<u>34</u>	MAG	Miscellaneous project modifications (Tables A thru E).	Approved by MAG Regional Council on April 28, 2010.	7/28/2010(FHWA) 7/28/2010(FTA)	Lupe Harriger
5/6/2010	<u>33</u>	ADOT	Miscellaneous New projects to be funded with FFY 2010 Close Out.	Approved by the Transportation Board March 19, 2010.	7/6/2010(FHWA)	Lupe Harriger
4/26/2010	<u>32</u>	ADOT	FFY 2010 Enhancement Projects.	Approved by PPAC March 31, 2010 & the Transportation Board April 16, 2010.	7/6/2010(FHWA)	Lupe Harriger
5/11/2010	<u>31</u>	FMPO	Administrative adjustments to planned safety projects, Safe Routes to School, etc.	Approved by FMPO Executive Board on February 24, 2010.	7/6/2010(FHWA)	Lupe Harriger
4/19/2010	<u>30</u>	SEAGO	Includes the SEAGO approved HSIP projects for the City of Douglas, Cochise County, and the City of Wilcox. Approved HSIP projects were inadvertantly left out of TIP amendment #2. Includes the identification of the design and construction phase of the CBI funded Chino Road Extension Project.	SEAGO Executive Board approved these project on February 20, 2010, as part of Amendment #2.	7/6/2010(FHWA)	Mark Hoffman
4/19/2010	<u>29</u>	YMPO	Amendment to Table 8, FY 2010 to include additional bus shelters and the purchase of a two-way radio system utilizing potentail ARRA II funding.	Approved by the Executive Board at its regular meeting on March 25, 2010. Not Approved by FHWA on 8/12/2010, AARA II funds not approved by Congress.	8/12/2010(FHWA)	Mark Hoffman
4/8/2010	<u>28</u>	MAG	Four new ADOT R/W projects and miscellaneous adjustment to 4 ADOT projects & 2 Local projects.	Approved by Regional Council on March 31, 2010.	7/6/2010(FHWA)	Lupe Harriger
4/19/2010	<u>27</u>	YMPO	Table 4 FY 2010 (City of Somerton, Somerton Ave design work utilizing STP funding) & Table 5 (Bridge #9271 breakdown of design & construction).	Approved by Executive Board on March 25, 2010.	5/19/2010(FHWA)	Mark Hoffman
4/20/2010	<u>26</u>	ADOT	Miscellaneous Statewide projects.	Approved by the State Transportation Board on April 16, 2010.	5/19/2010(FHWA)	Lupe Harriger
4/7/2010	<u>25</u>	CAAG	Added HSIP projects for Coolidge, Payson and Apache Junction.		5/19/2010(FHWA)	Charla Glendening
4/7/2010	24	СҮМРО	SEE AMENDMENT NO. 40	Approved by CYMPO Executive Board March 17, 2010. Not Approved by FHWA on 8/10/2010, ARRA II funding not approved by congress.	8/10/2010(FHWA)	Charla Glendening
4/5/2010	<u>23</u>	ADOT	New project: I-40/US 93 West Kingman TI.	DCR & Environmental Study.	5/11/2010(FHWA)	Lupe Harriger
3/30/2010	22	PAG	PAG TIP Amendment #8, Item A and B.	Received administrative approval March 29, 2010.	5/11/2010(FHWA)	Lupe Harriger
3/30/2010	<u>21</u>	IRR Program	Updated Indian Reservation Roads Program FY 2009 - 2013.		5/11/2010(FHWA)	Lupe Harriger

3/29/2010	<u>20</u>	PAG	PAG TIP Amendment #7, Item C.	Approved by PAG Regional Council on March 25, 2010.	5/14/2010(FTA)	Lupe Harriger
3/29/2010	<u>19</u>	PAG	PAG TIP Amendment #7, Items A, B and D.	Approved by PAG Regional Council on March 25, 2010.	5/3/2010(FHWA)	Lupe Harriger
3/29/2010	<u>18</u>	SEAGO	Potential ARRA II Projects.	Approved by SEAGO Executive Board on February 20, 2010.	8/12/2010(FHWA)	Lupe Harriger
				Not Approved by FHWA on 8/12/2010, AARA II funds were not approved by Congress.		
3/29/2010	<u>17</u>	SEAGO	TIP Amendment #2 - HSIP projects & City of Douglas Chino Road Extension Project.	Approved by SEAGO Executive Board on February 20, 2010.	4/14/2010(FHWA)	Lupe Harriger
3/19/2010	<u>16</u>	ADOT	New projects and project modifications.	Approved by the State Transportation Board March 19, 2010.	4/14/2010(FHWA)	Lupe Harriger
3/11/2010	<u>15</u>	MAG	Minor changes made to various local projects and 1 ADOT Hwy project.	Administrative modification approved by MAG Executive Director.	4/13/2010(FHWA)	Lupe Harriger
3/9/2010	<u>14</u>	NACOG	TIP Amendment.	Approved by NACOG Reigonal Council February 28, 2010.	4/12/2010(FHWA)	James Zumpf
3/2/2010	<u>13</u>	MAG	Highway & Transit projects programmed with ARRA.	Approved by MAG Regional Council on February 24, 2010.	4/12/2010(FHWA) 4/12/2010(FTA)	Lupe Harriger
3/2/2010	<u>12</u>	ADOT	Miscellaneous-unobligated and carried over from FY 2009-2012 STIP Amendment #57.		3/15/2010(FHWA)	Lupe Harriger
2/26/2010	<u>11</u>	ADOT	Miscellaneous New Projects and one budget increase.	Approved by the Transportation Board February 19, 2010.	3/10/2010(FHWA)	Lupe Harriger
2/9/2010	10	СҮМРО	FY09-2013 MTIP Amendment from September 11, 2009.	Not Approved by FHWA on 2/24/2010; the MPO is not an eligible FTA grantee to receive stimulus funds for the purpose and intent as identified.	2/24/2010(FHWA)	Mark Hoffman
2/4/2010	<u>9</u>	CAAG	Two project modifications, includes 1 ARRA project for Payson, Roundabout or SR 87 & Airport Road.	Approved by Regional Council January 27, 2010.	3/10/2010(FHWA)	Lupe Harriger
2/3/2010	<u>8</u>	YMPO	TIP revisions include ARRA II Local Projects, STP Flex Transfer, ARRA II Bus Replacement and TEA Projects.	Approved by Executive Board January 28, 2010.	4/12/2010(FHWA) 4/12/2010(FTA)	Lupe Harriger
2/3/2010	7	PAG	Amend the PAG FY 2010-2014 TIP to include TIP Amendments #5 and #6.	Approved by Regional Council January 28, 2010.	2/11/2010(FHWA)	Lupe Harriger
2/3/2010	<u>6</u>	MAG	Amend the MAG 2008-2012 TIP to include project modifications.	Approved by Regional Council January 27, 2010.	2/11/2010(FHWA)	Lupe Harriger
1/28/2010	<u>5</u>	ADOT	New projects and funding changes.		2/4/2010(FHWA)	Lupe Harriger
1/26/2010	4	MAG	Administrative Modifications.	Approved by Regional Council December 9, 2009.	2/4/2010(FHWA)	Lupe Harriger
1/11/2010	<u>3</u>	PAG	Miscellaneous Project Modifications.	Approved by Regional Council December 10, 2009 (TIP amendment #3) & administrative approval December 18, 2009 (TIP amend. #4).	2/4/2010(FHWA)	Lupe Harriger
1/7/2010	2	SEAGO	Include the list of 2010-2014 TIP projects into the FY 2009-2012 STIP.	Approved by SEAGOs Executive Board October 27, 2010.	2/4/2010(FHWA)	Lupe Harriger
1/4/2010	<u>1</u>	CYMPO	CYMPO TIP Amendment #1. (*Included in the final STIP which was approved by	Approved by CYMPO Board and T-TAC on December 3, 2009.	1/27/2010(FHWA)*	Bret Anderson

FHWA January 27, 2010)		
------------------------	--	--



AAC

СҮМРО

A CONTRACT OF

SEAGO

WACOG

Yuma San Luis Coopain Weaton Somerton Yuma County ADOT

100

Arizona State Transportation Improvement Fiscal Years 2010-2013

Approved by FHWA and FTA January 27, 2010

ARIZONA DEPARTMENT OF TRANSPORTATION STATE TRANSPORTATION IMPROVEMENT PROGRAM TABLE OF CONTENTS

STIP Web Links	4
Abbreviations	5
FHWA and FTA Approval Letter	6
	7
THE STIP PROGRAMMING PROCESS	8
ADOT PRIORITY PROGRAMMING PROCESS FOR AIRPORTS, HIGHWAYS AND TRANSIT	9
Highway Needs Identified	
Highway Projects Prioritized	
State Public Transit Process	
Public Hearings	
THE REGIONAL TRANSPORTATION PROGRAMMING PROCESS-COUNCILS OF GOVERNMENT (COG) & METROPOLITAN PLANNING	
ORGANIZATION (MPO)	12
The Regional Transportation System Plan	
Regional Transportation Priority Recommendations	14
Opportunities for Public Comment	14
FINANCIAL SUMMARY, APPORTIONMENTS, ALLOCATIONS & ADVANCED CONSTRUCTION	15
ADVANCED CONSTRUCTION PROJECTS TO BE CONVERTED	
ADOT HIGHWAY PROJECTS	
Studies Underway	37
Pavement Preservation Projects, Scoping Estimates Underway	
<u>Scoped Pavement Preservation Projects in the Programming Pool</u> Maintenance Expenditures	41
Maintenance Expenditures	42
PUBLIC HEARINGS/MEETINGS	44
COUNCILS OF GOVERNMENT AND	
METROPOLITAN PLANNING ORGANIZATIONS	46
COG AND MPO CONTACTS	
MAP	
CENTRAL ARIZONA ASSOCIATION OF GOVERNMENTS (CAAG)	49
CENTRAL YAVAPAI METROPOLITAN PLANNING ORGANIZATION (CYMPO)	54
FLAGSTAFF METROPOLITAN PLANNING ORGANIZATION (FMPO)	61
MARICOPA ASSOCIATION OF GOVERNMENTS (MAG)	65
NORTHERN ARIZONA COUNCIL OF GOVERNMENTS (NACOG)	67
PIMA ASSOCIATION OF GOVERMENTS (PAG)	71
SOUTHEASTERN ARIZONA GOVERNMENTS ORGANIZATION (SEAGO)	73
WESTERN ARIZONA COUNCIL OF GOVERMENTS (WACOG)	77
YUMA METROPOLITAN PLANNING ORGANIZATION (YMPO)	79
PROPOSED ADDITIONS	80
SURFACE TRANSPORTATION PROGRAM (STP) PROJECTS	
BRIDGE CONSTRUCTION/REPLACEMENT PROJECTS	
US BUREAU OF INDIAN AFFAIRS (BIA), PROJECTS ON THE COCOPAH AND QUECHAN RESERVATIONS	

ARIZONA DEPARTMENT OF TRANSPORTATION STATE TRANSPORTATION IMPROVEMENT PROGRAM TABLE OF CONTENTS

TRANSPORTATION ENHANCEMENT FUNDS, APPROVED PROJECTS	
TRANSPORTATION COMMUNITY & SYSTEM PRESERVATION PILOT PROGRAM (TCSP)	
COORDINATED BORDER INFRASTRUCTURE PROGRAM	
NON-FEDERAL AID PROJECTS (PROPOSED)	
POSSIBLE JOINT NON-FEDERAL AID PROJECTS	
SMALL COMMUNITY ASSISTANCE FUNDS	
CITY OF SAN LUIS, PROPOSED NON-FEDERAL AID PROJECTS	100
TOWN OF WELLTON, PROPOSED NON-FEDERAL AID PROJECTS	101
FOREST SERVICE AND NATIONAL PARK SERVICE	102
PUBLIC TRANSIT	111
State Public Transit Process	112
MAG TRANSIT PROJECTS	119
PAG TRANSIT PROJECTS	120
CYMPO TRANSIT PROJECTS	121
FMPO TRANSIT PROJECTS	122
YMPO TRANSIT PROJECTS	124
ADOT TRANSIT PROJECTS	125
INDIAN RESERVATION ROADS TRANSPORTATION IMPROVEMENTS PROGRAM Federal Lands Highway Program, (Navajo & Western Regions)	128

STIP Web Links

MPD Planning Home Page: <u>http://www.azdot.gov/MPD/Priority_Programming/index.asp</u>

Current STIP:

State Transportation Improvement Program (STIP); this link is updated with the current STIP once approved by FHA and FTA.

http://www.azdot.gov/MPD/Priority_Programming/PDF/stip.pdf

STIP Amendments:

View STIP Amendments (includes documentation); this page is updated as amendments are processed by ADOT.

http://www.azdot.gov/MPD/Priority_Programming/pdf/stip/amendments/amendments.htm

DRAFT STIP:

The DRAFT is temporarily available during FHA and FTA's review/approval process (between September and October).

http://www.azdot.gov/MPD/Priority_Programming/pdf/stip/draft_stip.pdf

Abbreviations

COG/MPO

- CAAG CENTRAL ARIZONA ASSOCIATION OF GOVERNMENTS
- CYMPO CENTRAL YAVAPAI METROPOLITAN PLANNING ORGANIZATION
- FMPO FLAGSTAFF ME TROPOLITAN PLANNING ORGANIZATION MAG MARICOPA ASSOCIATION OF
- GOVERNMENTS NACOG NORTHERN ARIZONA COUNCIL OF
- GOVERNMENTS
- PAG PIMA ASSOCIATION OF GOVERNMENTS
- SEAGO SOUTHE ASTERN ARIZONA GOVERNMENTS ORGANIZATION WACOG WESTERN ARIZONA COUNCIL OF
- GOVERNMENTS
- YMPO YUMA METROPOLITAN PLANNING ORGANIZATION

COUNTY

Apache
Abaalo
Cochise
Coconino
Greenlee
Graham
Gila
La Paz
Maricopa
Mohave
Navajo
Pima
Pinal
Santa Cruz
Statewide
Yunna
Yavapai
<u>ст</u>
Phoenix (Const)

- F Flagstaff
- G Globe
- H Holbrook
- K Kingman
- M Phoenix (Maint)
- N Statewide
- P Prescott
- S Safford
- T Tucson
- Y Yuma

FUNDING SOURCE

- AC Advanced Construction
 - BIP Border Infrastructure Program
 - BR Bridge Replacement
- BTEP Border Tech Exchange Program
- CBI Coordinated Border Infr & Saf
- CM Congestion Mitigation
- DBE Training & DisAdv. Busi. Empl.
- DP Demonstration Project
- ER Emergency FLH Forest Land Highway
- GAN Grant Anticipation Notes
- GVT Government
- HES Safety
- HPP TEA 21 High Priority Project
- IM Interstate Maintenance
- ITS Intelligent Transportation Sys
- MAG 12.6% State HURF
- MAG 2.6% State HURF
- MAG/CM Congestion Mitigation
- MAG/STP Surface Transportation Program
 - MCS Motor Carrier Safety Asst Fund
 - NH National Highway System
 - NHS National Highway System NRT National Recreational Trails
- PAG 12.6% State HURF
- PAG 2.6% State HURF
- PAG/STP Surface Transportation Program
 - PLH Public Land Highway
 - PRVT Private
 - Q Advanced R-O-W Acquistion
 - RARF Regional Area Road Fund RR Rail-Highway Crossings
 - SB Scenic Byway
 - SFC Surface Trans Research, Env
 - SPR State Planning & Research
 - SRS Safe Routes to School
 - STATE State
- STATE/FA State or Federal Aid
 - STP Surface Transportation Program
 - TBD To Be Determined
 - TCSP Trans & Community System Pres
 - TEA Transportation Enhancements

<u>GENERAL</u>

- AC Asphaltic Concrete
- ACFC Asphaltic Concrete Finishing Course
- AR/RE Asphaltic Rubber AR/RE Asphaltic Rubber/or Recycle AVE Avenue BIA Bureau of Indian Affairs BLVD Boulevard BMP Beginning Milepost CMAQ Congestion Mitigation Air Quality Funds CO County CONV Converted CURR COST Current Programmed Construction Cos D District DR Drive E East EB Eastbound EMP Ending Milepost FANo Federal Aid Number FC Finishing Course FHA Federal Highway Authority FMS Freeway Management System FND SRC Funding Source FR Frontage Road FTA Federal Transit Authority FY Fiscal Year HURF Highway User Revenue Funds I Interstate IGA Intragovernmental Agreement INCL Includes ITEM Item Number JPA Joint Project Agreement MP Milepost N North NB Northbound OP Overpass PCCP Portland Cement Concrete Paving PE Preliminary Engineering PH Phase POE Port of Entry PROG YR Programmed Construction Fiscal Year RAV Right of Way RD Road

ADOT Arizona Department of Transporation

- REHAB Rehabilitation
- RPT Report
- RR Remove and Replace
- RT Route
- S South
- SB Southbound
- SR State Route

- ST Street
- STIP State Transportation Improvement
- Program
- SYS System
- TI Traffic Interchange
- TIP Transportation Improvement Program
- TL Travel Lane
- TOW Type of Work
- TRACS Accounting System assigned number
 - UP Underpass
 - US US Route
 - W West
 - WB Westbound

<u>REPORT TYPE</u>

- CLR Corridor Location Report
- DCR Design Concept Report
- FR Feasibility Report
- LDCR Location Design Concept Report
 - PA Project Assessment
 - SL Scoping Letter

<u>TRANSIT</u>

- ADA Americans with Disabilities Act JARC Job Access and Reverse Commute
- UWR United We Ride
- JARC . UVVR I

FHWA and FTA Approval Letter



ARIZONA DIVISION

January 27, 2010

4000 North Central Avenue, Suite 1500 Phoenix, Arizona 85012-3500 (602) 379-3646

> In Reply Refer To: HPM-AZ

(727) Arizona FY 2010-2013 Statewide Transportation Improvement Program (STIP) Approval

Mr. John S. Halikowski, Director Arizona Department of Transportation, (100A) Phoenix, Arizona 85007

Dear Mr. Halikowski:

We have completed our review of the Arizona Department of Transportation's 2010-2013 Statewide Transportation Improvement Program (STIP).

The FHWA and FTA find that the 2010-2013 STIP is based on transportation planning processes that substantially meet the requirements of 23 U.S.C. Section 134 and 135 and 49 U.S.C. Sections 5303-5305. This finding is based on: the self-certifications of the statewide and MPO planning process by the State of Arizona and respective metropolitan planning organizations; a review of the self-certification supporting documentation; the federal certification of planning processes in designated transportation management areas in Arizona; and, other federal involvement in the State and metropolitan transportation planning processes. Our finding includes the entire State of Arizona. We do have some concerns regarding fiscal constraint and the following conditions are made a part of this approval.

- ADOT will need to allocate the difference between OA and FTA apportionment to each MPO and each MPO will need to incorporate the allocation(s) into its current financial plan to demonstrate fiscal constraint. Should additional changes be made to the State's fund estimates, ADOT may need to submit additional documentation regarding the demonstration of fiscal constraint.
- Additionally those Metropolitan Transportation Organizations (MPO's) that programs local revenue –sales tax, developer fees, etc- the MPO will need to update those revenue estimates to reflect current economic conditions.
- In order to allow sufficient time for the state and MPO's to update their financial plans, to
 reflect all of these changes (State and Local) any STIP amendment released for public
 review after March 31, 2010, should reflect any changes to either State or local revenues
 in order for FHWA/FTA to approve such amendments.



As usual, individual project approvals will require a separate action by the FHWA or FTA and the projects will need to satisfy all program requirements at that time of authorization.

Sincerely yours,

eslie T. Rogers FTA Regional Administrator

ert F. Hollis

2

FHWA Division Administrator

Enclosure

INTRODUCTION

Under the Safe, Accountable, Flexible, Efficient, Transportation Equity Act: A Legacy for Users (SAFETEA-LU), which was approved by Congress in August 2005, each state is required to develop a STIP every four years (previously two years under TEA-21).

All highway and transit projects in the state, funded under Title 23 and the Federal Transit Act, must be included in a federally approved STIP. Projects in the STIP must be consistent with the Statewide long-range transportation plan and metropolitan transportation improvement programs (TIPs). The program must reflect expected funding and priorities for programming, including transportation enhancements. Additionally, in air quality non-attainment areas, only those regionally significant projects, which have been determined to conform under the requirements of the Transportation Conformity Rule of 1995, may be included in the STIP.

There must be an opportunity for public comment on the proposed improvement program from all interested parties and with reasonable opportunity to comment.

The projects listed in this STIP must meet all the criteria, which are required under SAFETEA-LU. Depending on future conditions, certain projects may be revised as they reach the final design stage or added, as transportation needs change. If any revisions occur, action will be taken to amend the STIP as needed. The projects listed are for fiscal years 2010 thru 2013. The MPO TIPs for this cycle were developed under Federal guidelines.

CERTIFICATIONS

These certifications of the transportation planning process provide that the process is being carried out in accordance with the requirements of SAFETEA-LU:

23 USC 135 and Section 8 of the Federal Transit Act;

Section 1101 (b) of the TEA-21 related to Disadvantaged Business Enterprises in FHWA and FTA-funded projects;

Provisions of the American with Disabilities Act OF 1990;

Provisions of 49 CFR Part 20 regarding restrictions on influencing certain Federal activities; and

Sections 174 and 176 (c) and (d) of the Clean Air Act.

THE STIP PROGRAMMING PROCESS

The Arizona Department of Transportation (ADOT) compiled the four-year project list in cooperation with all federal agencies, rural Council of Governments (COGs), and Metropolitan Planning Organizations (MPOs) as required under SAFETEA-LU. All projects are also within the short-range guidelines of the State Transportation Plan published December 1994. The following is an overview of the process used by ADOT, MPOs, and Rural COGs in defining the projects, which are listed in the STIP. Federal land projects are selected in accordance with 23 CFR Part 660.

ADOT PRIORITY PROGRAMMING PROCESS FOR AIRPORTS, HIGHWAYS AND TRANSIT

The statutory power to prioritize individual airport and highway projects is placed on the State Transportation Board, a sevenmember panel appointed by the Governor. The members of the board serve a six-year term and represent all geographic regions of the state. This seven-citizen board not only presides over the establishment of priorities but also awards all highway construction contracts.

A committee appointed by the ADOT Director assists the Transportation Board in setting priorities. The Priority Planning Advisory Committee is guided by a number of policies, which are established by the Transportation Board. The current policies address the following topics:

- Commitment to State Highway System Commitment to take full advantage of Federal-Aid Commitment to Value Engineering Program Categories General Criteria for Highway Projects Joint Sponsorship Criteria Interstate Funding Controlled Access Systems
- Transportation Systems Management Non-Interstate System Rest Areas Non-Interstate System Landscaping Interstate System Rest Areas Passing Lanes Ports-Of-Entry Transit

Board policies are reviewed periodically and updated as needed to meet ever-changing transportation needs.

Highway Needs Identified

The highway construction program is a product of input from citizens, local governments, state legislators, councils of governments, planning organizations, chambers of commerce, the business community, and ADOT professional planners and engineers.

The ADOT planners and engineers rely on a number of technical measures to identify highway needs. These measures include the ADOT pavement management system, traffic counts and projections, truck studies, accident studies, route corridor studies, and the State Highway Plan.

Highway Projects Prioritized

There are many different ways to prioritize a project. Among these are the significance of the route, average daily travel, number of accidents, safety factors, route continuity, cost effectiveness measured by the project cost per motorist served, and the recommendations of our experts in the field: the District Engineers.

Criteria are considered in the ranking of candidate projects for each program category. The highest ranked projects are then considered for inclusion in the construction program to the extent that funding is available.

State Public Transit Process

The Arizona Department of Transportation supports mobility choices throughout the state with a broad array of rural and urban capital and operating assistance, including program support for Job Access Reverse Commute or JARC (49 USC §5316) and New Freedom (49 USC §5317)—newly revised or added under SAFETEA-LU as well as other special needs transportation (49

USC§5310). For many communities, ADOT-funded programs literally represent the only public transportation service available, and the assistance provided by these grant programs is critical to these services' day-to-day and long term operation.

Project selection for ADOT's rural public (49 USC §5311) and special needs (49 USC §5310, 5316 and 5317) programs begin with annual statewide application cycles, with the majority of solicitation and selection activity taking place from January through April. Based on a published combined guidelines and application document, for each program, selection committees are established, at ADOT's request, by COGs and MPOs at the regional (49 USC §5310, 5316, 5317) level and by ADOT at the state (49 USC §5311) level to assist the Department in its prioritization of projects.

Public Hearings

After release by the Transportation Board, a tentative five-year Program is distributed throughout the state to local elected officials, transportation agencies, and other interested parties.

In order to develop cooperation and consultation with the general public, a series of hearings are held throughout the state in the spring at which all viewpoints can be heard regarding the five-year Program, including highway, aeronautics, and transit components as identified in the STIP.

THE REGIONAL TRANSPORTATION PROGRAMMING PROCESS-COUNCILS OF GOVERNMENT (COG) & METROPOLITAN PLANNING ORGANIZATION (MPO)

By Governor's executive order, Arizona is divided into several planning and development districts for the purpose of performing and coordinating comprehensive planning on an area wide or regional basis. Councils of Governments are established by the agreement of local governments within each of these planning areas for the purposes of carrying out the intent of the Executive Order (See COG Listing and Area Map).

The Arizona Department of Transportation recognizes and assists the Councils of Governments as area wide transportation planning agencies through the provision of technical and financial support. Advisory assistance is provided to the non-metropolitan Councils of Governments through ADOT's local assistance program. Transportation planning funds are made available by ADOT to all the rural COGs.

MAG, PAG, FMPO, CYMPO and YMPO are designated by the Governor as the Metropolitan Planning Organizations (MPOs) for the Phoenix, Tucson, Flagstaff, Prescott and Yuma metropolitan areas respectively. As such, these agencies are responsible for developing comprehensive long-range transportation plans including both long-range and system management elements, the fiveyear Transit Plan, and the Transportation Improvement Programs (TIPs). Specific transportation planning responsibilities of the Councils of Governments are outlined in their annual work programs, which are approved at the local, state and federal levels. Typical planning activities include: the development of goals and objectives; issue review; data collection and analysis; forecasting needs and deficiencies; developing and selecting alternative plans; and performing special transportation studies. Public input and impact analysis are very important aspects of regional plan development. Priority programming for certain federally funded programs is also an important COG planning responsibility.

The Regional Transportation System Plan

SAFETEA-LU requires that all urban areas with a population over 50,000 must have a transportation plan based on a coordinated, comprehensive, continuing planning process. This requirement remains in effect and is now the responsibility of the designated MPO. The plan must be reaffirmed each year by the Regional Council and should be subjected to major review and re-analysis every few years.

The Transportation System Plan is the first step in the programming process. This plan must take into account population and growth projections, land use patterns and densities, income, the economy, and travel habit characteristics. The Transportation Plan must be consistent with the Regional Development Plan, the State Implementation Plan for Air Quality, and the Waste and Water Quality Plan.

In the development of the plan, consideration should be given to all modes of travel, environmental evaluations, energy conservation, financial resources, and the needs and desires of the general public and the local agencies. Extensive public involvement through public forums, discussion, presentations, hearings and other appropriate media are encouraged and actively pursued.

The Regional Transportation System Plan should also identify general areas where new major facilities should be constructed, where additions should be made to the street system, the nature, size, and coverage area of the transit system, and the amount of usage anticipated on each mode of travel. Cost estimates, implementation responsibilities, and phased development schedules may also be part of the plan.

Regional Transportation Priority Recommendations

The Councils of Governments, working in concert with the local governments within their respective planning regions, establish priorities for federal-aid transportation projects within their region. The COGs are also encouraged to make priority recommendations for the construction and improvements of facilities on the State Highway System.

The COGs participate in the deliberations of the Priority Planning Advisory Committee and the State Transportation Board in the annual development and adoption of the ADOT five-year Construction Program.

Opportunities for Public Comment

The Councils of Governments' decision-making process affords numerous opportunities for public comment on the programming process and project selection. As a result of the Regional Transportation Plan, Corridor profiles have been developed which will eventually lead to programmable projects. Meetings are held for each Corridor Profile enabling the public to present their views. Copies of the draft STIP were sent to the Arizona Department of Transportation engineering districts and were available for review and comment from the public. A newspaper advertisement regarding the STIP was published statewide.

FINANCIAL SUMMARY, APPORTIONMENTS, ALLOCATIONS & ADVANCED CONSTRUCTION

ADVANCED CONSTRUCTION PROJECTS TO BE CONVERTED

ITEM	RTE	СО	MP	TRACS	FND SRC	FA NO	LOCATION	TYPE OF WORK	D	PRGM YR	CURR COST	CONV 09	CONV 10	CONV 11	CONV 12
11407	17	MA	208.9	H369501C	IM	017-A	PEORIA AVE TO GREENWAY RD	Drainage improvements	E	2009	\$17,000		\$7,000		
13408	10	PM	288.4	С	IM	010-E	CIENEGA CREEK - MARSH STATION, PHASE III	Remove existing rail & bridge, reconstruct mainline	S	2009	\$11,900	\$5,000	\$6,900		
10900	10	PM	288.6	H239101C	IM	010-5 (068)N	PANTANO RR UP/CIENEGA CREEK SECTION	Construct Structure	S	2009	\$10,000	\$5,000	\$5,000		
23701	40	AP	340	H552601C	NH	040-E (001)	SANDERS PORT OF ENTRY	Reconstruct POE	Н	2009	\$11,850	\$6,000	\$5,850		
12303	191	AP	367	H436001C	STP	191-D (002)	NAHATA' DZIIL RD - SANDERS TI	Reconstruct 3 bridges and roadway	Н	2009	\$15,254	\$8,000	\$7,254		
43409	10	MA	124		NH	010-B	SARIVAL RD TO DYSART RD	Construct HOV/GPL (City Advancement)	E	2009	\$35,000	\$5,000	\$15,000		
12406	10	MA	152.1	С	NH	010-C	40TH ST - BASELINE RD	Construct CD Roads	E	2009	\$50,000	\$5,000	\$20,000		
11509	10	PM	252.8	С	NH	010-D	RUTHRAUFF RD - PRINCE RD	Construct mainline widening to 8 lanes	Т	2009	\$21,000	\$6,000	\$10,000	\$5,000	
10106	10	СН	302.8	H650401C	NH	010-F	SR 90 - OCOTILLO TI	Reconstruct SR 90 TI and add passing lane	S	2009	\$21,000	\$7,000	\$7,000	\$7,000	
11309	19	PM	58.7	С	NH	019-A	VALENCIA RD TO AJO WAY (JCT SR 86), PHASE II	Construct mainline reconstruction	Т	2009	\$8,000		\$8,000	\$8,000	
11008	60	PN	230	H581801C	STP	060-D	OÁK FLAT - DEVIL'S CANYON	Construct passing/climbing lane	G	2009	\$6,250		\$6,250	\$6,250	
13607	85	MA	120.54	H595509C	STP	085-B	MP 120.54 - MP 122.99	Construct roadway	Y	2009	\$9,100	\$5,000	\$4,100		
10209	85	MA	149.4	С	STP	085-A	MP 149.40 - MP 152.01	Reconstruct & widen	E	2009	\$16,200	\$4,000	\$8,200		
11408	86	PM	141.1	С	STP	086-A	MP 141.1 TO RESERVATION BOUNDARY	Construct roadway widening	Т	2009	\$1,800	\$1,800			
13109	93	MO	1	С	NH	093-A	HOOVER DAM TO MP 17	Construct roadway widening	К	2009	\$40,000	\$5,000	\$10,000	\$10,000	
12407	10	MA	161.2	С	NH	010-C	SR 202L (SANTAN) TO RIGGS RD	Construct HOV and general purpose lane	E	2010	\$65,000			\$10,000	\$35,000
40008	10	MA	133	С	MAG/STP	010-B	SR 101L (AGUA FRIA) TO I-17	Construct general purpose lanes	E	2010	\$68,000			\$10,000	\$20,000

ITEM	RTE	СО	MP	TRACS	FND SRC	FA NO	LOCATION	TYPE OF WORK	D	PRGM YR	CURR COST	CONV 09	CONV 10	CONV 11	CONV 12
11307	10	MA	152.1	С	NH	010-C	40TH ST - BASELINE RD	Construct CD Roads	E	2010	\$71,135			\$20,000	\$20,000
12406	10	MA	152.1	С	NH	010-C	40TH ST - BASELINE RD	Construct CD Roads	E	2010	\$50,000			\$10,000	\$20,000
10208	10	PM	248	С	NH	010-D	INA RD TI	Reconstruct TI & Mainline	Т	2010	\$17,764		\$8,000	\$8,000	\$1,764
13310	10	PM	252.8	С	NH	010-D	RUTHRAUFF RD - PRINCE RD	Reconstruct roadway	Т	2010	\$14,000		\$7,000	\$7,000	
11505	77	PM	77.5	H545901C	STP	077-A	CALLE CONCORDIA- TANGERINE RD	Widen to 6 lanes	Т	2010	\$7,000		\$3,500	\$3,500	
11609	86	PM	137.1	С	STP	086-A	SAN PEDRO ROAD SEGMENT	Widen roadway to 40'	Т	2010	\$8,100		\$4,100	\$4,100	
11508	86	PM	159.5	С	STP	086-A	VALENCIA RD - KINNEY RD	Construct roadway widening to 4 lanes	Т	2010	\$14,400		\$7,200	\$7,200	
41210	202	MA		С	MAG/STP	202-A	51ST AVE TO I-10 WEST	Construct roadway	E	2010	\$85,000		\$10,000	\$5,000	
11902	260	GI	269	H469801C	NH	260-B	DOUBTFUL CANYON SECTION	Reconstruct Roadway	Р	2010	\$40,000		\$10,000	\$5,000	
40009	10	MA	152.1	С	NH	010-C	40TH ST - BASELINE RD	Construct CD Road	E	2011	\$61,800			\$5,000	\$15,000
10208	10	PM	248	С	IM	010-D	INA RD TI	Reconstruct TI & Mainline	Т	2011	\$17,400			\$5,000	\$8,000
13310	10	PM	252.8	С	NH	010-D	RUTHRAUFF RD - PRINCE RD	Reconstruct roadway	Т	2011	\$18,000			\$5,000	\$5,000
11207	19	PM	58.7	H510501C	NH	019-A	VALENCIA RD TO AJO WAY (JCT SR 86)	Widen Roadway	Т	2011	\$29,000			\$5,000	\$8,000
10506	40	CN	205	H545701C	IM	040-D	WALNUT CANYON (WB)	Reconstruct Roadway (Reprofile Vertical Curves)	F	2011	\$6,500			\$6,500	
12910	60	PN	222.3	С	STP	060-D	SILVER KING SECTION	Reconstruct roadway	G	2011	\$15,000			\$5,000	\$10,000
10810	89	CN	399	H413401C	STP	A89-B (002)	AIRPORT ROAD TI (JW POWELL BLVD)	Construct intersection improvements	F	2011	\$6,250			\$6,250	
11410	93	МО	104.1	С	NH	093-B	SB RANCH ROAD	Construct parallel roadway	К	2011	\$5,875			\$5,875	
11510	95	YU	32	H459901C	NH	063-1	AVENUE 9E TO ABERDEEN ROAD	Reconstruct Fortuna Wash Bridge and Ave 11E intersection, widen roadway	Y	2011	\$10,000			\$10,000	
11810	191	GH	91.8	H503704C	STP	191-B	DIAL WASH TO TEN RANCH (SEG II)	Construct parallel roadway	S	2011	\$8,750			\$8,750	

ITEM	RTE	СО	MP	TRACS	FND SRC	FA NO	LOCATION	TYPE OF WORK	D	PRGM YR	CURR COST	CONV 09	CONV 10	CONV 11	CONV 12
41211	202	MA		С	NH	202-D	51ST AVE TO I-10 WEST	Construct roadway	E	2011	\$38,000				\$10,000
41811	303	MA		С	NH	303-A	I-10 TO US 60 (GRAND AVE)	Construct roadway	E	2011	\$30,000				\$10,000
10112	10	PN		С	IM		GILA RIVER INDIAN TRIBAL BOUNDARY TO I-8	Widen roadway	Т	2012	\$19,400				
10212	17	YV	232	С	NH	017-A	ROCK SPRINGS TO CORDES JUNCTION	Widen roadway	Ρ	2012	\$9,500				\$9,500
10312	93	МО	101.8	С	NH	093-B	ANTELOPE WASH	Construct 4-lane divided highway.	К	2012	\$20,000				
10412	89	CN	464.5	С	NH	089-D	CAMERON SECTION	Construct 4-lane urban with raised median, SR 64 intersection & new bridge.	F	2012	\$10,000				\$10,000
10512	89	YV	317.54	С	STP	089-B	JCT 89A TO MP 324	Widen the SR 89 corridor between SR 89A and MP 324 to improve capacity, operations and safety	P	2012	\$15,000				\$15,000
11510	95	YU	32	H459901C	NH	063-1	AVENUE 9E TO ABERDEEN ROAD	Reconstruct Fortuna Wash Bridge and Ave 11E intersection, widen roadway	Y	2012	\$10,000				\$10,000
13710	19	PM	60.6	H771501C	IM	019-A	IRVINGTON RD TI	Reconstruct TI	Т	2012	\$20,000				\$20,000
14110	77	PM	82	С	STP	077-A	TANGERINE RD TO PINAL COUNTY LINE	Widening to 6 lanes	Т	2012	\$10,800				\$10,800
40010	10	MA	152.1	С	NH	010-C	40TH ST - BASELINE RD	Construct CD Road	E	2012	\$30,000				\$5,000
40111	10	MA	147	С	NH	010-C	SR 51 TO 40TH ST	Construct CD Road	Е	2012	\$60,000				\$15,000
40312	17	MA	209	С	СМ	017-A	ARIZONA CANAL TO HAPPY VALLEY RD	Construct FMS	E	2012	\$8,000				\$4,000
41612	303	MA		С	NH	303-A	I-10 TO US 60 (GRAND AVE)	Construct roadway	E	2012	\$66,000				\$20,000
							TOTAL SW				\$1,240,028	\$62,800	\$170,354	\$188,425	\$282,064

ITEM	RTE	со	MP	TRACS	FND SRC	FA NO	LOCATION	TYPE OF WORK	D	PRGM YR	CURR COST	CONV 09	CONV 10	CONV 11	CONV 12
GANS	202	MA		H538101C	AC*	202-C(001)	ARIZONA AVE - GILBERT	CONSTRUCT RDWY	E			\$5,632	\$5,628	\$5,635	\$5,631
GANS	202	MA		H541701C	AC*	202-C(006)	I-10/MARICOPA RD TI	CONSTRUCT RDWY	Е			\$1,727	\$1,724	\$1,729	\$1,727
GANS	202	MA		H566601C	AC*	202-C(002)	DOBSON RD - ARIZONA AVE	CONSTRUCT RDWY	Е			\$3,261	\$3,266	\$3,262	\$3,261
GANS	202	MA		H625901C	AC*	202-C(008)	GREENFIELD, RAY & UPRR UP	CONSTRUCT RDWY	Е			\$1,110	\$1,112	\$1,109	\$1,109
GANS	202	MA		H568603C	AC*	202-B(005)	202L / US 60 TI	CONSTRUCT RDWY	Е			\$2,142	\$2,139	\$2,135	\$2,141
GANS	202	MA		H591501C	AC*	202-C(005)	ELLIOT - BASELINE	CONSTRUCT RDWY	Е			\$2,991	\$2,989	\$2,991	\$2,990
GANS	202	MA		H591301C	AC*	202-C(007)	POWER RD - ELLIOT	CONSTRUCT RDWY	Е			\$1,907	\$1,908	\$1,901	\$1,907
GANS	202	MA		H591101C	AC*	202-C(003)	FRYE RD - POWER RD	CONSTRUCT RDWY	Е			\$6,241	\$6,237	\$6,234	\$6,240
GANS	202	MA		H591201C	AC*	202-C(009)	GILBERT RD - FRYE	CONSTRUCT RDWY	Е			\$5,126	\$5,123	\$5,123	\$5,125
HELP	202	MA		H578101C	AC*	202-B(006)	HIGLEY - POWER RD	CONSTRUCT RDWY	Е			\$1,000	\$1,000		
HELP	202	MA		H568604C	AC*	202-C(008)	202L / US 60 TI PHS II	CONSTRUCT RDWY	Е			\$1,000	\$1,000		
83902	202	MA	23.3	H578201C	STP	202-B	POWER RD - UNIVERSITY DR	Construct Roadway	E			\$990	\$990		
							TOTAL MAG/HELP/GANS/AC		_			\$33,127	\$33,116	\$30,119	\$30,131
GANS	10	MA		H709601C	AC*	010-B(201)	I-10, SARIVAL AVE TO SR 101L IN GOODYEAR & AVONDALE	4R-WIDEN FRWY & BRIDGES BY ADDING GENERAL PURPOSE & HOV LANES	E			\$4,243	\$4,580	\$4,080	\$42,820
GANS	60	MA		H553201C	AC*	060-B(006)	CMLBK/43RD & BETHANY/51ST	CONSTRUCT STRUCTURES	Е			\$2,890	\$2,890	\$2,894	\$2,893
GANS	60	MA		H560001C	AC*	060-B(008)	GRAND AVE, 55TH/MARYLAND	CONSTRUCT STRUCTURES	Е			\$1,070	\$1,074	\$1,077	\$1,076
GANS	93	MO		H395504C	AC*	039-1(042)	HOOVER DAM BRIDGE REPL	CONSTRUCT BRIDGE	К			\$7,728	\$7,728	\$7,730	\$5,851
							TOTAL SW GANS					\$15,931	\$16,272	\$15,781	\$52,640
							GRAND TOTALS					\$111,858	\$219,742	\$234,325	\$364,835

ADOT HIGHWAY PROJECTS



CFY	RT	-	BMP	СО	ltem No	TRACS	LOCATION	Type Of Work	FUNDS	COST (\$000)	FED (\$000)	MATCH (\$000)
2010	8	В	6	YU	16910	H673501C	BUSINESS 8 AND AVE 2 1/2 E	Drainage Improvements	STP	\$400	\$377	\$22
2010	8		121	MA	24209	H701601C	MP 121- BIG HORN	RR 2" PL/5" TL & 1/2" ARFC	IM	\$17,000	\$16,031	\$952
2010	8		134.6	MA	18510	H791701C	BIG HORN TO FREEMAN RD	Micro seal and crack seal	IM	\$1,800	\$1,697	\$101
2010	8		158.5	PN	21910	H779201C	MP 158.5 TO BIANCO RD	R&R, (5" TL, 3" PL), & AR ACFC	IM	\$13,000	\$12,259	\$728
2010	10		70.8	MA	18610	H792101C	COUNTY LINE TO HARQUAHALA VALLEY	Micro Seal & Crack Seal	IM	\$2,250	\$2,122	\$126
2010	10		129	MA	25109	H775101C	MP 129 TO MP 146	Sign replacement and rehabilitation	IM	\$750	\$707	\$42
2010	10		133.7	MA	20610	H725301C	MP 133.6 TO MP 133.9	Erosion and Drainage Repair	STP	\$260	\$245	\$15
2010	10		173.1	PN	17110	H765201C	GILA RIVER BRIDGE #1085 & #1086	Bridge Deck Repair	IM	\$1,500	\$1,415	\$84
2010	10		186.7	PN	17510	H758501D	VAL VISTA TO JCT I-8	Design	IM	\$2,744	\$2,588	\$154
2010	10		199.7	PN	21810	H710401C	I-8 TO SR 87	Roadway Widening	ARRA	\$62,000		
2010	10		208.8	PN	17610	H769602D	SR 87 TO TOWN OF PICACHO	Design	IM	\$1,581	\$1,491	\$89
2010	10		239	PM	21310	H746701U	TANGERINE TI	Utility & Railroad Agreements	PAG 2.6%	\$1,500		
2010	10		240	PM	13510	H796001L	TANGERINE RD TO INA RD	Design Concept Report/Environmental Assessment	NH	\$2,206	\$2,080	\$124
2010	10		247.5	PM	18209	H758301L	INA RD TO RUTHRAUFF RD	DCR and EA	PAG 2.6%	\$1,000		
2010	10		247.5	PM	18209	H758301L	INA RD TO RUTHRAUFF RD	Design Concept Report/Environmental Assessment	NH	\$3,000	\$2,829	\$168
2010	10		248	PM	16108		INA RD TI	Design TI & Mainline	NH	\$2,000	\$1,886	\$112
2010	10		252.8	PM	11509	H624101C	RUTHRAUFF RD - PRINCE RD	Reconstruct TI & Mainline	NH	\$11,375	\$10,727	\$637
2010	10		253	PM	19210	H624103D	RUTHRAUFF RD - PRINCE RD	Design (Mainline Widening to 8 Lanes)	NH	\$2,946	\$2,778	\$165
2010	10		253	PM	19410	H624101U	RUTHRAUFF RD - PRINCE RD	Utility Relocation	NH	\$3,000	\$2,829	\$168
2010	10		253	PM	19310	H624102R	RUTHRAUFF RD - PRINCE RD	R/W	NH	\$3,679	\$3,469	\$206
2010	10		260	PM	19810	H796601C	ITOC SIGNAL EXPANSION	Adding additional signal control	PAG 2.6%	\$240		
2010	10		260	PM	19710	H796501X	ITOC	Regional Traffic Operations Center	PAG 2.6%	\$1,020		
2010	10		260.4	PM	17010	H782501L	JCT I-19 TO EMPIRITA TI (COUNTY LINE)	DCR and Environmental Assessment	IM	\$1,000	\$943	\$56
2010	10		260.4	PM	17010	H782501L	JCT I-19 TO EMPIRITA TI (COUNTY LINE)	DCR and Environmental Assessment	PAG 2.6%	\$2,000		
2010	10		288.4	PM	13408	H747301C	CIENEGA CREEK - MARSH STATION, PHASE III	Remove existing rail & bridge, reconstruct mainline	IM	\$9,400	\$8,864	\$526
2010	10		288.4	PM	14607	С	CIENEGA CREEK - MARSH STATION, PHASE II	New railroad tracks	IM	\$3,400	\$3,206	\$190
2010	10		301.1	СН	10106	H650401C	SR 90 TI	Reconstruct SR 90 TI and add passing lane	STP	\$1,232	\$1,162	\$69
2010	10		301.1	СН	10106	H650401C	SR 90 TI	Reconstruct SR 90 TI and add passing lane	NH	\$41,492	\$39,127	\$2,324
2010	10		301.1	СН	10106	H650401C	SR 90 TI	Reconstruct SR 90 TI and add passing lane	HES	\$3,000		
2010	10		301.1	СН	10106	H650401C	SR 90 TI	Reconstruct SR 90 TI and add passing lane	STP	\$1,476	\$1,392	\$83
2010	10		301.1	СН	17910	H650401U	SR 90 TI	Utility Relocation	NH	\$800	\$754	\$45
2010	17		194	MA	24909	H775201C	MP 194 TO MP 201	Sign replacement	IM	\$650	\$613	\$36
2010	17		340.1	CN	17810	H768201C	NORTH OF I-40	R&R 1" ACFC (Terminal Blend)	IM	\$220	\$207	\$12
2010	19		0	PM	19709	H750101C	MEXICO INTERNATIONAL LINE TO	Sign rehabilitation	ARRA	\$1,500		
2010	19		34	PM	12009	H719101C	CANOA TI - CONTINENTAL TI	Construct roadway (NB frontage road)	PAG 2.6%	\$6,300		

CFY	RT	-	BMP	со	ltem No	TRACS	LOCATION	Type Of Work	FUNDS	COST (\$000)	FED (\$000)	MATCH (\$000)
2010	19		47	PM	18509	H722201C	SAHUARITA TI	New Traffic Interchange	IM	\$3,000	\$2,829	\$168
2010	19		47	PM	18409	H722201D	SAHUARITA TI	Design	PAG 2.6%	\$2,100		
2010	40		8	MO	18910	H766201C	JCT SR 95 - WALNUT CREEK (EB)	R&R AC (5" TL & 3" PL) & FR	IM	\$18,500	\$17,446	\$1,036
2010	40		9.83	MO	22510	H742001C	LAKE HAVASU TI UP #1586	Bridge Repair	BR	\$570	\$456	\$114
2010	40		11	MO	14910	H692301C	CHEMEHUEVI & BOULDER WASH BRIDGES, STRs # 376, 1587, 1588, & 1589	Scour retrofit	IM	\$800	\$754	\$45
2010	60		220	GI	14407	H684501C	BOYCE THOMPSON STATE PARK	Construct road	STATE	\$1,400		
2010	64		235	CN	15310	H692701C	TUSAYAN STREET IMPROVEMENTS	Widen roadway and safety improvements	NH	\$2,900	\$2,735	\$162
2010	64		235	CN	15310	H692701C	TUSAYAN STREET IMPROVEMENTS	Widen roadway and safety improvements	NH	\$2,000	\$1,886	\$112
2010	66			CN	50110	H777901X	HISTORIC ROUTE 66, ARIZONA: TOPOCK TO HOLBROOK	Update Corridor Management Plan	SB	\$75		
2010	70		253.4	GI	15408	H788401D	RAILROAD OVERPASS TO JCT SR 77	Design (roadway and railroad structure)	STP	\$340	\$321	\$19
2010	70		271.3	GI	14710	H661401C	SAN CARLOS RIVER BR #2910	Bridge replacement	BR	\$10,000	\$8,000	\$2,000
2010	70		331	GH	21410	H674901C	PIMA TO SAFFORD	Slope Flattening	STP	\$890	\$839	\$50
2010	73		350.3	NA	21710	H778001C	COTTONWOOD CANYON - HON DAH	1/2" Mill & Replace		\$1,300		
2010	74		24.1	MA	17210	HX22401C	LAKE PLEASANT PARKWAY	Install Traffic Signal	STP	\$170	\$160	\$10
2010	74		24.1	MA	17210	HX22401C	LAKE PLEASANT PARKWAY	Install Traffic Signal	GVT	\$85		
2010	77		82	PM	14110	С	TANGERINE RD TO PINAL COUNTY LINE	Design	STP	\$2,000	\$1,886	\$112
2010	77		374.4	NA	16810	H753201C	MP 374.38 AND MP 383.5	Culvert extensions	NH	\$2,500	\$2,358	\$140
2010	77		379.2	NA	22110	H792301C	WASHBOARD WASH	2.5" Mill & Replace	NH	\$110	\$104	\$6
2010	78		169	GE	21209	H666901C	JAKES CORNER (REALIGNMENT)	Realign highway to soften sharp curve, includes one culvert	STP	\$515	\$486	\$29
2010	79		124	PN	19609	H690601C	ORACLE JCT - FLORENCE HIGHWAY	Extend RCB Culverts	STP	\$1,020	\$962	\$57
2010	80		316	СН	13309	H718101C	TOMBSTONE COURTHOUSE STATE PARK	Construct parking	STATE	\$425		
2010	80		364	СН	18310	H624306D	DOUGLAS STRATEGIC WEIGHT & INSPECTION STATION (NE CORNER SR 80 & US 191)	Design New Administration & Truck Inspection Buildings	CBI	\$300	\$283	\$17
2010	80		364	СН	22706	H624301X	DOUGLAS STRATEGIC WEIGHT & INSPECTION STATION (NE CORNER SR 80 & US 191)	Install voice & data lines	CBI	\$45	\$42	\$3
2010	86		128.5	PM	15210	D	SANTA ROSA RANCH SEGMENT	Design (roadway widening)	STP	\$600	\$566	\$34
2010	86		132.8	PM	13910	С	KITT PEAK ROAD SEGMENT	Roadway widening	STP	\$7,000	\$6,601	\$392
2010	86		137.1	PM	11609	H740301C	SAN PEDRO ROAD SEGMENT	Widen roadway to 40'	STP	\$15,100	\$14,239	\$846
2010	86		141.1	PM	11408	H713701C	MP 141.1 TO RESERVATION BOUNDARY	Construct roadway widening	ARRA	\$14,000		
2010	86		159.5	PM	19610	H680601L	VALENCIA RD - KINNEY RD	DCR & EA	PAG 2.6%	\$260		
2010	87		263	GI	13409	H718301C	TONTO NATURAL BRIDGE	Construct new road	STATE	\$675		
2010	87		267	GI	22010	H683201C	PINE - RIM	3" RR & AR-ACFC	STP	\$3,750	\$3,536	\$210
2010	87		346	NA	13209	H717901C	HOMOLOVI RUINS STATE PARK	Construct road	STATE	\$1,025		
2010	89		269	YV	15110	H749601C	MARTINEZ RIVER BR, STR #1320	Scour retrofit	STP	\$220	\$207	\$12

CFY	RT	-	BMP	СО	ltem No	TRACS	LOCATION	Type Of Work	FUNDS	COST (\$000)	FED (\$000)	MATCH (\$000)
2010	89		313.8	YV	10710	С	SUNDOG ROAD BRIDGE (OLD BLACK CYN HWY)	Turnback of ownership and maintenance (IGA Repayment)	STATE/FA	\$1,400		
2010	89	A	334	YV	17310	H571801C	MINGUS WEST CURVE (BETWEEN PRESCOTT & JEROME)	Curve Realignment	HES	\$606		
2010	89	Α	365	YV	15208	D	RED ROCK STATE PARK	Design	STATE	\$100		
2010	89	A	373.1	ΥV	18210	HX21901C	JUNCTION AIRPORT ROAD	Traffic Signal & Intersection Improvements	STP	\$370	\$349	\$21
2010	89	A	373.1	YV	18210	HX21901C	JUNCTION AIRPORT ROAD	Traffic Signal & Intersection Improvements	GVT	\$370		
2010	90		328.6	СН	15610	H600501C	SAN PEDRO RIVER BR (STRUCTURE NO 2944)	Bridge replacement	BR	\$2,500	\$2,000	\$500
2010	90		328.6	СН	15610	H600501C	SAN PEDRO RIVER BR (STRUCTURE NO 2944)	Bridge replacement	STP	\$2,100	\$1,980	\$118
2010	93		0	MO	11608	H395505C	HOOVER DAM BRIDGE	Construct new bridge	STATE/FA	\$4,000		
2010	93		101.8	MO	11009	R	ANTELOPE WASH	Acquire right of way	NH	\$700	\$660	\$39
2010	95		0	MO	15708	D	LAKE HAVASU STATE PARK (CONTACT POINT)	Design, Phase I	STATE	\$250		
2010	95		145	LA	18010	H596901U	COLORADO RIVER BR @ PARKER	Utility Relocation	BR	\$188	\$150	\$38
2010	95		156.6	LA	17410	H638001C	HOLIDAY HARBOUR	Widening and Drainage Improvements	GVT	\$1,316		
2010	95		156.6	LA	17410	H638001C	HOLIDAY HARBOUR	Widening and Drainage Improvements	NH	\$2,885	\$2,721	\$162
2010	95		156.6	LA	17410	H638001C	HOLIDAY HARBOUR	Widening and Drainage Improvements	GVT	\$20		
2010	101	L	20	MA	46310	H748901C	51ST AVE TO 35TH AVE (EB)	Construct Additional Auxillary Lane	ARRA	\$3,000		
2010	160		321.8	CN	18809	H669501C	SR 264 / TUBA CITY	Roadway lighting	HES	\$1,874		
2010	160		349	CN	16310	H709101C	JCT NAVAJO ROUTE 16	Construct turn lanes	NH	\$700	\$660	\$39
2010	160		465.1	AP	18909	H730903C	TEEC NOS POS POE	Install truck axle scale & necessary road improvements	NH	\$550	\$519	\$31
2010	163		395.3	NA	21510	HX19101C	US 163 AT KAYENTA SCHOOL	Traffic signal installation	STP	\$186	\$175	\$10
2010	163		395.3	NA	21510	HX19101C	US 163 AT KAYENTA SCHOOL	Traffic signal installation	GVT	\$326		
2010	177		139.2	PN	15509	H760301C	MP 139.16 @ AAR/DOT NO.742- 390-N	Install concrete railroad crossing surface and LED flasher upgrade	HES	\$225		
2010	179		305	YV	50010	H777201X	RED ROCK VISITOR CONTACT CENTER	Design of Interpretive Exhibits and Gardens	SB	\$320		
2010	179		305	YV	50010	H777201X	RED ROCK VISITOR CONTACT CENTER	Design of Interpretive Exhibits and Gardens	GVT	\$80		
2010	189		0	SC	20705	C,X	MARIPOSA PORT OF ENTRY	Cyberport Improvements	STP	\$140	\$132	\$8
2010	189			SC	22710	L	MARIPOSA ROAD, NOGALES	Design Concept Report & Environmental Assessment	CBI	\$2,000	\$1,886	\$112
2010	191		87.9	GH	11810	H503704C	DIAL WASH TO TEN RANCH (SEG II)	Construct parallel roadway	ARRA	\$11,900		
2010	191		151.7	GE	17710	H790201C	MP 151.68 to MP 151.87	Slope Flattening	STP	\$1,000	\$943	\$56
2010	191		153	GE	15510	H641701C	GUTHRIE BR #352	Bridge Demolition	STP	\$1,800	\$1,697	\$101
2010	191		367	AP	16308	R	NAHATA' DZIIL RD - SANDERS TI	Acquire Right of Way	STP	\$600	\$566	\$34
2010	191		374	AP	21610	H681901C	JCT I-40 TO MP 385	3" AC & SC	STP	\$6,600	\$6,224	\$370
2010	191		446	AP	12309	H543802D	CHINLE SOUTH	Design roadway widening	STP	\$104	\$98	\$6
2010	202	L	10	MA	25009	H774901C	MP 10 TO MP 17	Sign replacement and rehabilitation	NH	\$750	\$707	\$42
2010	260		214	ΥV	12210	С	WESTERN DRIVE TO THOUSAND TRAILS	Reconstruct roadway (JPA payment)	STATE/FA	\$11,000		
2010	260		269	GI	14801	H469801U	DOUBTFUL CANYON SECTION	Utility Relocation	NH	\$30	\$28	\$2

CFY	RT	- BMP	СО	ltem No	TRACS	LOCATION	Type Of Work	FUNDS	COST (\$000)	FED (\$000)	MATCH (\$000)
2010	260	269	GI	15605	H4698XXD	DOUBTFUL CANYON SECTION	Design (Roadway)	NH	\$500	\$472	\$28
2010	260	269	GI	13005	С	DOUBTFUL CANYON SECTION	Construction Water	GAN	\$1,625		
2010	260	269	GI	11902	H469801C	DOUBTFUL CANYON SECTION	Reconstruct Roadway	GAN	\$40,000		
2010	260	281.9	NA	22410	H796801C	MP 281.9 TO 301.5	Tree removal	HSIP	\$400		
2010	260	350	NA	22310	H609701C	MP 349.7 (PINETOP)	Rehabilitate Retaining Wall	STP	\$150	\$141	\$8
2010	260	356	NA	15209	H681201C	MP 356-357.6	Install new R/W fence	STP	\$240	\$226	\$13
2010	264	359.5	NA	22210	H778101C	COCONINO-NAVAJO COUNTY LINE	2" Overlay & Double Chip Seal	STP	\$750	\$707	\$42
2010	264	474	AP	15010	H712101C	BLACK CREEK BRIDGE, STR #624	Scour retrofit	BR	\$550	\$440	\$110
2010	999		SW	12610	D	TOC PASSING LANE	Design passing lane	STATE/FA	\$500		
2010	999		SW	12810	L	TOC MAJOR PROJECT/CORRIDOR STUDIES	DCR/Location Studies	STP	\$2,000	\$1,886	\$112
2010	999		SW	13010	D	TOC - MAJOR PROJECT DESIGN	FY 2011 & 2012 Project Design	STP	\$4,000	\$3,772	\$224
2010	999		SW	13809	H755001C	STATEWIDE STEEL GIRDER BRIDGE REHABILITATION	Collision damage repair	IM	\$1,100	\$1,037	\$62
2010	999		PM	16009	L	PAG REGIONWIDE	Scoping Pool (Preliminary studies)	PAG 2.6%	\$155		
2010	999		PM	16010	L	PAG REGIONWIDE	Scoping Pool (Preliminary studies)	PAG 2.6%	\$399		
2010	999		MA	16110	H726301C	VARIOUS LOCATIONS	Replace electronic controls in Pump Stations	STP	\$750	\$707	\$42
2010	999		MA	16210	H662101C	VARIOUS ROUTES IN MARICOPA COUNTY	Breakaway Cable Terminal (BCT) Replacement	HES	\$2,000		
2010	999		SW	22610	Х	ARIZONA / SONORA BORDER	Master Plan	CBI	\$1,000	\$943	\$56
2010	999		СН	22810		CHINO ROAD, DOUGLAS	Design Concept Report & Environmental Assessment	CBI	\$1,500	\$1,415	\$84
2010	999		CH	22910		CHINO ROAD, DOUGLAS	Extend Road 0.25 miles	CBI	\$2,000	\$1,886	\$112
2010	999		SW	70010	D	ENGINEERING TECHNICAL	Construction Preparation: Technical	STATE/FA	\$1,300		
						GROUP - STATEWIDE	Engineering Group				
2010	999		SW	70110	D	ROADWAY GROUP - STATEWIDE	Construction Preparation: Roadway Group	STATE/FA	\$6,000		
2010	999		SW	70210	D	TRAFFIC GROUP - STATEWIDE	Construction Preparation: Traffic Group	STATE/FA	\$2,800		
2010	999		SW	70310	G	MATERIALS GROUP - STATEWIDE	Construction Preparation: Materials Group	STATE/FA	\$3,000		
2010	999		SW	70410	D	PROJECT MANAGEMENT - STATEWIDE	Construction Preparation: Statewide Project Management	STATE/FA	\$2,000		
2010	999		SW	70510	D	STATEWIDE - ENGINEERING DEVELOPMENT	Design Contract modifications (ECS)	STATE/FA	\$4,106		
2010	999		SW	70710	D	ITD - STATEWIDE	Statewide Engineering Development	STATE/FA	\$4,738		
2010	999		SW	70810	U	UTILITY GROUP - STATEWIDE	Utility Location Services	STATE/FA	\$2,000		
2010	999		SW	70910	Х	HAZARDOUS MATERIAL - STATEWIDE	Hazardous Material Removal	STATE/FA	\$100		
2010	999		SW	71010	R	R/W ACQUISITION & APPRAISAL - STATEWIDE	R/W Acquisition & Appraisal	STATE/FA	\$2,000		
2010	999		SW	71110	R	R/W PLANS - STATEWIDE	R/W Plans & Titles Preparation	STATE/FA	\$5,000		
2010	999		SW	71210	С	TRAFFIC ENGINEERING - STATEWIDE	Traffic Signals	STATE/FA	\$1,544		
2010	999		SW	71310	С	SIGNAL WAREHOUSE - STATEWIDE	Signal warehouse & RPMS	STATE/FA	\$2,800		

CFY	RT	-	BMP	СО	ltem No	TRACS	LOCATION	Type Of Work	FUNDS	COST (\$000)	FED (\$000)	MATCH (\$000)
2010	999			SW	71410	С	BRIDGE INSPECTION & REPAIRS - STATEWIDE	Fund provides for bridge inspection program, by both in-house staff & consultants, for emergency bridge repairs & upgrading	STATE/FA	\$4,950		
2010	999			SW	71510	С	BRIDGE, SCOUR - STATEWIDE	Bridge Scour Protection	STATE/FA	\$1,700		
2010	999			SW	71610	Х	TRANSPORTATION ENHANCEMENT IMPROVEMENTS - STATEWIDE	Scenic Roads Program	STATE/FA	\$382		
2010	999			SW	71910	D	ENVIRONMENTAL - ARCHAEOLOGICAL	Archaeological Studies (Major Projects)	STATE/FA	\$3,016		
2010	999			SW	72010	U	UTILITY RELOCATION - STATEWIDE	Utility Relocation Agreement: Relocation of utilities with prior rights, as required by ADOT construction	STATE/FA	\$1,000		
2010	999			SW	72110	С	EMERGENCY PROJECTS - STATEWIDE	Contract Repair	STATE/FA	\$1,686		
2010	999			SW	72210	Х	TRANSPORTATION ENHANCEMENT IMPROVEMENTS - STATEWIDE	Contingency	TEA	\$374	\$353	\$21
2010	999			SW	72310	С	CONTINGENCY - STATEWIDE	Program Cost Adjustments	STATE/FA	\$30,477		
2010	999			SW	72510	С	PAVEMENT PRESERVATION - STATEWIDE	Pavement Preservation	STATE/FA	\$30,439		
2010	999			SW	72810	С	HIGHWAY SAFETY IMPROVEMENT PROGRAM	Safety	HSIP	\$12,194		
2010	999			SW	72910	Р	PLANNING RESEARCH - STATEWIDE	State Planning Research	SPR	\$17,573		
2010	999			SW	73010	Х	CIVIL RIGHTS OFFICE	Supportive Services, DBE & OJT Programs	DBE	\$858		
2010	999			SW	73110	Х	PUBLIC INFORMATION - STATEWIDE	Public Information	STATE/FA	\$2,000		
2010	999			SW	73310	С	DISTRICT MINOR PROJECTS	Construct district minor projects	STATE/FA	\$26,565		
2010	999			SW	73410	D/C	STATEWIDE - REST AREA REHABILITATION	Emergency Repairs	STATE/FA	\$1,000		
2010	999			SW	73510	L	SCOPING - STATEWIDE	Major Project Scoping	STATE/FA	\$2,000		
2010	999			SW	73910	Х	OUTDOOR ADVERTISING CONTROL	Outdoor Advertising Control	STATE/FA	\$300		
2010	999			SW	74310	С	POE - STATEWIDE	Operational Support / Capital Purchases	STATE/FA	\$2,862		
2010	999			SW	74410	D	STATEWIDE - DISTRICT MINOR PROJECTS	Design	STATE/FA	\$3,183		
2010	999			SW	74510	Х	PRIVITIZATION - STATEWIDE	Privatization/alternative funding	STATE/FA	\$574		
2010	999			SW	74610	D	TRANSPORTATION ENHANCEMENT IMPROVEMENTS - STATEWIDE	Design	TEA	\$833	\$786	\$47
2010	999			SW	74810	С	MINOR PAVEMENT PRESERVATION - STATEWIDE	Construct Minor Pavement Preservation	STATE/FA	\$4,486		
2010	999			SW	75010	С	TRANSPORTATION ENHANCEMENT IMPROVEMENTS - STATEWIDE	Projects of Opportunity	TEA	\$3,162	\$2,982	\$177
2010	999			SW	75210	Х	RISK MANAGEMENT - STATEWIDE	Risk Management Indemnification	STATE/FA	\$2,500		

CFY	RT	-	BMP	СО	ltem No	TRACS	LOCATION	Type Of Work	FUNDS	COST (\$000)	FED (\$000)	MATCH (\$000)
2010	999			SW	75310	С	TRANSPORTATION ENHANCEMENT IMPROVEMENTS - STATEWIDE	Construction	TEA	\$13,294	\$12,536	\$744
2010	999			SW	75410	X	TRANSIT - STATEWIDE	Public Transit - Section 5310 Elderly & Disabled	STP	\$1,500	\$1,415	\$84
2010	999			SW	75510	С	PARTNERING - STATEWIDE	Partnering Support	STATE	\$106		
2010	999			SW	75610	D	BRIDGE, DESIGN - STATEWIDE	Bridge (Design-consultant)	STATE/FA	\$1,000		
2010	999			SW	75710	X	STATEWIDE - LEGISLATIVE SERVICES	Professional & outside services	STATE	\$200		
2010	999			SW	75810	Х	TRANSIT - STATEWIDE	Public Transit - Section 5311 / Urban	STP	\$7,000	\$6,601	\$392
2010	999			SW	76210	С	BRIDGE REPLACEMENT & REHABILITATION - STATEWIDE	Bridge Replacement & rehabilitation	BR	\$8,206	\$6,565	\$1,641
2010	999			SW	76510	С	FEDERAL AGENCY SUPPORT - STATEWIDE	Resource Agency Supplemental Support	STATE/FA	\$1,000		
2010	999			SW	76610	D/C	RURAL ITS - STATEWIDE	Design/Construct	STATE/FA	\$1,300		
2010	999			SW	76710	Х	TRAINING, NHI - STATEWIDE	National Hwy Institute Technical Training	STP	\$286	\$270	\$16
2010	999			SW	76810	Х	TRAINING, ITD TECHNICAL - STATEWIDE	Training	STATE	\$400		
2010	999			SW	77010	D/C	STATEWIDE - SLOPE MANAGEMENT	Design/Construct	STATE/FA	\$4,054		
2010	999			SW	77210	D/C	STATE PARKS - STATEWIDE	State Parks Program (Design Modifications/Contingency)	STATE	\$70		
2010	999			SW	77310	С	PREVENTATIVE PAVEMENT PRESERVATION - STATEWIDE	Preventative Pavement Preservation	STATE/FA	\$9,011		
2010	999			SW	77410	Х	PRIMAVERA SUPPORT - STATEWIDE	Primavera Support	STATE	\$479		
2010	999			SW	77610	D	STATEWIDE - ENVIRONMENTAL	On-call Consultants	STATE/FA	\$4,545		
2010	999			SW	77710	D	STATEWIDE - ENVIRONMENTAL	Support Services	STATE/FA	\$1,201		
2010	999			SW	77810	Р	STATEWIDE - MATCH FOR FEDERAL FUNDS	SPR Part I, SPR Part II, STP	STATE	\$1,052		
2010	999			SW	77910	R	RIGHT OF WAY CONTINGENCY - STATEWIDE	Right of Way Acquisitions	STATE/FA	\$5,000		
2010	999			SW	78010	R	RIGHT OF WAY - STATEWIDE	Access Management	STATE/FA	\$2,000		
2010	999			SW	78310	С	SIGN REHABILITATION - STATEWIDE	Sign Rehabilitation	STATE/FA	\$3,000		
2010	999			SW	78510	Х	FEDERAL TAX EVASION PROGRAM	Dyed Fuel Enforcement	STP	\$375	\$354	\$21
2010	999			SW	78610	H3940XXX	STATEWIDE - RECREATIONAL TRAILS PROGRAM	Recreational Trails Program	NRT	\$2,146		
2010	999			SW	78610	H3940XXX	STATEWIDE - RECREATIONAL TRAILS PROGRAM	Recreational Trails Program - State Park Match	GVT	\$966		
2010	999			SW	78810	H790901X	STATEWIDE - RURAL ITS	Preservation	STATE/FA	\$1,250		
2010	999			SW	78910	C	DECK REPLACEMENT - STATEWIDE	Bridge deck rehabilitation	STATE/FA	\$3,000		
2010	999			SW	79110	С	STATEWIDE - REST AREA PRESERVATION	Rest Area Preservation	STATE/FA	\$4,600		
2010	999			SW	79210		ROADSIDE FACILITIES SUPPORT	Operational Support	STATE	\$300		
2010	999			SW	79310	С	PORTS OF ENTRY	Port of Entry Rehabilitation	STATE/FA	\$10,000		

CFY	RT	-	BMP	CO	ltem No	TRACS	LOCATION	Type Of Work	FUNDS	COST (\$000)	FED (\$000)	MATCH (\$000)
2010	999			SW	79410	С	SAFE ROUTES TO SCHOOL PROGRAM	Safe Routes to School	SRS	\$2,500		
2010	999			SW	79510	D	STORM WATER PROTECTION PLAN	Storm Water Protection	STATE/FA	\$1,281		
								SUMMARY TOTAL F	OR FY 2010	\$703,629	\$255,483	\$18,529
2011	10		248	PM	10208	H758301C	INA RD TI	Reconstruct TI & Mainline	IM	\$17,400	\$16,408	\$974
2011	10		248	PM	10208	С	INA RD TI	Reconstruct TI & Mainline	NH	\$17,764	\$16,751	\$995
2011	10		252.8	PM	13310	С	RUTHRAUFF RD - PRINCE RD	Reconstruct TI & Mainline	NH	\$18,000	\$16,974	\$1,008
2011	10		260	PM	10811	H796501C	ITOC	Regional Traffic Operations Center	PAG 2.6%	\$1,020		
2011	60		0	LA	10211	H739001C	ALAMO LAKE STATE PARK	Construct parking	STATE	\$800		
2011	60		222.3	PN	12910	С	SILVER KING SECTION	Reconstruct roadway	STP	\$15,000	\$14,145	\$840
2011	60		230	PN	11008	H581801C	OAK FLAT - DEVIL'S CANYON	Construct passing/climbing lane	STP	\$6,250	\$5,894	\$350
2011	70		340.1	GH	16111	H510901D	SAFFORD TO SOLOMON	Design (roadway widening to four lanes with a continuous center turn lane)	STP	\$2,000	\$1,886	\$112
2011	77		100	PN	10311	H739101C	ORACLE STATE PARK	Construct parking	STATE	\$500		
2011	80		364	СН	10711	H624302C	DOUGLAS STRATEGIC WEIGHT & INSPECTION STATION (NE CORNER SR 80 & US 191)	Construction of New Administration & Truck Inspection Buildings	CBI	\$2,439	\$2,300	\$137
2011	86		159.5	PM	11508	H680601C	VALENCIA RD - KINNEY RD	Construct roadway widening to 4 lanes	PAG 2.6%	\$1,540		
2011	86		159.5	PM	11508	H680601C	VALENCIA RD - KINNEY RD	Construct roadway widening to 4 lanes	STP	\$22,000	\$20,746	\$1,232
2011	89	Α	323.2	YV	10611	H727601C	VIEWPOINT TI	Construct TI	STP	\$7,000	\$6,601	\$392
2011	95		0	MO	10511	D	LAKE HAVASU STATE PARK (CONTACT POINT)	Design, Phase II	STATE	\$100		
2011	160		375.9	NA	11710	H512001C	JCT SR 564 - TSEGI, PHASE I	Construct dual passing lanes	NH	\$2,250	\$2,122	\$126
2011	189		0.1	SC	18006	H790601C	MARIPOSA PORT OF ENTRY, NOGALES	Construct new parking area & road improvements	CBI	\$1,079	\$1,017	\$60
2011	191		448.3	AP	21008	H748601C	CHINLE TO MANY FARMS, PH I	Replace and install fencing and cattle guards	STP	\$500	\$472	\$28
2011	191		453.3	AP	15910	С	CHINLE TO MANY FARMS, PH II	Remove and Replace Fence, Gates and Cattle Guards	STP	\$800	\$754	\$45
2011	260		214	YV	10011	H386802C	WESTERN DRIVE TO THOUSAND TRAILS	Reconstruct roadway (JPA payment)	STATE/FA	\$11,200		
2011	260		317.2	NA	12510	H770501C	HEBER TO SHOW LOW, MP317.16- 317.9 EB, MP 319.23-320.45 WB, MP 330.75-332, WB	Construct passing lanes	NH	\$3,000	\$2,829	\$168
2011	999			PM	16011	L	PAG REGIONWIDE	Scoping Pool (Preliminary studies)	PAG 2.6%	\$200		
2011	999			SW	70011	D	ENGINEERING TECHNICAL GROUP - STATEWIDE	Construction Preparation: Technical Engineering Group	STATE/FA	\$1,300		
2011	999			SW	70111	D	ROADWAY GROUP - STATEWIDE	Construction Preparation: Roadway Group	STATE/FA	\$6,000		
2011	999			SW	70211	D	TRAFFIC GROUP - STATEWIDE	Construction Preparation: Traffic Group	STATE/FA	\$2,800		
2011	999			SW	70311	G	MATERIALS GROUP - STATEWIDE	Construction Preparation: Materials Group	STATE/FA	\$3,000		
2011	999			SW	70411	D	PROJECT MANAGEMENT - STATEWIDE	Construction Preparation: Statewide Project Management	STATE/FA	\$2,000		
2011	999			SW	70511	D	STATEWIDE - ENGINEERING DEVELOPMENT	Design Contract modifications (ECS)	STATE/FA	\$4,000		
2011	999			SW	70711	D	ITD - STATEWIDE	Statewide Engineering Development	STATE/FA	\$2,000		
2011	999			SW	70811	U	UTILITY GROUP - STATEWIDE	Utility Location Services	STATE/FA	\$2,000		

CFY	RT	-	BMP	СО	ltem No	TRACS	LOCATION	Type Of Work	FUNDS	COST (\$000)	FED (\$000)	MATCH (\$000)
2011	999			SW	70911	Х	HAZARDOUS MATERIAL - STATEWIDE	Hazardous Material Removal	STATE/FA	\$100		
2011	999			SW	71011	R	R/W ACQUISITION & APPRAISAL - STATEWIDE	R/W Acquisition & Appraisal	STATE/FA	\$2,000		
2011	999			SW	71111	R	R/W PLANS - STATEWIDE	R/W Plans & Titles Preparation	STATE/FA	\$5,000		
2011	999			SW	71211	С	TRAFFIC ENGINEERING - STATEWIDE	Traffic Signals	STATE/FA	\$2,100		
2011	999			SW	71311	С	SIGNAL WAREHOUSE - STATEWIDE	Signal warehouse & RPMS	STATE/FA	\$2,800		
2011	999			SW	71411	С	BRIDGE INSPECTION & REPAIRS - STATEWIDE	Fund provides for bridge inspection program, by both in-house staff & consultants, for emergency bridge repairs & upgrading	STATE/FA	\$5,000		
2011	999			SW	71511	C	BRIDGE, SCOUR - STATEWIDE	Bridge Scour Protection	STATE/FA	\$2,000		
2011	999			SW	71611	X	TRANSPORTATION ENHANCEMENT IMPROVEMENTS - STATEWIDE	Scenic Roads Program	STATE/FA	\$100		
2011	999			SW	71911	D	ENVIRONMENTAL - ARCHAEOLOGICAL	Archaeological Studies (Major Projects)	STATE/FA	\$2,500		
2011	999			SW	72011	U	UTILITY RELOCATION - STATEWIDE	Utility Relocation Agreement: Relocation of utilities with prior rights, as required by ADOT construction	STATE/FA	\$1,000		
2011	999			SW	72111	С	EMERGENCY PROJECTS - STATEWIDE	Contract Repair	STATE/FA	\$1,100		
2011	999			SW	72211	X	TRANSPORTATION ENHANCEMENT IMPROVEMENTS - STATEWIDE	Contingency	TEA	\$319	\$301	\$18
2011	999			SW	72311	С	CONTINGENCY - STATEWIDE	Program Cost Adjustments	STATE/FA	\$5,000		
2011	999			SW	72511	С	PAVEMENT PRESERVATION - STATEWIDE	Pavement Preservation	STATE/FA	\$120,000		
2011	999			SW	72811	С	HIGHWAY SAFETY IMPROVEMENT PROGRAM	Safety	HSIP	\$17,140		
2011	999			SW	72911	Р	PLANNING RESEARCH - STATEWIDE	State Planning Research	SPR	\$7,547		
2011	999			SW	73011	X	CIVIL RIGHTS OFFICE	Supportive Services, DBE & OJT Programs	DBE	\$320		
2011	999			SW	73111	X	PUBLIC INFORMATION - STATEWIDE	Public Information	STATE/FA	\$3,000		
2011	999			SW	73311	С	DISTRICT MINOR PROJECTS	Construct district minor projects	STATE/FA	\$20,000		
2011	999			SW	73411	D/C	STATEWIDE - REST AREA REHABILITATION	Emergency Repairs	STATE/FA	\$500		
2011	999			SW	73511	L	SCOPING - STATEWIDE	Major Project Scoping	STATE/FA	\$2,000		
2011	999			SW	73911	X	OUTDOOR ADVERTISING CONTROL	Outdoor Advertising Control	STATE/FA	\$300		
2011	999			SW	74311	С	POE - STATEWIDE	Operational Support / Capital Purchases	STATE/FA	\$1,500		
2011	999			SW	74411	D	STATEWIDE - DISTRICT MINOR PROJECTS	Design	STATE/FA	\$2,500		
2011	999			SW	74511	Х	PRIVITIZATION - STATEWIDE	Privatization/alternative funding	STATE/FA	\$300		

CFY	RT	-	BMP	СО	ltem No	TRACS	LOCATION	Type Of Work	FUNDS	COST (\$000)	FED (\$000)	MATCH (\$000)
2011	999			SW	74611	D	TRANSPORTATION ENHANCEMENT IMPROVEMENTS - STATEWIDE	Design	TEA	\$637	\$601	\$36
2011	999			SW	74811	С	MINOR PAVEMENT PRESERVATION - STATEWIDE	Construct Minor Pavement Preservation	STATE/FA	\$5,000		
2011	999			SW	75011	С	TRANSPORTATION ENHANCEMENT IMPROVEMENTS - STATEWIDE	Projects of Opportunity	TEA	\$1,500	\$1,415	\$84
2011	999			SW	75211	Х	RISK MANAGEMENT - STATEWIDE	Risk Management Indemnification	STATE/FA	\$2,500		
2011	999			SW	75311	С	TRANSPORTATION ENHANCEMENT IMPROVEMENTS - STATEWIDE	Construction	TEA	\$5,419	\$5,110	\$303
2011	999			SW	75411	Х	TRANSIT - STATEWIDE	Public Transit - Section 5310 Elderly & Disabled	STP	\$1,500	\$1,415	\$84
2011	999			SW	75511	С	PARTNERING - STATEWIDE	Partnering Support	STATE	\$100		
2011	999			SW	75611	D	BRIDGE, DESIGN - STATEWIDE	Bridge (Design-consultant)	STATE/FA	\$1,000		
2011	999			SW	75711	Х	STATEWIDE - LEGISLATIVE SERVICES	Professional & outside services	STATE	\$200		
2011	999			SW	75811	Х	TRANSIT - STATEWIDE	Public Transit - Section 5311 / Urban	STP	\$5,000	\$4,715	\$280
2011	999			SW	76211	С	BRIDGE REPLACEMENT & REHABILITATION - STATEWIDE	Bridge Replacement & rehabilitation	BR	\$10,519	\$8,415	\$2,104
2011	999			SW	76511	С	FEDERAL AGENCY SUPPORT - STATEWIDE	Resource Agency Supplemental Support	STATE/FA	\$1,000		
2011	999			SW	76611	D/C	RURAL ITS - STATEWIDE	Design/Construct	STATE/FA	\$1,300		
2011	999			SW	76711	Х	TRAINING, NHI - STATEWIDE	National Hwy Institute Technical Training	STP	\$286	\$270	\$16
2011	999			SW	76811	Х	TRAINING, ITD TECHNICAL - STATEWIDE	Training	STATE	\$400		· · ·
2011	999			SW	77011	D/C	STATEWIDE - SLOPE MANAGEMENT	Design/Construct	STATE/FA	\$4,000		
2011	999			SW	77211	D/C	STATE PARKS - STATEWIDE	State Parks Program (Design Modifications/Contingency)	STATE	\$50		
2011	999			SW	77311	С	PREVENTATIVE PAVEMENT PRESERVATION - STATEWIDE	Preventative Pavement Preservation	STATE/FA	\$10,000		
2011	999			SW	77411	Х	PRIMAVERA SUPPORT - STATEWIDE	Primavera Support	STATE	\$300		
2011	999			SW	77611	D	STATEWIDE - ENVIRONMENTAL	On-call Consultants	STATE/FA	\$4,545		
2011	999			SW	77711	D	STATEWIDE - ENVIRONMENTAL	Support Services	STATE/FA	\$1,200		
2011	999			SW	77811	Р	STATEWIDE - MATCH FOR FEDERAL FUNDS	SPR Part I, SPR Part II, STP	STATE	\$400		
2011	999			SW	77911	R	RIGHT OF WAY CONTINGENCY - STATEWIDE	Right of Way Acquisitions	STATE/FA	\$5,000		
2011	999			SW	78011	R	RIGHT OF WAY - STATEWIDE	Access Management	STATE/FA	\$2,000		
2011	999			SW	78311	С	SIGN REHABILITATION - STATEWIDE	Sign Rehabilitation	STATE/FA	\$3,000		
2011	999			SW	78411	С	STATE PARKS - STATEWIDE	State Parks Program	STATE	\$1,000		
2011	999			SW	78511	Х	FEDERAL TAX EVASION PROGRAM	Dyed Fuel Enforcement	STP	\$375	\$354	\$21

CFY	RT	-	BMP	СО	ltem No	TRACS	LOCATION	Type Of Work	FUNDS	COST (\$000)	FED (\$000)	MATCH (\$000)
2011	999			SW	78611	H3940XXX	STATEWIDE - RECREATIONAL TRAILS PROGRAM	Recreational Trails Program	NRT	\$1,286		
2011	999			SW	78611	H3940XXX	STATEWIDE - RECREATIONAL TRAILS PROGRAM	Recreational Trails Program - State Park Match	GVT	\$322		
2011	999			SW	78811	D/C	STATEWIDE - RURAL ITS	Preservation	STATE/FA	\$1,250		
2011	999			SW	78911	С	DECK REPLACEMENT - STATEWIDE	Bridge deck rehabilitation	STATE/FA	\$4,500		
2011	999			SW	79111	С	STATEWIDE - REST AREA PRESERVATION	Rest Area Preservation	STATE/FA	\$2,500		
2011	999			SW	79211		ROADSIDE FACILITIES SUPPORT	Operational Support	STATE	\$300		
2011	999			SW	79311	С	PORTS OF ENTRY	Port of Entry Rehabilitation	STATE/FA	\$4,500		
2011	999			SW	79411	С	SAFE ROUTES TO SCHOOL PROGRAM	Safe Routes to School	SRS	\$2,500		
2011	999			SW	79511	D	STORM WATER PROTECTION PLAN	Storm Water Protection	STATE/FA	\$1,000		
								SUMMARY TOTAL F	OR FY 2011	\$444,457	\$131,494	\$9,413
2012	10		260	PM	11912	H796501C	ITOC	Regional Traffic Operations Center	PAG 2.6%	\$1,020		
2012	86		92	PM	11712	H734301D	INDIAN RESERVATION ROUTE 15 INTERSECTION	Intersection Improvements (Design)	PAG 2.6%	\$200		
2012	86		126.3	PM	11812	D	SAN ISIDRO INTERSECTION	Intersection Improvements (Design)	PAG 2.6%	\$200		
2012	95		32	YU	11510	H459901C	AVENUE 9E TO ABERDEEN ROAD	Reconstruct Fortuna Wash Bridge and Ave 11E intersection, widen roadway	NH	\$10,000	\$9,430	\$560
2012	260		214	YV	11612	С	WESTERN DRIVE TO THOUSAND TRAILS	Reconstruct roadway (JPA payment)	STATE/FA	\$2,800		
2012	999			SW	10812	L	TOC MAJOR PROJECT/CORRIDOR STUDIES	DCR/Location Studies	STATE/FA	\$1,500		
2012	999			SW	10912	D	TOC PASSING LANE	Design passing lanes	STATE/FA	\$500		
2012	999			SW	11012	С	TOC PASSING LANE	Construct passing lanes	STATE/FA	\$4,000		
2012	999			PM	16012	L	PAG REGIONWIDE	Scoping Pool (Preliminary studies)	PAG 2.6%	\$200		
2012	999			SW	70012	D	ENGINEERING TECHNICAL GROUP - STATEWIDE	Construction Preparation: Technical Engineering Group	STATE/FA	\$1,300		
2012	999			SW	70112	D	ROADWAY GROUP - STATEWIDE	Construction Preparation: Roadway Group	STATE/FA	\$5,000		
2012	999			SW	70212	D	TRAFFIC GROUP - STATEWIDE	Construction Preparation: Traffic Group	STATE/FA	\$2,800		
2012	999			SW	70312	G	MATERIALS GROUP - STATEWIDE	Construction Preparation: Materials Group	STATE/FA	\$3,000		
2012	999			SW	70412	D	PROJECT MANAGEMENT - STATEWIDE	Construction Preparation: Statewide Project Management	STATE/FA	\$2,000		
2012	999			SW	70512	D	STATEWIDE - ENGINEERING DEVELOPMENT	Design Contract modifications (ECS)	STATE/FA	\$3,500		
2012	999			SW	70712	D	ITD - STATEWIDE	Statewide Engineering Development	STATE	\$2,000		
2012	999			SW	70812	U	UTILITY GROUP - STATEWIDE	Utility Location Services	STATE/FA	\$1,500		
2012	999			SW	70912	Х	HAZARDOUS MATERIAL - STATEWIDE	Hazardous Material Removal	STATE/FA	\$100		
2012	999			SW	71012	R	R/W ACQUISITION & APPRAISAL - STATEWIDE	R/W Acquisition & Appraisal	STATE/FA	\$2,000		
2012	999			SW	71112	R	R/W PLANS - STATEWIDE	R/W Plans & Titles Preparation	STATE/FA	\$4,000		
2012	999			SW	71212	C	TRAFFIC ENGINEERING - STATEWIDE	Traffic Signals	STATE/FA	\$2,100		

CFY	RT	-	BMP	СО	ltem No	TRACS	LOCATION	Type Of Work	FUNDS	COST (\$000)	FED (\$000)	MATCH (\$000)
2012	999			SW	71312	С	SIGNAL WAREHOUSE - STATEWIDE	Signal warehouse & RPMS	STATE/FA	\$3,300		
2012	999			SW	71412	С	BRIDGE INSPECTION & REPAIRS - STATEWIDE	Fund provides for bridge inspection program, by both in-house staff & consultants, for emergency bridge repairs & upgrading	STATE/FA	\$4,500		
2012	999			SW	71512	С	BRIDGE, SCOUR - STATEWIDE	Bridge Scour Protection	STATE/FA	\$2,000		
2012	999			SW	71612	Х	TRANSPORTATION ENHANCEMENT IMPROVEMENTS - STATEWIDE	Scenic Roads Program	STATE/FA	\$100		
2012	999			SW	71912	D	ENVIRONMENTAL - ARCHAEOLOGICAL	Archaeological Studies (Major Projects)	STATE/FA	\$2,500		
2012	999			SW	72012	U	UTILITY RELOCATION - STATEWIDE	Utility Relocation Agreement: Relocation of utilities with prior rights, as required by ADOT construction	STATE/FA	\$1,000		
2012	999			SW	72112	С	EMERGENCY PROJECTS - STATEWIDE	Contract Repair	STATE/FA	\$1,100		
2012	999			SW	72212	Х	TRANSPORTATION ENHANCEMENT IMPROVEMENTS - STATEWIDE	Contingency	TEA	\$319	\$301	\$18
2012	999			SW	72312	С	CONTINGENCY - STATEWIDE	Program Cost Adjustments	STATE/FA	\$5,000		
2012	999			SW	72512	С	PAVEMENT PRESERVATION - STATEWIDE	Pavement Preservation	STATE/FA	\$115,000		
2012	999			SW	72812	С	HIGHWAY SAFETY IMPROVEMENT PROGRAM	Safety	HSIP	\$17,140		
2012	999			SW	72912	Р	PLANNING RESEARCH - STATEWIDE	State Planning Research	SPR	\$7,547		
2012	999			SW	73012	Х	CIVIL RIGHTS OFFICE	Supportive Services, DBE & OJT Programs	DBE	\$320		
2012	999			SW	73112	Х	PUBLIC INFORMATION - STATEWIDE	Public Information	STATE/FA	\$3,000		
2012	999			SW	73312	С	DISTRICT MINOR PROJECTS	Construct district minor projects	STATE/FA	\$24,500		
2012	999			SW	73412	D/C	STATEWIDE - REST AREA REHABILITATION	Emergency Repairs	STATE/FA	\$500		
2012	999			SW	73512	L	SCOPING - STATEWIDE	Major Project Scoping	STATE/FA	\$2,000		
2012	999			SW	73912	Х	OUTDOOR ADVERTISING CONTROL	Outdoor Advertising Control	STATE/FA	\$300		
2012	999			SW	74312	С	POE - STATEWIDE	Operational Support / Capital Purchases	STATE/FA	\$1,500		
2012	999			SW	74412	D	STATEWIDE - DISTRICT MINOR PROJECTS	Design	STATE/FA	\$2,500		
2012	999			SW	74512	Х	PRIVITIZATION - STATEWIDE	Privatization/alternative funding	STATE/FA	\$300		
2012	999			SW	74612	D	TRANSPORTATION ENHANCEMENT IMPROVEMENTS - STATEWIDE	Design	TEA	\$637	\$601	\$36
2012	999			SW	74812	С	MINOR PAVEMENT PRESERVATION - STATEWIDE	Construct Minor Pavement Preservation	STATE/FA	\$5,000		
2012	999			SW	75012	С	TRANSPORTATION ENHANCEMENT IMPROVEMENTS - STATEWIDE	Projects of Opportunity	TEA	\$1,500	\$1,415	\$84

CFY	RT	-	BMP	СО	ltem No	TRACS	LOCATION	Type Of Work	FUNDS	COST (\$000)	FED (\$000)	MATCH (\$000)
2012	999			SW	75212	Х	RISK MANAGEMENT - STATEWIDE	Risk Management Indemnification	STATE/FA	\$2,500		
2012	999			SW	75312	С	TRANSPORTATION ENHANCEMENT IMPROVEMENTS - STATEWIDE	Construction	TEA	\$5,419	\$5,110	\$303
2012	999			SW	75412	Х	TRANSIT - STATEWIDE	Public Transit - Section 5310 Elderly & Disabled	STP	\$1,500	\$1,415	\$84
2012	999			SW	75512	С	PARTNERING - STATEWIDE	Partnering Support	STATE	\$200		
2012	999			SW	75612	D	BRIDGE, DESIGN - STATEWIDE	Bridge (Design-consultant)	STATE/FA	\$1,000		
2012	999			SW	75712	Х	STATEWIDE - LEGISLATIVE SERVICES	Professional & outside services	STATE	\$200		
2012	999			SW	75812	Х	TRANSIT - STATEWIDE	Public Transit - Section 5311 / Urban	STP	\$5,000	\$4,715	\$280
2012	999			SW	76212	С	BRIDGE REPLACEMENT & REHABILITATION - STATEWIDE	Bridge Replacement & rehabilitation	BR	\$10,519	\$8,415	\$2,104
2012	999			SW	76512	С	FEDERAL AGENCY SUPPORT - STATEWIDE	Resource Agency Supplemental Support	STATE/FA	\$1,000		
2012	999			SW	76712	Х	TRAINING, NHI - STATEWIDE	National Hwy Institute Technical Training	STP	\$286	\$270	\$16
2012	999			SW	76812	Х	TRAINING, ITD TECHNICAL - STATEWIDE	Training	STATE	\$600		
2012	999			SW	77012	D/C	STATEWIDE - SLOPE MANAGEMENT	Design/Construct	STATE/FA	\$2,000		
2012	999			SW	77312	С	PREVENTATIVE PAVEMENT PRESERVATION - STATEWIDE	Preventative Pavement Preservation	STATE/FA	\$10,000		
2012	999			SW	77412	Х	PRIMAVERA SUPPORT - STATEWIDE	Primavera Support	STATE	\$300		
2012	999			SW	77612	D	STATEWIDE - ENVIRONMENTAL	On-call Consultants	STATE/FA	\$4,545		
2012	999			SW	77712	D	STATEWIDE - ENVIRONMENTAL	Support Services	STATE/FA	\$1,200		
2012	999			SW	77812	Р	STATEWIDE - MATCH FOR FEDERAL FUNDS	SPR Part I, SPR Part II, STP	STATE	\$400		
2012	999			SW	77912	R	RIGHT OF WAY CONTINGENCY - STATEWIDE	Right of Way Acquisitions	STATE/FA	\$5,000		
2012	999			SW	78312	С	SIGN REHABILITATION - STATEWIDE	Sign Rehabilitation	STATE/FA	\$3,000		
2012	999			SW	78412	С	STATE PARKS - STATEWIDE	State Parks Program	STATE	\$1,000		
2012	999			SW	78512	Х	FEDERAL TAX EVASION PROGRAM	Dyed Fuel Enforcement	STP	\$375	\$354	\$21
2012	999			SW	78612	H3940XXX	STATEWIDE - RECREATIONAL TRAILS PROGRAM	Recreational Trails Program	NRT	\$1,286		
2012	999			SW	78612	H3940XXX	STATEWIDE - RECREATIONAL TRAILS PROGRAM	Recreational Trails Program - State Park Match	GVT	\$322		
2012	999			SW	78812	D/C	STATEWIDE - RURAL ITS	Preservation	STATE/FA	\$1,000		
2012	999			SW	78912	C	DECK REPLACEMENT - STATEWIDE	Bridge deck rehabilitation	STATE/FA	\$4,000		
2012	999			SW	79112	С	STATEWIDE - REST AREA PRESERVATION	Rest Area Preservation	STATE/FA	\$2,500		
2012	999			SW	79212		ROADSIDE FACILITIES SUPPORT	Operational Support	STATE	\$300		
2012	999			SW	79312	С	PORTS OF ENTRY	Port of Entry Rehabilitation	STATE/FA	\$4,500		
2012	999			SW	79412	C	SAFE ROUTES TO SCHOOL PROGRAM	Safe Routes to School	SRS	\$2,500		

CFY	RT	-	BMP	СО	ltem No	TRACS	LOCATION	Type Of Work	FUNDS	COST (\$000)	FED (\$000)	MATCH (\$000)
2012	999			SW	79512	D	STORM WATER PROTECTION PLAN	Storm Water Protection	STATE/FA	\$1,000		
								SUMMARY TOTAL F	OR FY 2012	\$324,735	\$32,024	\$3,506
2013	10		186.7	PN	10112	H758501C	VAL VISTA TO JCT I-8	Widen roadway	IM	\$19,400	\$18,294	\$1,086
2013	10		236.4	PM	11113	С	MARANA RD TO INA RD (Frontage Roads)	Reconstruct & widen frontage roads to 40'	NH	\$6,000	\$5,658	\$336
2013	10		236.4	PM	11112	С	MARANA RD TO INA RD	Design (Reconstruct & widen frontage roads)	NH	\$4,000	\$3,772	\$224
2013	10		264	PM	11312	D	COUNTRY CLUB ROAD TI	Design traffic interchange	NH	\$4,000	\$3,772	\$224
2013	10		267.1	PM	11512	D	VALENCIA ROAD TI	Reconstruct Mainline & TI	NH	\$25,000	\$23,575	\$1,400
2013	10		269.4	PM	11412	D	WILMOT ROAD TI	Design traffic interchange	NH	\$4,000	\$3,772	\$224
2013	15		9	MO	10410	H638701C	FARM ROAD TI	Construct new underpass	NH	\$3,625	\$3,418	\$203
2013	40		340	AP	23701	H552601C	SANDERS PORT OF ENTRY	Reconstruct POE	NH	\$11,850	\$11,175	\$664
2013	60		225	PN	10313	С	SUPERIOR STREETS	Reconstruct to 4 lane roadway with center turn lane	STP	\$9,800	\$9,241	\$549
2013	70		253.4	GI	10610	С	RAILROAD OVERPASS TO JCT SR 77	Construct new roadway & railroad structure	STP	\$4,250	\$4,008	\$238
2013	77		82	PM	11413	С	TANGERINE RD TO PINAL COUNTY LINE	Widening to 6 lanes	STP	\$19,677	\$18,555	\$1,102
2013	77		82	PM	14110	С	TANGERINE RD TO PINAL COUNTY LINE	Widening to 6 lanes	STP	\$10,800	\$10,184	\$605
2013	86		92	PM	11613	H734301C	INDIAN RESERVATION ROUTE 15 INTERSECTION	Traffic Operational and Safety Improvements for the intersection of SR 86 and IRR 15	PAG 2.6%	\$1,800		
2013	89		317.5	YV	10512	С	JCT 89A TO MP 324	Widen the SR 89 corridor between SR 89A and MP 324 to improve capacity, operations and safety	STP	\$15,000	\$14,145	\$840
2013	89	A	399	CN	10810	H413401C	AIRPORT ROAD TI (JW POWELL BLVD)	Construct intersection improvements	STP	\$6,250	\$5,894	\$350
2013	90		323.5	СН	10910	H655501C	CENTRAL AVE TO MOSON RD, E OF SIERRA VISTA	Widen to 5 lanes	NH	\$5,000	\$4,715	\$280
2013	95		32	YU	11510	H459901C	AVENUE 9E TO ABERDEEN ROAD	Reconstruct Fortuna Wash Bridge and Ave 11E intersection, widen roadway	NH	\$10,000	\$9,430	\$560
2013	191		367	AP	12303	H436001C	NAHATA' DZIIL RD - SANDERS TI	Reconstruct 3 bridges and roadway	STP	\$15,254	\$14,385	\$854
2013	191		367	AP	12303	H436001C	NAHATA' DZIIL RD - SANDERS TI	Reconstruct 3 bridges and roadway	HES	\$1,528		
2013	191		446	AP	12010	H543801C	CHINLE SOUTH	Roadway widening	STP	\$2,375	\$2,240	\$133
2013	999			YU	10012	С	SAN LUIS II PORT OF ENTRY	Construct new State POE	STP	\$5,000	\$4,715	\$280
2013	999			SW	10713	D	TOC - MAJOR PROJECT DESIGN	Design	STP	\$6,000	\$5,658	\$336
2013	999			SW	10813	L	TOC MAJOR PROJECT/CORRIDOR STUDIES	DCR/Location Studies	STP	\$3,000	\$2,829	\$168
2013	999			SW	10913	D	TOC PASSING LANE	Design passing lanes	STP	\$700	\$660	\$39
2013	999			SW	11013	С	TOC PASSING LANE	Construct passing lanes	STP	\$4,000	\$3,772	\$224
2013	999			PM	16013	L	PAG REGIONWIDE	Scoping Pool (Preliminary studies)	PAG 2.6%	\$200		
2013	999			SW	70013	D	ENGINEERING TECHNICAL GROUP - STATEWIDE	Construction Preparation: Technical Engineering Group	STATE/FA	\$1,300		
2013	999			SW	70113	D	ROADWAY GROUP - STATEWIDE	Construction Preparation: Roadway Group	STATE/FA	\$7,000		
2013	999			SW	70213	D	TRAFFIC GROUP - STATEWIDE	Construction Preparation: Traffic Group	STATE/FA	\$2,800		

CFY	RT	-	BMP	СО	ltem No	TRACS	LOCATION	Type Of Work	FUNDS	COST (\$000)	FED (\$000)	MATCH (\$000)
2013	999			SW	70313	G	MATERIALS GROUP - STATEWIDE	Construction Preparation: Materials Group	STATE/FA	\$3,000		
2013	999			SW	70413	D	PROJECT MANAGEMENT - STATEWIDE	Construction Preparation: Statewide Project Management	STATE/FA	\$2,000		
2013	999			SW	70513	D	STATEWIDE - ENGINEERING DEVELOPMENT	Design Contract modifications (ECS)	STATE/FA	\$4,000		
2013	999			SW	70713	D	ITD - STATEWIDE	Statewide Engineering Development	STATE/FA	\$2,000		
2013	999			SW	70813	U	UTILITY GROUP - STATEWIDE	Utility Location Services	STATE/FA	\$2,000		
2013	999			SW	70913	X	HAZARDOUS MATERIAL - STATEWIDE	Hazardous Material Removal	STATE/FA	\$100		
2013	999			SW	71013	R	R/W ACQUISITION & APPRAISAL - STATEWIDE	R/W Acquisition & Appraisal	STATE/FA	\$2,000		
2013	999			SW	71113	R	R/W PLANS - STATEWIDE	R/W Plans & Titles Preparation	STATE/FA	\$5,000		
2013	999			SW	71213	С	TRAFFIC ENGINEERING - STATEWIDE	Traffic Signals	STATE/FA	\$2,500		
2013	999			SW	71313	С	SIGNAL WAREHOUSE - STATEWIDE	Signal warehouse & RPMS	STATE/FA	\$3,300		
2013	999			SW	71413	С	BRIDGE INSPECTION & REPAIRS - STATEWIDE	Fund provides for bridge inspection program, by both in-house staff & consultants, for emergency bridge repairs & upgrading	STATE/FA	\$5,000		
2013	999			SW	71513	С	BRIDGE, SCOUR - STATEWIDE	Bridge Scour Protection	STATE/FA	\$3,000		
2013	999			SW	71613	X	TRANSPORTATION ENHANCEMENT IMPROVEMENTS - STATEWIDE	Scenic Roads Program	STATE/FA	\$100		
2013	999			SW	71913	D	ENVIRONMENTAL - ARCHAEOLOGICAL	Archaeological Studies (Major Projects)	STATE/FA	\$3,000		
2013	999			SW	72013	U	UTILITY RELOCATION - STATEWIDE	Utility Relocation Agreement: Relocation of utilities with prior rights, as required by ADOT construction	STATE/FA	\$1,000		
2013	999			SW	72113	С	EMERGENCY PROJECTS - STATEWIDE	Contract Repair	STATE/FA	\$1,100		
2013	999			SW	72213	X	TRANSPORTATION ENHANCEMENT IMPROVEMENTS - STATEWIDE	Contingency	TEA	\$319	\$301	\$18
2013	999			SW	72313	С	CONTINGENCY - STATEWIDE	Program Cost Adjustments	STATE/FA	\$5,000		
2013	999			SW	72513	С	PAVEMENT PRESERVATION - STATEWIDE	Pavement Preservation	STATE/FA	\$135,000		
2013	999			SW	72813	С	HIGHWAY SAFETY IMPROVEMENT PROGRAM	Safety	HSIP	\$17,140		
2013	999			SW	72913	Р	PLANNING RESEARCH - STATEWIDE	State Planning Research	SPR	\$7,547		
2013	999			SW	73013	Х	CIVIL RIGHTS OFFICE	Supportive Services, DBE & OJT Programs	DBE	\$320		
2013	999			SW	73113	Х	PUBLIC INFORMATION - STATEWIDE	Public Information	STATE/FA	\$4,000		
2013	999			SW	73313	С	DISTRICT MINOR PROJECTS	Construct district minor projects	STATE/FA	\$28,000		
2013	999			SW	73413	D/C	STATEWIDE - REST AREA REHABILITATION	Emergency Repairs	STATE/FA	\$500		
2013	999			SW	73513	L	SCOPING - STATEWIDE	Major Project Scoping	STATE/FA	\$2,000		

CFY	RT	-	BMP	СО	ltem No	TRACS	LOCATION	Type Of Work	FUNDS	COST (\$000)	FED (\$000)	MATCH (\$000)
2013	999			SW	73913	Х	OUTDOOR ADVERTISING CONTROL	Outdoor Advertising Control	STATE/FA	\$300		
2013	999			SW	74313	С	POE - STATEWIDE	Operational Support / Capital Purchases	STATE/FA	\$1,500		
2013	999			SW	74413	D	STATEWIDE - DISTRICT MINOR PROJECTS	Design	STATE/FA	\$2,500		
2013	999			SW	74513	Х	PRIVITIZATION - STATEWIDE	Privatization/alternative funding	STATE/FA	\$300		
2013	999			SW	74613	D	TRANSPORTATION ENHANCEMENT IMPROVEMENTS - STATEWIDE	Design	TEA	\$637	\$601	\$36
2013	999			SW	74813	С	MINOR PAVEMENT PRESERVATION - STATEWIDE	Construct Minor Pavement Preservation	STATE/FA	\$5,000		
2013	999			SW	75013	С	TRANSPORTATION ENHANCEMENT IMPROVEMENTS - STATEWIDE	Projects of Opportunity	TEA	\$1,500	\$1,415	\$84
2013	999			SW	75213	Х	RISK MANAGEMENT - STATEWIDE	Risk Management Indemnification	STATE/FA	\$2,500		
2013	999			SW	75313	С	TRANSPORTATION ENHANCEMENT IMPROVEMENTS - STATEWIDE	Construction	TEA	\$5,419	\$5,110	\$303
2013	999			SW	75413	Х	TRANSIT - STATEWIDE	Public Transit - Section 5310 Elderly & Disabled	STP	\$1,500	\$1,415	\$84
2013	999			SW	75513	С	PARTNERING - STATEWIDE	Partnering Support	STATE	\$200		
2013	999			SW	75613	D	BRIDGE, DESIGN - STATEWIDE	Bridge (Design-consultant)	STATE/FA	\$1,000		
2013	999			SW	75713	Х	STATEWIDE - LEGISLATIVE SERVICES	Professional & outside services	STATE	\$200		
2013	999			SW	75813	Х	TRANSIT - STATEWIDE	Public Transit - Section 5311 / Urban	STP	\$5,000	\$4,715	\$280
2013	999			SW	76213	С	BRIDGE REPLACEMENT & REHABILITATION - STATEWIDE	Bridge Replacement & rehabilitation	BR	\$10,519	\$8,415	\$2,104
2013	999			SW	76513	С	FEDERAL AGENCY SUPPORT - STATEWIDE	Resource Agency Supplemental Support	STATE/FA	\$1,000		
2013	999			SW	76613	D/C	RURAL ITS - STATEWIDE	Design/Construct	STATE/FA	\$0		
2013	999			SW	76713	Х	TRAINING, NHI - STATEWIDE	National Hwy Institute Technical Training	STP	\$286	\$270	\$16
2013	999			SW	76813	Х	TRAINING, ITD TECHNICAL - STATEWIDE	Training	STATE	\$600		
2013	999			SW	77013	D/C	STATEWIDE - SLOPE MANAGEMENT	Design/Construct	STATE/FA	\$4,000		
2013	999			SW	77313	С	PREVENTATIVE PAVEMENT PRESERVATION - STATEWIDE	Preventative Pavement Preservation	STATE/FA	\$12,000		
2013	999			SW	77413	Х	PRIMAVERA SUPPORT - STATEWIDE	Primavera Support	STATE	\$300		
2013	999			SW	77613	D	STATEWIDE - ENVIRONMENTAL	On-call Consultants	STATE/FA	\$4,545		
2013	999			SW	77713	D	STATEWIDE - ENVIRONMENTAL	Support Services	STATE/FA	\$1,200		
2013	999			SW	77813	Р	STATEWIDE - MATCH FOR FEDERAL FUNDS	SPR Part I, SPR Part II, STP	STATE	\$500		
2013	999			SW	77913	R	RIGHT OF WAY CONTINGENCY - STATEWIDE	Right of Way Acquisitions	STATE/FA	\$4,500		
2013	999			SW	78013	R	RIGHT OF WAY - STATEWIDE	Access Management	STATE/FA	\$2,500		
2013	999			SW	78313	С	SIGN REHABILITATION - STATEWIDE	Sign Rehabilitation	STATE/FA	\$4,000		

STATE HIGHWAY PROJECTS,	, FY 2010 – 2013
-------------------------	------------------

CFY	RT	-	BMP	СО	ltem No	TRACS	LOCATION	Type Of Work	FUNDS	COST (\$000)	FED (\$000)	MATCH (\$000)
2013	999			SW	78413	С	STATE PARKS - STATEWIDE	State Parks Program	STATE	\$1,000		
2013	999			SW	78513	Х	FEDERAL TAX EVASION PROGRAM	Dyed Fuel Enforcement	STP	\$375	\$354	\$21
2013	999			SW	78613	H3940XXX	STATEWIDE - RECREATIONAL TRAILS PROGRAM	Recreational Trails Program	NRT	\$1,286		
2013	999			SW	78613	H3940XXX	STATEWIDE - RECREATIONAL TRAILS PROGRAM	Recreational Trails Program - State Park Match	GVT	\$322		
2013	999			SW	78813	D/C	STATEWIDE - RURAL ITS	Preservation	STATE/FA	\$1,250		
2013	999			SW	78913	С	DECK REPLACEMENT - STATEWIDE	Bridge deck rehabilitation	STATE/FA	\$4,500		
2013	999			SW	79113	С	STATEWIDE - REST AREA PRESERVATION	Rest Area Preservation	STATE/FA	\$2,500		
2013	999			SW	79213		ROADSIDE FACILITIES SUPPORT	Operational Support	STATE	\$300		
2013	999			SW	79313	С	PORTS OF ENTRY	Port of Entry Rehabilitation	STATE/FA	\$4,500		
2013	999			SW	79413	С	SAFE ROUTES TO SCHOOL PROGRAM	Safe Routes to School	SRS	\$2,500		
2013	999			SW	79513	D	STORM WATER PROTECTION PLAN	Storm Water Protection	STATE/FA	\$1,000		
								SUMMARY TOTAL	FOR FY 2013	\$541,574	\$206,461	\$13,865
								GR	AND TOTAL	\$2,014,395	\$625,462	\$45,312

All projects are subject to ICAP (Indirect Cost Allocation Plan) at the current rate of 5.19%, subject to change July 1, 2010.

Studies Underway

(Previously programmed studies that are currently being scoped)

Studies Underway

Route	BMP	County	TRACS	District	Rpt	ADOT Project Location	Type Of Work	Completion Year
10	147.4	MA	H545401L	E	DCR	I-10, SR 51 - SANTAN FREEWAY	Design Concept Report/Environmental Impact Statement	2011
10	162	MA	H717401L	E	DCR	SR 202L TO - JCT I 8	Design Concept Report/Environmental Assessment	2012
10	199	PN	H677301L	Т	DCR	JCT I-8 TO TANGERINE RD	Design Concept Report/Environmental Assessment	2010
10	240	PM	H796001L	Т	DCR	Tangerine Rd. to Ina Rd.	Design Concept Report/Environmental Assessment	2012
10	247	PM	H758301L	Т	DCR	Ina Rd. to Ruthrauff	Design Concept Report/Environmental Assessment	2011
17	244	YV	H680001L	Р	LDCR	BLACK CANYON CITY TO JCT SR 69	Design Concept Report/Environmental Assessment	2010
17	298	Y۷	H696001L	F	DCR	I-17, JCT SR 179 TO I-40	Design Concept Report/Environmental Assessment	2010
40	48	MO	H732301L	K	FR	I-40/US 93 WEST KINGMAN TI	Feasibility Report and Environmental Overview	Completed
40	184	CN	H758601L	F	DCR	WEST OF BELLEMONT TI - EAST WINONA TI	Design Concept Report/Environmental Studies	2012
60	198.41	MA	H700401L	E	LDCR	SUPERSTITION FREEWAY TO FLORENCE JUNCTION	Design Concept Report/Environmental Assessment	2010
60	230	GI	H716201L	G	LDCR	SUPERIOR TO GLOBE	Design Concept Report/Environmental Impact Statement	2012
74	0	MA	H724801L	Р	FR	SR 74, US 60 (GRAND AVE) TO 303L (ESTRELLA)	Feasibility Report/Environmental Overview	2010
85	120	MA	H640701L	Y	LDCR	SR 85 AT GILA BEND	Design Concept Report/Environmental Assessment	2010
86	156.88	PM	H680601L	Т	DCR	SR 86, SANDARIO ROAD TO KINNEY ROAD	Design Concept Report/Environmental Assessment	2010
93	193.5	YV	H673101L	Р	DCR	SR 89 TO WICKENBURG INTERIM BYPASS	Design Concept Report/Environmental Assessment	2010
95	42	YU	H702201L	Y	DCR	US 95 MP 42-CIBOLA LAKE RD	Design Concept Report/Environmental Assessment	2010
95	175	MO	H716301L	K	CLR	SR 95 REALIGNMENT, LAKE HAVASU AREA	Corridor Location Study	Completed
95	200	MO	H680101L	K	LDCR	REALIGNMENT I-40 TO SR 68	Location/Design Concept Report/Environmental Impact Statement	2012
191	104	GH	H695401L	S	DCR	SR 266 TO US 70	Design Concept Report/Environmental Assessment	2011
195	21	YU	H704301L	Y	DCR	ASH EXTENSION TO I-8	Design Concept Report/Environmental Assessment	2011
260	310	NA	H725401L	G	DCR	OVERGAARD TO US 60	Design Concept Report/Environmental Studies	2011
264	452.2	AP	H707001L	Н	DCR	KINLICHEE TO SUMMIT	Feasibility Report/Environmental Overview	2009
347	182	MA	H759001L	М	DCR	Pinal County Line to I-10		
802		PN	H723601L	E	DCR	Pinal County Segment	Design Concept Report/Environmental Assessment	
999		PN	H745401L	E	L/DCR	North South Corridor Study	Design Concept Report/Environmental Impact Statement	2013

Pavement Preservation Projects, Scoping Estimates Underway

Pavement Preservation Projects, Scoping Estimates Underway

ROUTE	BMP	TRACS	LOCATION	тоw	LENG
8	0	H779301C	STATE LINE TO FORTUNA	R&R (5" TL, 3" PL) & AR ACFC	13.7
10		H785501C		RR(5"TL; 3"PL)+FR	
10			KINO PARKWAY-VALENCIA RD (EB & WB)	PCCP repairs & R&R 1" FR	5.5
10			HOUGHTON RD-MOUNTAIN VIEW TI (EB & WB)	R&R AC (5" TL & 3" PL) & FR	5.5
17			MIDDLE VERDE TI TO SR 179 TI	R&R AC (5" TL & 3" PL) & FR	7.5
17			SEDONA TI - STONEMAN LAKE TI (NB)	RR(5"TL; 3"PL)+ FR	
17			YAVAPAI CO LN - MUNDS PARK (SB)	R&R, AR-ACFC	11.4
40			WEIGH STA. TO ASHFORK (WB)	RR(5"TL; 3"PL)+FR	
			BUFFALO RANGE TI - TWO GUŃS TI	RR(5"TL; 3"PL)+ FR FW	
			PERKINS VALLEY-HOLBROOK (EB & WB)	R&R AC (3" TL & 2" PL) & FR	7.5
40	303.1	H785901C	APACHE CO. LINE - PETRIFIED FOREST NATL PK	RR(5"TL; 3"PL)+ FR FW	
40	311.6	H757301C	PETRIFIED FOREST NATIONAL PARK-PINTA TI (EB & WB)	R&R AC (5" TL & 4" PL) & 2" AC & FR	8.9
60	117.8	H776601C	SAN DOMINGO WASH - WHITMANN	R&R, AR-ACFC	10.9
60	155.2	H765501C	47TH AVE-57TH AVE (EB & WB)	R&R 3.5" AC & FR	1.9
60	200	H786501C	END OF FRWY - DISTRICT BOUNDRY	2"AC + FR	
66	57	H766101C	SR 66, AIRWAY AVENUE TO MOHAVE AIRPORT DRIVE (MP 57.12 TO MP 61.90)	2" AC Overlay	5.5
69	278.8	H766001C	HUMBOLDT-JCT SR 169 (NB & SB)	R&R 3" AC (TL) & FR full width	2.2
70			POINT OF PINES	R&R 3" + AR-ACFC	
74	0	H786001C	JCT 60 - PICACHO WASH TRAIL	RR 3"AC + FR	
77	87.8	H757901C	PIMA/PINAL CL-ORACLE JCT (NB & SB)	SB; R&R 2.5" AC (TL) & full width FR, NB; R&R FR	3.6
77	352	H766801C	SITGREAVES NF BNDY-TAYLOR CL (NB & SB)	R&R 3" AC & FR	5
77	357	H766701C	BRIDGE-TAYLOR CL	R&R 3" AC & FR	5
77	395.2	H765701C	JCT I-40 - NN BNDRY (NB & SB)	3" AC & Chip Seal	13.7
87	346	H765601C	MP 346 TO MP 364	R&R 3" AC & FR	18
87			MP364 - MP368	2.5"AC + SC	
89	510	H786601C	GRAY SPOT WASH - NORTH RED HILL	3"AC + FR	
95	95 54 H751001C CASTLE DOME-LAPAZ CL (NB & SB) 3			3" AC & 1/2" AR-ACFC	9
191			RR 2"AC + 3"AC +FR		
191			CHINLE NORTH	2.5"AC + SC	_
238			91ST AVENUE - JCT SR-347	RR3"AC+FR	_
260			MCNARY - SUNRISE TURNOFF	RR 3"AC + FR	_
264	459	H786301C	CROSS CANYON - SUMMIT	2"AC + FR	

Scoped Pavement Preservation Projects in the Programming Pool

ROUTE	BMP	TRACS	LOCATION	ТОЖ	LENG
10	384	H779501C	SAN SIMON TO STATE LINE	RR 5" AC (TL) & FR full width	7.23
17	305	H754701C	STONEMAN-COCONINO CO LINE (NB)	R&R 3" AC & FR	6.6
40	0	H766301C	CA BORDER-MP 2 (EB & WB)	R&R AC (5" TL & 3" PL) & FR	2
40	73.38	H682401C	PEACOCK WASH-SILVER SPRINGS RD TI (EB)	RR 5" TL & 3" PL & 2" AC & ARFC	6
40	132	H729501C	SELIGMAN - PINEVETA, EB	RR (5" TL & 3" PL) & 2" AC & ARFC	7.05
40	217.9	H754801C	COCONINO NF BNDRY-BUFFALO RANGE (EB &	R&R 3" AC & FR	6.81
			WB)		
60	388.6	H766901C	JCT 180 SPRINGERVILLE-SL (EB & WB)	R&R 2" AC & FR	13.4
73	342.3	H657801C	WHITERIVER - COAL MINE CANYON	2" AC & ARFC	8.3
89	283.4	H658301C	PEEPLES VALLEY YARD - WILHOIT	Spot 3" RR & ARFC	11.6
89	370.8	H756001C	WEST SEDONA (NB & SB)	R&R 2.5" AC	3.2
95	96	H749501C	CRYSTAL HILL RD-JCT I-10 (NB & SB)	3" AC & 1/2" AR-ACFC	8
180	338.4	H752001C	BEAVER DAM-RANCH (EB & WB)	3" CIPR & FR	8.6
191	159.9	H766501C	OLD SAFFORD RD-HILL ST (NB & SB)	Mill 5/8" & FR	3.75
191	344.6	H589501C	WITCH WELL - SANDERS	1/2" AR-ACFC Overlay	23.9

Maintenance Expenditures

MAINTENANCE EXPENDITURES, CURRENT AND PROJECTED

District	FY 09	Projected FY 10
Statewide Support	\$22,455,727	\$20,210,154
Flagstaff	\$14,193,777	\$12,774,400
Globe	\$9,473,356	\$8,526,021
Holbrook	\$8,338,768	\$7,504,891
Kingman	\$5,688,301	\$5,119,471
Phoenix	\$39,132,785	\$35,219,506
Prescott	\$12,266,931	\$11,040,238
Safford	\$7,449,179	\$6,704,261
Tucson	\$13,387,538	\$12,048,784
Yuma	\$6,196,141	\$5,576,527
Total	\$138,582,502	\$124,724,252

FY 10 Projections assume a 10% reduction from FY 09

PUBLIC HEARINGS/MEETINGS

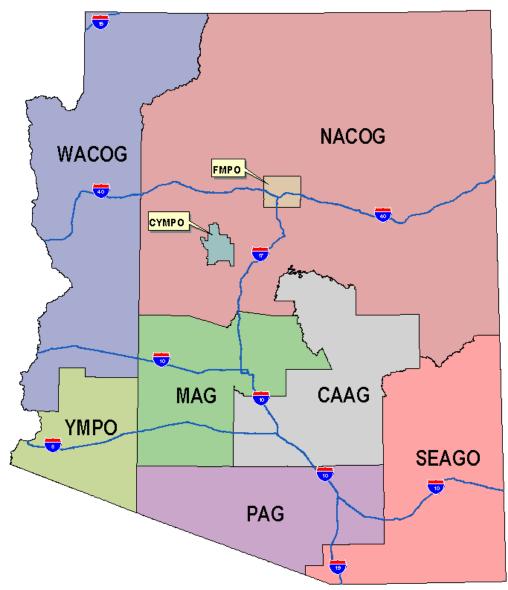
PUBLIC HEARINGS/MEETINGS

ORGANIZATION	DATE	TYPE OF MEETING	LOCATION
ADOT	May 8, 2009	Public Hearing	Phoenix, AZ.
	May 15, 2009	Public Hearing	Flagstaff, AZ.
	June 5, 2009	Public Hearing	Tucson, AZ.
CAAG	November 5, 2009	Transportation Technical Advisory Committee	Superior, AZ.
	November 6, 2009	Management Committee	Superior, AZ
	November 18, 2009	Regional Council Meeting	Superior, AZ.
MAG		See MAG TIP	
NACOG	August 5, 2009	Technical Subcommittee	Flagstaff, AZ.
	August 27, 2009	Regional Council (approved TIP)	Flagstaff, AZ.
PAG		See PAG TIP	
SEAGO	May 1, 2009	Administrative Council	Benson, AZ.
	May 21, 2009	Transportation Advisory Committee	Benson, AZ.
	May 30, 2009	Executive Board (approved TIP)	Clifton, AZ.
WACOG	June 15, 2009	Executive Board (approved TIP)	Parker, AZ.
YMPO	May 12, 2008	Technical Advisory Committee	Yuma, AZ.
	June 9, 2008	Technical Advisory Committee	Yuma, AZ.
	July 31, 2008	Executive Board (approved amended TIP)	Yuma, AZ.
FMPO		Technical Advisory Committee	Flagstaff, AZ.
		Executive Board	Flagstaff, AZ.
		Technical Advisory Committee	Flagstaff, AZ.
	June 24, 2009	Executive Board (Approved TIP)	Flagstaff, AZ.
СҮМРО	Various	Public Review Postings at Various Locations	Prescott, AZ.
	June 4, 2009	Technical Advisory Committee	Prescott, AZ.
	June 17, 2009	Executive Board (Approved TIP)	Prescott, AZ.

COUNCILS OF GOVERNMENT AND METROPOLITAN PLANNING ORGANIZATIONS

COG AND MPO CONTACTS

CAAG	MAG	SEAGO
CENTRAL ARIZONA ASSOCIATION OF	MAG MARICOPA ASSOCIATION OF	SEAGO SOUTHEASTERN ARIZONA
GOVERNMENTS	GOVERNMENTS	GOVERNMENTS ORGANIZATION
http://www.caagcentral.org/	http://www.mag.maricopa.gov/	http://www.seago.org/
MAXINE BROWN	DENNIS W. SMITH	RANDY HEISS
EXECUTIVE DIRECTOR	EXECUTIVE DIRECTOR	EXECUTIVE DIRECTOR
1075 SOUTH IDAHO RD., SUITE 300	302 NORTH 1 ST AVENUE, SUITE 300	118 ARIZONA STREET
APACHE JUNCTION, AZ 85219-6496	PHOENIX, AZ 85003	BISBEE, ARIZONA 85603
email: mleather@ccagcentral.org	email: <u>eanderson@mag.maricopa.gov</u>	email: <u>rheiss@seago.org</u>
СҮМРО	NACOG	WACOG
CENTRAL YAVAPAI METROPOLITAN	NORTHERN ARIZONA COUNCIL OF	WESTERN ARIZONA COUNCIL OF
PLANNING ORGANIZATION	GOVERNMENTS	GOVERNMENTS
http://www.cympo.com/	http://www.nacog.org/	http://www.wacog.com/
CHRIS BRIDGES	KENNETH SWEET	BRIAN BABIARS
INTERIUM PROGRAM ADMINISTRATOR	EXECUTIVE DIRECTOR	EXECUTIVE DIRECTOR
7501 EAST CIVIC CIRCLE	119 EAST ASPEN	224 SOUTH 3 RD AVENUE
PRESCOTT VALLEY, AZ 86314	FLAGSTAFF, AZ 86001-5296	YUMA, AZ 85364
email: <u>Christopher.Bridges@co.yavapai.az.us</u>	email: <u>ksweet@nacog.org</u>	email:
FMPO	PAG	УМРО
FLAGSTAFF METROPOLITAN PLANNING	PIMA ASSOCIATION OF	YUMA METROPOLITAN PLANNING
ORGANIZATION	GOVERNMENTS	ORGANIZATION
http://www.flagstaffmpo.org/	http://www.pagnet.org/	http://www.ympo.org
DAVE WESSEL	GARY G. HAYES	CHARLENE FITZGERALD
MANAGER	EXECUTIVE DIRECTOR	EXECUTIVE DIRECTOR
211 WEST ASPEN	177 NORTH CHURCH AVENUE	502 S. ORANGE AVENUE
FLAGSTAFF, AZ 86001	TUCSON, AZ 85701-1127	YUMA, AZ 85364
email: <u>dwessel@flagstaffaz.gov</u>	email: <u>ghayes@pagnet.org</u>	email: <u>cfitzgerald@ympo.org</u>



CAAG

CENTRAL ARIZONA ASSOCIATION OF GOVERNMENTS

CYMPO

CENTRAL YAVAPAI METROPOLITAN PLANNING ORGANIZATION

FMPO

FLAGSTAFF METROPOLITAN PLANNING ORGANIZATION

MAG

MARICOPA ASSOCIATION OF GOVERNMENTS

NACOG

NORTHERN ARIZONA COUNCIL OF GOVERNMENTS

PAG

PIMA ASSOCIATION OF GOVERNMENTS

SEAGO

SOUTHEASTERN ARIZONA GOVERNMENTS ORGANIZATION

WACOG

WESTERN ARIZONA COUNCIL OF GOVERNMENTS

YMPO

YUMA METROPOLITAN PLANNING ORGANIZATION

CENTRAL ARIZONA ASSOCIATION OF GOVERNMENTS (CAAG)

Year	Sponsor	Project Name and Location	Length	Project Type	Functional Classification	Lanes Before	Lanes After	Fed Aid Type	Federal Funds	Local Match	TOTAL
2010	Miami	Adonis Ave - Adonis to Main		Design	Urban Collector	N/A	N/A	STP-HURF	\$54,925	\$2,700	\$57,625
		St						Exchange			
2010	Miami	Adonis Ave - Adonis to Main		Reconstruction	Urban Collector	2	2	STP-HURF	\$255,000	\$15,300	\$270,300
		St						Exchange			
2010	Coolidge	Coolidge Ave - Arizona Blvd to 1st Street	0.5 Mi	Construction	Urban Minor Arterial	2	4	STP	\$1,000,000	\$57,000	\$1,057,000
2010	Pinal County	Hunt Hwy -		Construction	Rural Major Collector	2	4	STP	\$1,000,000	\$57,000	\$1,057,000
		CAAG's Planning Initiative	N/A	Planning	N/A	N/A	N/A	STP	\$387,000		
2010	Private Developer	TI - I-10 at Val Vista	N/A	Construction	N/A	N/A	N/A	N/A	N/A	N/A	N/A
2010	Eloy	Sunshine Blvd		Reconstruction	Principle Arterial	4	4	N/A	N/A	\$3,000,000	\$3,000,000
2010	Pinal County	Ironwood/Gantzel Rd.		Reconstruction	Principle Arterial	4	4	N/A	N/A		
2010	Queen Creek	Gateway Transit Facility		Construction	N/A	N/A	N/A	N/A	\$0	\$5,200,000	\$5,200,000
2010	CAAG	Regional Traffic Counting	N/A	N/A	N/A	N/A	N/A	STP-HURF Exchange	\$50,000		\$50,000
2010	CAAG	Technology Transfer	N/A	N/A	N/A	N/A	N/A	STP-HURF Exchange	\$10,000		\$10,000
								Sub Total	\$2,756,925	\$8,332,000	\$10,701,925
2011	Pinal County	Mountain View Rd	[Design	Rural Major	N/A	N/A	STP-HURF	\$52,875	+-,,	\$52,875
-					Collector			Exchange	·· /· ·		*- ,
2011	Pinal County	Mountain View Rd		New Construction	Rural Major Collector	N/A	2	STP-HURF Exchange	\$312,831	\$19,125	\$331,956
2011	Globe	Broad Street - Phase II - Walliman Rd to Beer Tree Crossing	0.25 Mi	Design	Urban Collector	N/A	N/A	STP-HŬRF Exchange	\$73,233	\$45,000	\$118,233
2011	Globe	Broad Street - Phase II - Walliman Rd to Beer Tree Crossing	0.25 Mi	Construction	Urban Collector	N/A	2	STP-HURF Exchange	\$340,000	\$255,000	\$595,000
2011	Gila County	Fossil Creek Rd - Phase II - Phase I to 0.9 Mi North	0.9 Mi	Reconstruction	Rural Minor Collector	2	2	STP-HURF Exchange	\$610,275	\$125,000	\$735,275
2011	CAAG	Regional Traffic Counting	N/A	N/A	N/A	N/A	N/A	STP-HURF Exchange	\$50,000		\$50,000
2011	CAAG	Technology Transfer	N/A	N/A	N/A	N/A	N/A	STP-HURF Exchange	\$10,000		\$10,000
		L						Sub Total	\$1,449,214	\$444,125	\$1,893,339
2012	Pinal County	Maricopa-Casa Grande Hwy - Russell Rd to Santa Rosa Br	7.9 Mi	Reconstruction	Urban Collector	2	2	STP-HURF Exchange	\$668,079	\$34,397	\$702,476
2012	Gila County	Ice House Canyon Rd - Jess Hayes Rd to Kellner Canyon Rd	1.8 Mi	Reconstruction	Urban Collector	2	2	STP-HURF Exchange	\$610,275	\$125,000	\$735,275
2012	CAAG	Regional Traffic Counting	N/A	N/A	N/A	N/A	N/A	STP-HURF Exchange	\$50,000		\$50,000
2012	CAAG	Technology Transfer	N/A	N/A	N/A	N/A	N/A	STP-HURF Exchange	\$10,000		\$10,000
		1	L	1	1		1	Sub Total	\$1,338,354	\$159,397	\$1,497,751

Year	Sponsor	Project Name and Location	Length	Project Type	Functional Classification	Lanes Before	Lanes After	Fed Aid Type	Federal Funds	Local Match	TOTAL
2013	Pinal County	Hunt Hwy - Attaway Rd intersection	N/A	Reconstruction	Rural Major Collector	2	2	STP-HURF Exchange	\$523,175	\$27,360	\$550,535
2013	Apache Jundtion	Box Culvert at Palm Wash	N/A	Contruction	N/A	N/A	N/A	STP-HURF Exchange	\$366,164	\$100,000	\$466,164
2013	Casa Grande	Thornton Rd .5 Mi. S. of Peters Rd to SR-84	1 Mi	Reconstruction	Urban Collector	2	2	STP-HURF Exchange	\$573,657		\$573,657
2013	Florence	Roundabout - SR-287 to SR-79B	N/A	Reconstruction	Urban Arterial	1	2	STP-HURF Exchange	\$603,343	\$125,000	\$728,343
2013	CAAG	Regional Traffic Counting	N/A	N/A	N/A	N/A	N/A	STP-HURF Exchange	\$50,000		\$50,000
2013	CAAG	Technology Transfer	N/A	N/A	N/A	N/A	N/A	STP-HURF Exchange	\$10,000		\$10,000
								Sub Total	\$2,126,339	\$252,360	\$2,378,699

ear	Sponsor	Project Name and Location	Length	Project Type	Functional Classification	Lanes Before	Lanes After	Fed Aid Type	Federal Funds	Local Match	TOTAL
		CA	AG E	BRIDGE R	EPLACE	MEN [.]	T PR	OGRAM			
	Coolidge	Christensen Rd Bridge - 1.25 Mi N. of Kenilworth		Replacement					\$440,000	\$60,000	\$500,0
	Pinal County	Kelvin Bridge - 1 Mi S. of SR77		Replacement					\$1,310,000	\$327,000	\$1,637,0
	Gila County	Ice House Canyon Bridge - Sixshooter Canyon/Jess Hayes		Replacement					\$1,000,000	\$250,000	\$1,250,0
								Sub Total	\$2,750,000	\$637,000	\$3,387,0
		CAAG	HAZA	ARD ELIM	NATION	/ SA	FET	Y PROGR	AM		
	Gila County	Jess Hayes Rd		Alignment/widening					\$500,000	\$125,000	\$625,0
	San Carlos Apache Tribe	Indian Rt 6		Alignment/signage					\$500,000	\$125,000	\$625,0
								Sub Total	\$1,000,000	\$250,000	\$1,250,0
		CAAG TE	RANS	SPORTATI	ON ENH/	ANCI	EME	NT PROG	RAM		
	Florence	Main Street Revitalization - Ruggles St to Butte Ave		Landscaping/Ped Fac					\$500,000	\$28,500	\$528,5
	Globe	Railroad Depot - Phase I & II - Globe Historic District		Rehibilitation Hist Bldg					\$309,827	\$18,180	\$328,0
	Globe	Gateway Enhancement - Phase II - US 60/70 and Oak/Hill St		Landscaping/Ped Fac					\$245,000	\$15,000	\$260,0
	Pinal County	Shared Use Pathway - Kings Ranch Rd - Phase II		Pedestrian Facilities					\$457,068	\$29,576	\$486,6
	Gila County	Pedestrian Sidewalks - Main street		Pedestrian Facilities					\$491,460	\$30,192	\$521,6
								Sub Total	\$2,003,355	\$121,448	\$2,124,8

		-					-	-			
ar Spon		t Name and ocation	Length	Project Type	Functional Classification	Lanes Before	Lanes After	Fed Aid Type	Federal Funds	Local Match	TOTAL
		CAA	G HI	GH PRIOF	RITY PRO	JEC ⁻	TS P	ROGRAN	1		
Casa G	ande Pinal Ave/M Commercia			Construction					\$800,000	\$200,000	\$1,000,000
Gila Cor Copper Corridor Coalition	unty Tonto Cree Ore Cart Tr various loca	k Bridge ail - SR 77		Construction Construction					\$2,960,000 \$400,000	\$178,918 \$100,000	\$3,138,918 \$500,000
								Sub Total	\$4,160,000	\$478,918	\$4,638,918
	CAAG A	MERIC	AN RI	ECOVERY	AND RE	INVE	STN	IENT ACT		GRAM	
Superio Apache									\$685,000 \$836,987	\$1,133,013	\$685,000 \$1,970,000
Gila Co		Bridge and							\$1,736,986	\$63,014	\$1,800,000
								Sub Total	\$3,258,973	\$1,196,027	\$4,455,000
	PU	BLIC L	AND	S HIGHWA	AYS DISC	RET	IONA	ARY PRO	GRAM		
Gila Co	unty FS 512 (Yo	ung Road)		Reconstruction					\$674,080		\$674,080
								Sub Total	\$674,080		\$674,080
								Summary Total	\$28,477,539	\$14,115,488	\$42,593,027

CENTRAL YAVAPAI METROPOLITAN PLANNING ORGANIZATION (CYMPO)

CYMPO METROPOLITAN TRANSPORTATION IMPROVEMENT PROGRAM

DRAFT FINAL MTIP Fiscal Years 2010-2014 for Federal and State Funded Projects

					-	4 for Federal an						<u> </u>		
ITEM		PROJECT	BEGINNING	LENGTH		Functional		NES	FED AID	FED/STAT		MPO	LOCAL	TOTAL
NUMBER	SPONSOR	LOCATION	MILEPOST	MILES	TYPE WORK	Classification	BEFOR	E/AFTER	TYPE	FUNDIN	G FUN	DING	MATCH	COST
		FISCAL YEAR 2010	_											
	City of Prescott	SR 89A/Side Road (Granite Dells) T. I.			Construct T.I.	Urban Other Freeway				\$ 1,377		\$		\$ 21,600,00
2	Prescott Valley / ADOT	SR 69 MUP (Phase II) Glassford Hill to Starlight		3000 LF	Multi-Use Path				TE),528	\$		\$ 892,00
3	Prescott Valley / ADOT	SR 69 MUP (Phase III) Starlight to Great Western		3700 LF	Multi-Use Path				TE	\$ 903	3,347	\$	114,603	\$ 1,017,95
4	ADOT / Prescott Valley	SR 89A/Viewpoint T.I.	323.4	0.25	T.I. Design				STP		\$ 7	700,000		\$ 700,00
5	ADOT	Sundog RD & Bridge	313.8		Turn-back	Urban Collector			State	\$ 1,400				\$ 1,400,00
6	ADOT	SR 89 White Spar Rd Bikeway (Phase I)	309.86	0.44	Bikeway/Walkway				TE		5,000			\$ 905,00
7	YPIT	SR89/89 Connector	1	1 Mi	New Alignment				BIA	\$ 1,300	0,000	\$	2,500,000	\$ 3,800,00
8	Prescott Valley/ADOT	Glassford Hill SR89 to Long Look Dr		2.00	Overlay				ARRA**	\$ 1,574	,160			\$ 1,574,10
9	Prescott Valley / ADOT	Bison Lane Multi-Use Path		5100 LF	Multi-Use Path				ARRA TE	\$ 675	5,000	S	-	\$ 675,00
	•	•	•		•	•			FY 10 Totals	\$ 8,891	,385 \$ 7	700,000 \$	22,972,725	\$ 32,564,11
		FISCAL YEAR 2011												
10	ADOT / Prescott Valley	SR 89A/Viewpoint Traffic Interchange*	323.4	0.25	Construct T.I.				STP	\$ 7,000	000 5 6	88,675		\$ 7,688,67
11	/ worr / resources			0.20										.,,.
12														
12									FY 11 Totals	\$ 7,000	.000 S (88,675 \$	-	\$ 7,688.6
		FISCAL YEAR 2012								+ .,				
13	Descer# Velley / ADOT	PV Pipeline (Phase I) Lakeshore Dr to Manley	1	5800 LF	Multi-Use Pathway		1	1	TE	Le 500	.000		179,650	\$ 679.6
	Prescott Valley / ADOT											3		
14	Prescott Valley / ADOT	PV Pipeline (Phase II) Manley to Long Mesa		4100 LF	Multi-Use Pathway				TE		,772	-	01,012	÷
15	Prescott Valley / ADOT	PV Pipeline (Phase III) Long Mesa to SR89A		4750 LF	Multi-Use Pathway				TE	\$ 499	,979	\$	90,221	\$ 590,2
16														
									FY 12 Totals	\$ 1,426	,751 \$	-	\$334,543	\$ 1,764,29
	I	FISCAL YEAR 2013	-	-		-			-					
17	ADOT / Yavapai County	Fain Road to SR 169			New Alignment		0	4						
18	YPIT	SR 69 Lane Additions			Lane Widening									
19	Yavapai County	Fain Road SR69 to SR 89A		5.00	Widen		2	4		\$ 25,000				\$ 25,000,0
20	ADOT / Yavapai County	SR 89 Chino to SR 89A*	324.4	5.00	Widen		2	4	STP	\$ 15,000	000,			\$ 15,000,00
21														
22														
23														
									FY 13 Totals	\$40,000	0,000	\$0	\$0	\$40,000,0
		FISCAL YEAR 2014												
24	ADOT/Yavapai County	Great Western/Glassford Hill Extension	89 to 89A		New Alignment		0	4		\$	- \$	-		\$ 50,000,0
	ADOT	SR 89A Spur divided highway			Construct Divided Hwy		2	4		\$	- \$	- \$	-	s
26	ADOT / Prescott Valley	SR 89A/Robert Rd Traffic Interchange			Construct T.I.					\$	- \$	- \$	-	s
27	ADOT / Yavapai County	SR 89 Chino to SR 89A*	320	5.00	Widen		2	4	STP	\$ 10,000				\$ 10,000,0
									FY 14 Totals	\$ 10,000	\$ 000,	- \$	-	\$ 60,000,00
	FUNDI	NG TOTALS FOR 2010 - 2014												
Subject to	the approval of ADOT FY1	0-14 Five-Year Transportation Facilities Construction Pro	oram						Fed/State Total	\$ 67,321	.136			
			•	ADOT=Ariz	ona Department of Trans	portation			CYMPO Total		\$ 1.3	388.675		
RRA=Am	erican Recovery & Reinvest	tment Act		CV=Town of	of Chino Valley				Local Total This Pag	je		5	23.307,268	
		via Western YC - reflected in Federal ARRA Funding		PV=Town of	of Prescott Valley				All Projects Total Th					\$ 142,017,07
	ortation Enhancement			COP=City of	,				,	·				
	face Transportation Funds			YC=Yavapa					FY 201	10-2014 MI	IP Fundina	Summar	y for all pro	ects
	e Replacement Funds				pai Prescott Indian Tribe				Fed/State and CYM					
	al Government Funds								Local Project Fundir				61,407,268	
	u of Indian Affairs								All Projects Funding			•		\$ 180,117,07
n - Darea	er er malan Pinana								ran rejects randing	rotar Door Fa	9-3			Ψ I

CYMPO METROPOLITAN TRANSPORTATION IMPROVEMENT PROGRAM

MTIP Fiscal Years 2010-2014 for Locally Funded Projects

ITEM		PROJECT	BEGINNING MILEPOST	LENGTH			NES	OTHER	<u> </u>	LOCAL	T	TOTAL
NUMBER	SPONSOR	LOCATION	OR LIMITS	MILES	TYPE WORK		E/AFTER	FUNDING	Ι.		1	COST
NUMBER			OKLIMITS	MILEO	TTPE WORK	DEFOR	CAFTER	FUNDING		UNDING	<u> </u>	coar
		SCAL YEAR 2010		1		1						
	City of Prescott	Demerse Av (Ruth/Demerse Phase II)	Whetstine to Montebello		Reconstruction	2	2		s	3,250,000		3,250,000
2	City of Prescott	SR 89/Side Rd Connector	New Roundabout		Intersection		4		s	1,000,000		1,000,000
3	Yavapal County	Willamson Valley Rd South	To Ploneer Pkwy		Widen	2	4		s	6,000,000		6,000,000
4	Yavapal County	Willamson Valley Rd North	Pioneer Pkwy to Outer Loop		ROW Acquisition				s	1,315,000	~	1,315,000
5	Prescott Valley	Lakeshore Dr	Lake Valley to Victor		Widening	2	4		s	2,000,000		2,000,000
6						_			<u> </u>		5	-
7									<u> </u>		\$	-
8											5	-
						FY 10) Totals	\$-	s	13,565,000	\$	13,565,000
		SCAL YEAR 2011							_			
9	City of Prescott	Sundog Connector (Phase I)	PL Parkway new intersection		Intersection		4		s	1,200,000		1,200,000
10	City of Prescott	Sundog Connector (Phase II)	PL Parkway to Storm Ranch		New street		4		\$	1,850,000	5	1,850,000
11	Yavapai County	Willamson Valley Rd South	To Ploneer Pkwy		Widen	2	4		s	4,000,000		4,000,000
12	Prescott Valley	Robert Rd	Spouse to Tranquil		Widening	2	4		s	3,300,000	5	3,300,000
13												
14												
15												
16												
						FY 11	1 Totais	ş -	s	10,350,000	\$	10,350,000
	FI	SCAL YEAR 2012										
17	City of Prescott	SR 89/Relocated Ruger Rd	Relocate Ruger Rd/new roundabout		Intersection	2	2		s	1,650,000	\$	1,650,000
18	Yavapal County	Willamson Valley Rd North	Ploneer Pkwy to Outer Loop		ROW Acquisition				s	2,260,000	5	2,260,000
19	Prescott Valley	Navajo Dr	Supersition to Loos		Widening	2	4		\$	2,000,000	5	2,000,000
						FY 12	2 Totais	ş -	s	5,910,000	\$	5,910,000
	FI	SCAL YEAR 2013	·		•							
20	Yavapal County	Willamson Valley Rd North	Pioneer Pkwy to Outer Loop		ROW Acquisition	1			s	1,275,000	s	1,275,000
21	Prescott Valley	Robert Road	Tranguil to Long Mesa		Widening	2	4		s	3,500,000		3.500,000
22									-		Ť	
23											 	
						FY 13	3 Totals	s -	s	4,775,000	s	4,775,000
	FI	SCAL YEAR 2014						•				
24	Prescott Valley	Lakeshore Dr	Navajo to Badger	1	Widening	2	4	1	s	3,500,000	s	3.500,000
25						+ -			-		s	,,,,,,,,,,,,,,,,,,,,,,,,,,,,,,,,,,,,,,,
20		+							-		š	-
	ļ	-	4	I		FY 14	4 Totals	ş -	s	3,500,000	5	3.500.000
		FUNDING TOTALS FO	R 2010-2014						Ľ.	,		
		FORDING TOTALS FOR	12010-2014			Other T	otal	s -	Т			
						Local T		v -	Ļ	38,100,000	1	
						All Projec			ş	35,100,000	5	38,100,000
						Al Pioje	ab roldi				4	30,100,000
		UNEUNDED / UNSCHEDUI	ED PROJECTS (Potential C	andidate P	raigate for Car	ridorat	ion in H			_		
		ON ONDED / ON SCHEDUL	ED FROJECTS (Potential C	anuluate P	rojects for Cor	isiderat	ion in ti	Ne WITTE				
	City of Prescott	Senator Hwy	S. Mt. Vernon to City Limits		Reconstruction	2	2		s	1,500,000	5	1,500,000
	ony of FICOUL	www.www.comy	o, m. venun a ory criste		The out log up out		-			.,	1.0	1,000,000

City of Prescott		S. Mt. Vernon to City Limits	Reconstruction	2	2	s	1,500,000	5	1,500,000
City of Prescott	Rosser St reconst/traffic caiming Ph II	S. Blooming Hills to SR 89	Reconstruction	2	2	\$	1,035,000	\$	1,035,000
	Park Av	Gurley to Copper Basin	Reconstruction	2	2	\$	2,650,000	\$	2,650,000
City of Prescott	Willamson Valley Rd	Sidewinder to City Limits	Widening	2	4	\$	7,680,000	\$	7,680,000
City of Prescott	Rosser St reconst/traffic caiming Ph III	Campbell Av to Eagle Ridge	Reconstruction	2	2	\$	1,650,000	5	1,650,000
City of Prescott	Walker Rd Rehabilitation	SR 69 to City Limits	Reconstruction	2	2	s	705,000	5	705,000

STP - Surface Transportation Funds BR - Bridge Replacement Funds TE - Transportation Enhancement Funds GVT - Local Government Funds ADOT-Arizona Department of Transportation CV-Town of Chino Valley PV-Town of Prescott Valley COP-City of Prescott YC-Yavapal County

Page 2

CYMPO METROPOLITAN TRANSPORTATION IMPROVEMENT PROGRAM

MTIP Fiscal Years 2010-2014 for Federal and State Funded Projects

		Anticipated Cos	t of Operati	ons and	Maintena	nce			
ITEM		PROJECT	BEGINNING	LENGTH				Antiolpat	ted
NUNBER	SPONSOR	LOCATION	MILEPOST	MILES				COST	
		FISCAL YEAR 2010							
1	Yav Co	iron Springs Rd		2.30				\$ 8,	,50
2	Yav Co	Senator Hwy		1.50				\$ 6,	,10
3	Yav Co	Williamson Valley Rd		17.5				\$ 66,	,20
4									
					FY 10 Totals	ş -	ş -	\$ 80,	,80
		FISCAL YEAR 2011							
5	Yav Co	iron Springs Rd		2.30				\$ 8,	,50
6	Yav Co	Senator Hwy		1.50				\$ 6,	,10
7	Yav Co	Willamson Valley Rd		17.5				\$ 66,	,20
					FY 11 Totals	ş -	ş -	\$ 80,	,80
		FISCAL YEAR 2012							
8	Yav Co	iron Springs Rd		2.30				\$ 8,	,50
9	Yay Co	Senator Hwy		1.50				\$ 6,	.10
10	Yav Co	Willamson Valley Rd		17.5				\$ 66,	,20
	•		•		FY 13 Totals	5	\$0	\$ 80,	,80
		FISCAL YEAR 2013							
11	Yav Co	iron Springs Rd		2.30				\$ 8,	,50
12	Yay Co	Senator Hwy		1.50				\$ 6,	.10
13	Yav Co	Willamson Valley Rd		17.5				\$ 66,	,20
14									
15									
16									
17									
					FY 13 Totals	\$0	\$0	\$80,	,80
		FISCAL YEAR 2014							
18	Yav Co	iron Springs Rd		2.30				\$ 8,	,50
19	Yav Co	Senator Hwy		1.50				\$ 6,	;10
20	Yav Co	Williamson Valley Rd		17.5				\$ 66,	,20
21						ş -	ş -		
					FY 14 Totals	s -	5.	\$ 80,	,80
	EUND	ING TOTALS FOR 2010 - 2014							

ADOT=Arizona Department of Transportation

- STP = Surface Transportation Funds SR = Bridge Replacement Funds
- TE Transportation Enhancement Funds
- GVT = Local Government Funds
- BIA-Bureau of Indian Affairs

CV-Town of Chino Valley

PV=Town of Prescott Valley COP=City of Prescott YC=Yavapai (YPIT=Yavapai Prescott Indian Tribe

Page 3

See Page 2 for Local Projects

Project Location	FY	OBLIGATED (STPU \$) IN 1,000'S	FY 03 00.0	FY 04 510.0	FY 05 867.4	FY 06 688.7	FY 07 688.7	FY 08 688.7	FY 09 688.7	FY 10 688.7	FY 11 688.7
Historical Usage by Fiscal	Year										
SR69/SR89 Traffic Interchange	FY 03	510.0		FY 03 ST	P ALLOT	MENT -				509,979	
89/89A Traffic Interchange	FY 05	1020.0		FY 04 ST	P ALLOT	MENT -				509,979	
				FY 05 ST	P ALLOT	MENT -				867,371	
				FY 06 ST	P ALLOT	MENT -				688,675	
				FY 07 ST	P ALLOT	MENT -				688,675	
				FY 08 ST	P ALLOT	MENT -				688,675	
				FY 09 ST	P ALLOT	MENT -				688,675	
				FY 10 ST	P ALLOT	MENT -				688,675	
				FY 11 ST	P ALLOT	MENT -				688,675	
								HARE IN AL SHAP			
						94.3% (OF TOTA	L COST)			
				1	FY-06 to	FY-11 s	ubject to	change (e	estimated	0	
CYMPO Member STP Total		1530.0									
Active and Proposed Projects	FY	Programmed \$	FY 03	FY 04	FY 05	FY 06	FY 07	FY 08	FY 09	FY 10	FY 11
89A/Viewpoint Traffic Interchange	FY 07	1377.4				688.7	688.7				
SR89A Spur (Fain Rd/SR 89A Widening)	FY 09	1377.4	77.4 688.7 688.7								
FY Balance STP (Local) Funds			510.0	510.0	357.4	357.4	357.4	357.4	357.4	1046.0	1734.7

CYMPO <u>STP (LOCAL) ALLOCATION & BALANCE BY FISCAL YEAR</u>

PREVIOUS FEDERALLY FUNDED TRANSPORTATION ENHANCEMENT (TE) PROJECTS

ITEM		PROJECT		F	ED/STATE	LOCAL		TOTAL
NUMBER	SPONSOR	LOCATION	TYPE WORK	F	UNDING	MATCH		COST
		FISCAL YEAR 2010						
1	ADOT/PV	SR 69 - Starlight to Great Western Phase III	MUP	\$	903,347	\$ 114,603	s	1,017,950
2	ADOT/PV	SR 69-Glassford Hill-Starlight Phase II	MUP	\$	756,528	\$ 135,472	s	892,000
3	ADOT/PV	Bison Lane*	MUP	\$	675,000		s	675,000
		FISCAL YEAR 2009						
		None						
		FISCAL YEAR 2008						
4	ADOT/COP	SR 69/89 Traffic Interchange	Pedestrian component of larger project	\$	800,000		s	800,000
		FISCAL YEAR 2007						
5	ADOT/PV	Central Core Path	MUP	\$	356,369	\$ 26,541	s	382,910
		FISCAL YEAR 2006						
6	COP	Rails to Trails: Trestle	Pedestrian Bridge	\$	207,083	\$ 12,917	s	220,00
7	PV	Civic Center to School Complex	MUP	\$	500,000	\$ 272,883	s	772,883
8	YC	Hassayampa Bridge	Reconstruction	\$	500,000	900,000	s	1,400,00
9	YC	Lakeshore Drive-Civic Center Secline 13/14	MUP	\$	356,369	\$ 26,541	s	382,910
		FISCAL YEAR 2005						
10	ADOT	JctSR69/89:Y.C Frnt Village	MUP	\$	551,844		s	551,84
11	COP	Greenways Trail	MUP	\$	482,788	\$ 29,182	s	511,97
		FISCAL YEAR 2004						
12	ADOT/PV	SR 69-Navajo Drive to Glassford Hill Phase I	MUP	\$	1,040,287	\$ 59,713	s	1,100,00
13	PV	LakeValley Rd to Mt.Valley Park	MUP	\$	500,000	\$ 117,760	s	617,76
TE = Transp	ortation Enhancement F	unds	ADOT=Arizona Department of Transportat	ion				
MUP = Multi	i Use Path		CV=Town of Chino Valley					
SR = State F	Route		PV=Town of Prescott Valley					
YPIT=Yavap	oai Prescott Indian Tribe		COP=City of Prescott					
ARRA fund	ed project		YC=Yavapai County					

Safe Routes to School

	Private Sect	or Transportation Improv	vement F	Program FY	10		
			Fed Aid				
Organization	Project Location	Type of Improvement/Initiative	Туре	Federal	State	Local	Total
Prescott Alternative Transportation	Vicinity of Taylor Hicks Elementary: Campbell St. vicinity of Miller Valley Elementary:	Improving and constructing sidewalks; improving street					
(Prescott)	Whipple St. Extension	crossings; road striping	SRTS	\$238,023			\$238,023
Prescott Alternative Transportation (Prescott)	Vicinity of Mile High Middle School: Careton St., McCormick St., alley between Goodwin and Carleton; vicinity of Mt. Oak Charter School: Virginia St.	Improving and constructing sidewalks; improving street	SRTS	\$233,847			\$233,847
Prescott Alternative Transportation (Prescott)	Safe Routes to School Programming in Local Schools	Education, Encouragement and Enforcement Programs	SRTS	\$44,818			\$44,818
TOTAL				\$516,688			\$516,688

FLAGSTAFF METROPOLITAN PLANNING ORGANIZATION (FMPO)

FMPO FLAGSTAFF METROPOLITAN PLANNING ORGANIZATION

Table 3. FY 2010-2014 FMPO Surface Transportation Program (STP) projects

Update: 6/24/09

tip fy	project sponsor	project name	project location	work type equipment, etc	Length	federal functional class	lanes before	lanes after	federal aid type	federal funds	local match	Total Project Cost
2009	Flagstaff	Lake Mary	AZ FH 3 (Lake Mary Rd) (1)	Widening - shoulders	4.4	Urban Minor Arterial	2	2	STP	\$ 226,678	1,600,0 00	13,900,000
2010	ADOT	Turn Iane	E. Route 66/Steves (WB)	Bus pull-outs, const.	0.1	Other Principal Arterial			STP	\$ 260,680	75,000	335,680
2010	Flagstaff	Milton I	Milton Rd Design - Phase I (3)	Congestion Relief - Riordan to 180	0.86	Other Principal Arterial			STP	\$ 340,017	18,859	12% of \$15M
2010	NAIPTA	Mt. Links - BRT	Downtown & NAU	Design	4.7	System			STP- flex	\$ 260,680		430,000
2011	Flagstaff	Milton II	Milton Rd Design - Phase II	Congestion Relief - Riordan to 180	0.86	Other Principal Arterial			STP	\$ 436,129	24,190	
2012	Flagstaff	Rio bridges	Rio de Flag Bridges (4)	bridge improvements		Urban Collector	2	2	HPP	\$3,000,000		
2012	Flagstaff	66 bridge	W. Route 66 @ Rio de Flag (2)	Bridge Construction (share) (3)	0.2	Other Principal Arterial			STP	\$ 183,881	10,199	
2012	Flagstaff	Milton III	Milton Rd Design - Phase III	Congestion Relief - Riordan to 180	0.86	Other Principal Arterial			STP	\$ 459,704	175,497	
2013	Flagstaff	Milton IV	Milton Rd Design - Phase IV	Congestion Relief - Riordan to 180	0.86	Other Principal Arterial			STP	\$ 835,067	146,317	
2014	Flagstaff	Beulah	Beulah Blvd extension	Road Design - Complete	0.4	Urban Collector (prop.)			STP	\$ 662,954	36,771	520,000
2014	Flagstaff	Lone Tree T.I.	T.I. Design Support	Road Design - Share	0.4	Ürban Interstate			STP	\$ 508,265	25,372	20,000,000

(1) Total project cost estimated at \$13,900,000, additional funding programmed through City of Flagstaff, Coconino County, and federal forest highways program (2) Total project cost estimated at \$2,000,000, additional funding aniticpated from ADOT bridge program

(3) Total project cost estimated at \$15,000,000 - capital funding not programmed at this time

(4) Total project cost estimated at \$54,000,000 for the complete flood control project

(5) Assumed 4% per year cost of inflation from FY 2009.

FMPO FLAGSTAFF METROPOLITAN PLANNING ORGANIZATION

Table 4. FY2010 - 2014: Non-Federal Aid Projects within the FMPO-area

on Federal Aid Eligible roads Update 6/4/09

tip_fy	project sponsor	project name	project location	work type equipment, etc	Length	federal functional class	lanes before	lanes after	local fund source	local funds
2009	Flagstaff	Huntington Drive Improvements	Enterprise to Bronco	reconstruction	0.75	Urban Collector	2	2	Transpo	4,500,000
2009- 2011	Flagstaff	Beulah Blvd. Extension	Forest Meadows to Yale	right-of-way purchase	0.35	Urban Collector	2	2	Transpo	1,995,480
2008- 2009	Flagstaff	Downtown Rail Crossing Modifications	Beaver and San Francisco Streets	quiet zone installations	0.1	Urban Collector 2		2	Transpo	860,000
2009	Flagstaff	Lake Mary Rd/FH 3	JWP to City Limits	utility relocate and shoulder widening	4.3	Urban Minor Arterial	2	2 2		1,445,000
2009- 2013	Flagstaff	Industrial Drive/Fanning Wash	Eagle Mountain to Huntington	reconstruction and drainage	0.25	Urban Collector (prop)	2	2	Transpo	2,785,000
2009	Flagstaff	West/Sixth Intersection	West/Sixth	roundabout construction	0.2	Urban Collector	Collector 2		Transpo	740,000
2009	Flagstaff	Industrial Drive- Fanning to Eagle Mtn Drive	Fanning to Eagle Mountain	construction	0.3	Urban Collector (prop)	2	2	Transpo	1,750,000
2011	Flagstaff	Country Club/Oakmont		intersection safety improvements	0.2	Urban Collector	2	2	Transpo	775,000
2011- 2014	Flagstaff	West Arrowhead Improvements	Route 66 to West, Arrowhead to Dortha	reconstruction, edge improvements	1.15	Urban Collector	2	2	Transpo	7,400,000
2009	Coconino	Lake Mary Rd Guardrail replacement	south of City limits	Guardrail replacement	na	Urban Minor Arterial	2	2	HURF	300,000
2010	Coconino	Cosnino Road	full limits	grade change and reconstruction	2.1	Rural Collector	2	2	Roads	1,800,000
2011	Coconino	Stardust Trail	Yancy to Rio Rancho	new construction	0.8	Rural Collector	0	2	Roads	1,750,000
							1			26,100,4

FMPO FLAGSTAFF METROPOLITAN PLANNING ORGANIZATION

Table 7. Approved Enhancement Projects within the FMPO-area: FY 2010-2014

Update: 6/04/09

tip_fy	project sponsor	project name	project location	work type equipment, etc	Length	federal aid type	federal funds	local match
2009	Flagstaff	Multi-use trail on west side, Railhead to Snowflake	US 89	trail construction	1.27	Enhance	\$ 500,000	\$ 481,720
2010	Flagstaff	Multi-use trail on north side from Country Club to Mall Way	old Route 66	trail construction	0.5	Enhance	\$ 466,570	\$ 100,000
2013	Flagstaff	Walnut Street Railroad Underpass	BNSF RR	trail construction	0.5	Enhance	\$ 500,000	\$ 760,408
2010	Flagstaff	Trail work from Rio de Flag to San Francisco Street	B40	trail construction	0.25	ARRA-TE	\$ 500,000	\$ 250,000
2010	Flagstaff	S. Beaver & S. San Francisco	Southside	streetscape/landscaping	0.5	Enhance	\$ 500,000	\$ 2,028,000
2011	Flagstaff	Woodlands Village Landscaping	Woodlands Village Bvd	streetscape/landscaping	0.25	Enhance	\$ 500,000	\$ 200,000

Table 8. Pavement Preservation Projects within the FMPO Area: 2010-2014

Fiscal Years 2010-2014 as of 6/4/09

tip_fy	project sponsor	project name	project location	work type equipment, etc	Length	federal functional class	lanes before	lanes after	federal aid type	federal funds	local match
2009	ADOT	US-89	Townsend- Fernwod	Pavement preservation	6	Rural Principal Other	4	4	ARRA- STP	8,000,000	
2009	Coconino	W. Rte 66		Pavement preservation		Minor Arterial	2	2	ARRA- STP	916,000	125,000
2010- 2014	Flagstaff	system		Pavement preservation	varies	Local to Minor Arterial					12,000,000
2012	Coconino	Lake Mary Rd - Phase I		Pavement recycle		Major Collector					1,462,323
2013	Coconino	Lake Mary Rd - Phase II		Pavement recycle		Major Collector					1,200,000
2014	Coconino	Townsend-Winona		Pavement recycle		Minor Arterial					1,200,000
										0	15,987,323

MARICOPA ASSOCIATION OF GOVERNMENTS (MAG)

MARICOPA ASSOCIATION OF GOVERNMENTS

See the attached copy of the MAG TIP and/or visit their website at http://www.mag.maricopa.gov/project.cms?item=413

NORTHERN ARIZONA COUNCIL OF GOVERNMENTS (NACOG)

NACOG NORTHERN ARIZONA COUNCIL OF GOVERNMENTS

TIP	Project	Project Name/		Type of Improvement, Type of Work, Equipment,	Functional		nes	Fed Aid	Federal	Local	
Year	Sponsor	Location	Leng	Structure, etc.	Classification	Befor	e/After	Туре	Funds	Match	TOTAL
2010	City of St. Johns	7th South	0.85	2" overlay; CG&S lighting	Major Collector	2	2	STP	\$794,000	\$45,258	\$839,258
2010	Town of Eagar	Butler Street	2	4" cold mix overlay	Minor Collector	2	2	STP	\$525,250	\$29,939	\$555,189
2010	Town of Springerville	Pima Street	0.47	3" overlay	Major Collector	2	2	STP	\$525,000	\$29,939	\$555,189
2010	City of Williams	Grand Canyon Blvd Extension	0.5	New construction	Major Collector	0	2	STP	\$365,000	\$20,805	\$385,805
2010	Coconino County	Lake Mary Rd	4	Guard rail placement	Major Collector	2	2	STP	\$364,500	\$20,777	\$385,277
2010	City of Show Low	Penrod Road	2.5	Overlay	Major Collector	2	2	STP	\$737,500	\$42,038	\$779,538
2010	Navajo County	Billy Creek Bridge	0.1	Reconstruction	Major Collector	2	4	STP	\$737,500	\$42,038	\$779,538
2010	City of Winslow	Transcon Lane South	0.51	Reconstruction & widening	Minor Arterial	2	2	STP	\$625,000	\$35,625	\$660,625
2010	Yavapai County	Cornville Road	2.9	Overlay	Major Collector	2	2	STP	\$845,000	\$48,165	\$893,165
2010	NACOG	LTAP Funding	n/a	n/a	n/a	n/a	n/a	STP	\$12,000	\$0	\$12,000
2011	City of St. Johns	13th West & 4th North	1.38	CG&S, lighting, storm drains	Major Collector	2	2	STP	\$1,050,000	\$29,939	\$555,189
2011	City of Page	Coppermine Road	2	Mill & overlay	Minor Arterial	2	2	STP	\$730,000	\$20,805	\$385,805
2011	City of Holbrook/Navajo County	Romero Street/McLaws Road	1.14	Reconstruction, widening, shoulder improvements	Major & Minor Collector	2	2	STP	\$737,500	\$42,038	\$779,538
2011	Town of Clarkdale	Main Street at Broadway	0.2	Intersection Reconstruction	Urban Collector	2	2	STP	\$845,000	\$48,165	\$893,165
2011	Yavapai County	Fain Road	6	Widen to four lanes	Major Collector	2	4	STP	\$625,000	\$35,625	\$660,625
2011	NACOG	LTAP Funding	n/a	n/a	n/a	n/a	n/a	STP	\$12,000	\$0	\$12,000
2012	Town of Taylor	Papermill Road	0.21	Reconstruction, widening; CG&S lighting	Major Collector	2	2	STP	\$737,500	\$42,038	\$779,538
2012	NACOG	LTAP Funding	n/a	n/a	n/a	n/a	n/a	STP	\$12,000	\$0	\$12,000
2013	Apache County	CR 3144	3.5	Paving	Major Collector	2	2	STP	\$1,050,000	\$29,939	\$555,189

NACOG NORTHERN ARIZONA COUNCIL OF GOVERNMENTS

TIP	Project	Decident Name (Type of Improvement, Type of Work, Equipment,	Functional			Fed Aid	Federal	Lees	
Year	Project Sponsor	Project Name/ Location	Leng	Structure, etc.	Classification		nes e/After	Туре	Federal Funds	Local Match	TOTAL
2013	City of Williams	Grand Canyon Blvd Extension	0.5	New construction	Major Collector	0	2	STP	\$730,000	\$41,610	\$771,610
2013	Town of Snowflake	West 7th South	0.38	Reconstruct, widen w/ bike lanes, C&G	Minor Collector	2	3		\$737,500	\$42,038	\$779,538
2013	City of Cottonwood	Mingus Avenue	0.5	Reconstruction	Urban Collector	3	3	STP	\$845,000	\$48,165	\$893,165
2013	NACOG	LTAP Funding	n/a	n/a	n/a	n/a	n/a	STP	\$12,000	\$0	\$12,000
2014	Coconino County	Lake Mary Road	4	Flatten slopes, overlay	Major Collector	2	2	STP	\$365,000	\$20,805	\$385,805
2014	Town of Pinetop- Lakeside	Billy Creek Bridge	0.1	Reconstruction	Major Collector	2	4	STP	\$737,500	\$42,038	\$779,538
2014	Town of Camp Verde	Main Street & Montezuma Castle Highway	1.1	Partial reconstruction, overlay, C&G	Minor Arterial & Major Collector	3	3	STP	\$423,000	\$24,111	\$447,111
2014	Yavapai County	Fain Road	6	Widen to four lanes	Major Collector	2	4	STP	\$625,000	\$35,625	\$660,625
2014	NACOG	LTAP Funding	n/a	n/a	n/a	n/a	n/a	STP	\$12,000	\$0	\$12,000
2010	Coconino County	Bridge Inspection	n/a	n/a	n/a	n/a	n/a	BR	\$25,000	\$1,425	\$26,425
2010	Navajo County	Obed Road Bridge	0.1	Rehabilitation	Major Collector	1	1	BR	\$1,000,000	\$57,000	\$1,057,000
2011	Town of Camp Verde	Black Bridge	0.1	Rehabilitation	Major Collector	3	3	BR	\$795,000	\$45,315	\$840,315
2010	City of Show Low	Scott Ranch Road	1.25	Construct new roadway & bridge	Unclassified	2	2	HPP	\$1,000,000	\$57,000	\$1,057,000
2010	Town of Pinetop- Lakeside	Billy Creek Bridge	0.1	Bridge design	Minor Arterial	2	2	HPP	\$190,000	\$10,830	\$200,830
2010	Coconino County	Pinewood Blvd	1	Pedestrian Bridge construction	n/a	n/a	n/a	TE	\$265,846	\$15,153	\$280,999
2010	City of Williams	Arizona State Railroad Museum	n/a	Turntable Pit Construction	n/a			TE	\$500,000	\$28,500	\$528,500
2010	City of Show Low	Timber Mesa Trail Extension	5.2	MUP construction	n/a	n/a	n/a	TE	\$254,044	\$14,481	\$268,525
2010	City of Winslow	Renaissance on Route 66 - Ph III	0.5	Pedestrian & streetscape improvements	n/a	n/a	n/a	TE	\$500,000	\$28,500	\$528,500
2010	Navajo County	Chevelon Creek Bridge	0.1	Historic bridge rehabilitation	n/a	1	1	TE	\$462,070	\$26,338	\$488,408

NACOG NORTHERN ARIZONA COUNCIL OF GOVERNMENTS

TIP Year	Project Sponsor	Project Name/ Location	Leng	Type of Improvement, Type of Work, Equipment, Structure, etc.	Functional Classification		nes e/After	Fed Aid Type	Federal Funds	Local Match	TOTAL
2010	Town of Camp Verde	Finnie Flat Road	0.5	Construct sidewalks & landscaping		n/a	n/a	TE	\$423,266	\$24,126	\$447,392
2010	Yavapai County	Cornville Road	3.5	MUP construction	n/a	n/a	n/a	TE	\$500,000	\$28,500	\$528,500
2010	Apache County	Tsaile MUP	3	MUP construction	n/a	n/a	n/a	TE	\$471,500	\$26,876	\$498,376
2010	Coconino County	Pinewood Blvd	1	Sidewalk construction	n/a	n/a	n/a	TE	\$500,000	\$28,500	\$528,500
2010	Town of Pinetop- Lakeside	Woodland Road	0.25	Sidewalk construction	n/a	n/a	n/a	TE	\$164,719	\$9,389	\$174,108
2012	Town of Clarkdale	Clarkdale Parkway	0.6	Construct bike lanes & sidewalk	n/a	n/a	n/a	TE	\$426,989	\$24,338	\$451,327
2012	City of Page	Lake Powell Blvd	0.5	Construct sidewalk	n/a	n/a	n/a	TE	\$423,926	\$24,164	\$448,090
2012	City of Winslow	Renaissance on Route 66 - Ph V	0.38	Pedestrian & streetscape improvements	n/a	n/a	n/a	TE	\$500,000	\$28,500	\$528,500
2010	Eagar/Springerville	Main Street	1.6	Mill & overlay	Major Collector	5	5	ARRA	\$979,161	\$0	\$979,161
2010	Coconino County	Lake Mary Road	2.5	Mill & overlay	Major Collector	2	2	ARRA	\$679,487	\$0	\$679,487
2010	Navajo County	Bourdon Ranch Road	3.5	Mill & overlay	Major Collector	2	2	ARRA	\$687,372	\$0	\$687,372
2010	City of Show Low	Penrod Road	0.6	Mill & overlay	Urban Collector	2	2	ARRA	\$687,372	\$0	\$687,372
2010	Yavapai County	Cornville Road	3.8	Cold in-place recycle	Major Collector	2	2	ARRA	\$788,542	\$0	\$788,542
Appro	ved: August 27, 2009		<u> </u>				Summ	nary Total	\$28,041,044	\$1,296,458	\$27,923,252

PIMA ASSOCIATION OF GOVERMENTS (PAG)

PIMA ASSOCIATION OF GOVERNMENTS

See the attached copy of the PAG TIP and/or visit their website at http://www.pagnet.org/Default.aspx?tabid=687

SOUTHEASTERN ARIZONA GOVERNMENTS ORGANIZATION (SEAGO)

SEAGO SOUTHEASTERN ARIZONA GOVERNMENTS ORGANIZATION

PROJECT SPONSOR	PROJECT NAME	PROJECT LOCATION	LENG	TYPE OF IMP - WK - STRU	Functional Classifications	BEF	NES ORE\ FTER	FED AID TYPE	FEDERAL FUNDS	LOCAL MATCH	OTHER FUNDS	TOTAL COST
FISCAL YEAR 2	D10											
Willcox - Local Project	Ft. Grant Road	Ft. Grant Road to Quail Road	.8 Miles	TE MUP				TE	\$393,943	\$20,879		\$414,822
Safford - Local Project	20th Ave. Sidewalks	20th Ave from RT 70 to Relations Street	8,000 Ft	TE Sidewalks				TE	\$486,712	\$27,743	\$142,320	\$656,775
BISBEE - Local	Arizona Street Sidewalks	Arizona Street		TE Sidewalks				TE	\$500,000	\$28,500		\$528,500
Bisbee	Arizona Street Reconstruction	Arizona Street	0.65 Miles	Reconstruction	Urban Collector	2	2	STP	\$2,200,000	\$125,400		\$2,325,400
City of Douglas	Chino Road Extension Project	Chino Rd. from POE to Palm Groove Wash	2,800 ft	Realignment	Rural Major Arterial	2	2	STP	\$800,000	\$45,600		\$800,000
City of Willcox	Fort Grant Road Resurface	Fort Grant Road	111,720 sq yd	Chip Seal	Rural Major Collector	2	2	STP	\$23,317	\$1,329		\$23,317
Cochise County	Davis Rd. Reconstruction	Davis Rd: SR 191 to Central	1.7 miles	Reconstruction	Rural Major Collector	2	2	STP	\$1,000,000	\$57,000		\$1,000,000
Santa Cruz County	Palo Parado Road	Pendleton to I-19	0.67 miles	Roadway/Bridge/Rail crossing improvements	Rural Major Collector	2	2	Local		\$9,100,000		\$9,100,000
LTAP								STP	\$10,000			\$10,000
Summary Total									\$5,413,972	\$9,406,451	\$142,320	\$14,858,814
	INSTRUCTION PR			ſ	T			r			1 .	
Thatcher	Reay Lane	Reay Lane from Johnson St. to Ball Park	2 miles	2" AC Overlay	Urban Collector	2	2	ARRA	\$600,000	\$16,421	\$288,085	\$904,506
City of Sierra Vista	Charleston Rd. Widening	West of Colombo to east of Fighting Colt Dr.	1.5	Widening, signal upgrades, drainage, improvements, curb, sidewalk, MUP on S side.	Rural Minor Arterial	2	5	ARRA	\$2,195,080	\$74,351	\$1,304,396	\$3,573,827
	RA CONSTRUCTIO		•					•	\$2,795,080	\$90,771	\$1,592,481	\$4,478,332
	EMENT PROJECT	S										
City of Douglas	Paseo De La Amistad	Douglas		TE MUP				ARRA	\$467,195			\$467,195
City of Douglas	Fountain Restoration	Douglas		Enhancement				ARRA	\$120,684			\$120,684
Sierra Vista	Snyder Blvd	Avenida del Sol to SR 92		TE Shared Use Pathway				ARRA	\$515,000			\$515,000
Safford - State Project	191 Sidewalk Project	US 191 between Discovery Blvd and Relations	0.75	Sidewalks				ARRA			\$550,000	\$550,000
York Valley - State Project	SR 75 Sidewalks	Along SR 75 BMP395 EMP 396	1	Sidewalks				ARRA			\$457,000	\$457,000
TOTAL FOR ARI	RA TE PROJECTS	5							\$1,102,879	\$0	\$1,007,000	\$2,109,879

SEAGO SOUTHEASTERN ARIZONA GOVERNMENTS ORGANIZATION

PROJECT SPONSOR	PROJECT NAME	PROJECT LOCATION	LENG	TYPE OF IMP - WK - STRU	Functional Classifications	LANES BEFORE\ AFTER	FED AID TYPE	FEDERAL FUNDS	LOCAL MATCH	OTHER FUNDS	TOTAL COST
FISCAL YEAR 2	011										
SIERRA VISTA	Coronado MUP	Carmelita To Tacoma	2300 Ft	TE MUP			TE	\$375,991	\$21,431		\$397,422
LTAP							STP	\$10,000			\$10,000
Summary Total								\$385,991	\$21,431	\$0	\$407,422
FISCAL YEAR 2											
Sierra Vista - State Project	Avenida Del Sol MUP	SR 90 & ADS	2800 Ft	TE MUP			TE	\$375,991	\$21,431		\$397,422
Clifton - State Project	Safety Sidewalk Project	HWY 191 - 911 Park & Baldarrama	1,900 Ft	TE Sidewalks			TE	\$326,000			\$326,000
Cochise County - St. David State Project	St. David Rural Ped Pathway	ST. 80 - So. Side - Wash and Church	3,960 Ft	TE Shared Use Path			TE	\$214,798		\$10,000	\$224,798
Santa Cruz Co - Sonoita - State Project	Los Paseos de Sonoita Path	ST Rt 82 & 83 Sonoita Crossroads	4,915 Ft	TE Shared Use Path			TE	\$747,369			\$747,369
Sierra Vista - Local Project	Path to Higher Education	Charleston Wash - Colombo and Giulio	3,700 FT	TE Shared Use Path			TE	\$500,000	\$128,906		\$628,906
Safford - Local Project	Golf Course - Highline Canal	Segments along Golf and Highline	3,348 FT	TE Shared Use Path			TE	\$299,403	\$18,097		\$317,500
LTAP							STP	\$10,000			\$10,000
Summary Total								\$2,473,561	\$168,434	\$10,000	\$2,651,995

SEAGO SOUTHEASTERN ARIZONA GOVERNMENTS ORGANIZATION

PROJECT SPONSOR	PROJECT NAME	PROJECT LOCATION	LENG	TYPE OF IMP - WK - STRU	Functional Classifications		NES ORE\ FTER	FED AID TYPE	FEDERAL FUNDS	LOCAL MATCH	OTHER FUNDS	TOTAL COST
FISCAL YEAR 2	013											
Cochise County - Davis Road	Davis Rd. Road and Drainage Improvement	On Davis Rd. at MP 5.16	0.61 miles	Safety and Drainage Improvements	Rural Major Collector	2	2	STP	\$2,423,321	\$138,129		\$2,561,450
LTAP								STP	\$10,000			\$10,000
Summary Total									\$10,000			\$2,571,450
FISCAL YEAR 2	014											
LTAP								STP	\$10,000			\$10,000
Summary Total									\$2,453,321	\$138,129	\$0	\$10,000
BRIDGE PROJE	CTS											
Graham County	Safford Bridge	8th Avenue - Gila River	4046 Feet	Construction	Rural Major Collector	2	4	HPP/BR	\$12,036,699	\$1,911,093		\$13,947,792
Graham County	Safford Bridge	8th Avenue - Gila River	4046 Feet	Bridge Design	Rural Major Collector	2	4	BR/SEC 115	\$1,000,000			\$1,000,000
Summary Total									\$13,036,699	\$1,911,093	\$0	\$14,947,792
SAFETY PROJE	CTS											
Graham County	Peterson Wash	Safford Bryce Road	1040 Feet	HES	Rural Major Collector	2	4	HES	\$1,400,000	\$79,800		\$1,479,800
Summary Total		•			-			•	\$1,400,000	\$79,800	\$0	\$1,479,800
Section 115 FUN	IDS											
Cochise County	Davis Rd. Safety Improvements	E of SR 80, S of Tombstone at MP 9.9/13.1	33 miles	HPP Funds	Rural Major Collector	2	2	SEC 115	\$3,000,000	\$600,000		\$3,600,000
Summary Total									\$3,000,000	\$600,000	\$0	\$3,600,000
GRAND TOTAL	FOR FOUR YEAR	PROGRAM							\$32,071,503	\$12,416,110	\$2,751,801	\$47,115,485

WESTERN ARIZONA COUNCIL OF GOVERMENTS (WACOG)

WACOG WESTERN ARIZONA COUNCIL OF GOVERNMENTS

Year	SPONSOR	Project Location	Length	WORK TYPE	Functional Classification	Lanes Before	Lanes After	Fed Aid Type	Federal Funds	Local Match	Total Cost
2010	Colorado City	Johnson Ave	0.25	Reconstruction	maj coll	2	2	STP	\$260,000	\$26,000	\$286,000
2010	Lake Havasu City	/ LHC Acoma & Smoketree	0.01	signalization	maj coll	3	3	STP	\$260,000	\$26,000	\$286,000
2010	Mohave Co	Jagerson S Hill- Bond St	0.32	Reconstruction	maj coll	2	5	STP	\$721,500	\$72,500	\$794,000
2010	Bullhead City	Arcadia Blvd	0.5	New Construction	maj coll	0	2	STP/HURF	\$516,016	\$51,600	\$567,616
2010	Lake Havasu City	& II	1.25	Reconstruction	maj coll	3	5	STP/HURF	\$1,089,400	\$108,940	\$1,198,340
2010	Kingman	Gordon Drive#1	0.25	Design & Const	maj coll	2	4	STP/HURF	\$670,800	\$67,000	\$737,800
		AZ Tech Transfer							\$5,000	\$0	\$5,000
	Sub Total								\$3,522,716	\$352,040	\$3,874,756
2011	Lake Havasu City		0.5	Reconstruction	maj coll	3	4	STP/HURF	\$418,600	\$41,800	\$460,400
2011	Kingman	Gordon Drive#2	0.25	Reconstruction	maj coll	2	3	STP/HURF	\$418,600	\$41,600	\$460,200
2011	Mohave Co	Banks Street	1	Reconstruction	maj coll	2	4	STP/HURF	\$754,000	\$75,400	\$829,400
2011	Bullhead City	N. Oatman Rd	1	New Construction	maj coll	0	2	STP/HURF	\$418,600	\$41,800	\$460,400
2011		AZ Tech Transfer							\$5,000	\$0	\$5,000
	Sub Total								\$2,014,800	\$200,600	\$2,215,400
2012	Kingman	Gordon Dr #3	0.25	Reconstruction	maj coll	2	4	STP/HURF	\$670,800	\$67,000	\$737,800
2012	Kingman	Kingman Crossing Blvd	0.1	New Construction	maj coll	0	8	local		\$22,000,000	\$22,000,000
	Sub Total								\$670,800	\$22,067,000	\$22,737,800
2013	Kingman	Gordon Dr #4	0.25	Reconstruction	maj coll	2	4	STP/HURF	\$670,800	\$67,000	\$737,800
2013	La Paz Co	Alamo Rd		Guard Rail Repl	maj coll	2	2	STP/HURF	\$162,500	\$16,250	\$178,750
2013	Bullhead City	Riverview	0.25	Reconstruction	maj coll	2	5	STP/HURF	\$670,800	\$1,300,000	\$1,970,800
	Sub Total								\$1,504,100	\$1,383,250	\$2,887,350
2014		N/A		N/A	N/A			N/A	\$0	\$0	\$0
	Total								\$7,712,416	\$24,002,890	\$31,715,306
		2012 Kingman Crossing is a project which will use private funds		2013BHC Riverview will be the corridor for access to the new bridge	2013 BHC 2nd Bridge is waiting for a congressional earmark						
	· · · · · · · · · · · · · · · · · · ·		WA	COG Bridg							
Year	SPONSOR	Project Location	Length	WORK TYPE	Functional Classification	Lanes Before	Lanes After	Fed Aid Type	Federal Funds	Local Match	Total Cost
2009	La Paz County	Cibola Bridge B# 10221	0.1	Reconstruction		2	2	Bridge	1,000,000		\$1,600,000
2009	Mohave Co	Beaver Dam Bridge		Reconstruction		2	2	Bridge	1,000,000	9.500,000	\$10,500,000
2010	Lake Havasu City	London Bridge		Reconst/Repair		2	2	Bridge	1,000,000	\$1,505,250	\$2,505,250
2013	Bullhead City	Second Bridge		Const New Bridge		0	4	setaside*			\$28,000,000

YUMA METROPOLITAN PLANNING ORGANIZATION (YMPO)

SUMMARY OF APPROVED YUMA AREA PROJECTS

STATE	BEGIN	PROJECT	LENGTH	TYPE	ES	TIMATED	COST ((X1000)		TOTAL
ROUTE	M.P.	LOCATION	IN MILES	WORK	2007	2008	2009	2010	2011	
195	0	AREA SERVICE HIGHWAY -YUMA	26	CONSTRUCT ROADWAY	\$60,828	\$25,000	\$0	\$0	\$0	\$85,828
		TOTAL		\$60,828	\$25,000	\$0	\$0	\$0	\$85,828	

PROPOSED ADDITIONS

STATE	BEGIN	PROJECT	LENGTH	TYPE	FUND	-	COST BY PR	IORITY NE	ED (X1000)		TOTAL
ROUTE	M.P.	LOCATION	IN MILES	WORK	SOURCE	2007	2008	2009	2010	2011	
95	42	MP 42 to MP 66	24	DCR Study need for Improvements/Drainage Study	STATE	\$275	\$0	\$0	\$0	\$0	\$275
195	0	Area Service Highway	26	Construction Completion	STATE	\$60,828	\$25,000	\$0	\$0	\$0	\$85,828
		Minor Project Program	Varies	Construction, Repair, Rehab	STATE	\$2,000	\$2,000	\$2,000	\$2,000	\$2,000	\$10,000
	TOTAL					\$61,103	\$27,000	\$2,000	\$2,000	\$2,000	\$96,103

Obligational Authority (O.A.) and Surface Transportation Program (STP) Funds

Projected for FY 2009

CATEGORY	AVAILABLE AS OF 10/01/2007 FY 2007	Estimated FY 2008 EXPENDITURES	FY 2008 ALLOCATION \$39,479	ESTIMATED BALANCE FY 2008	FY 2009 ALLOCATION \$39,860	ESTIMATED FY \$2,009 AVAILABILITY
O.A.	\$2,885,461	(\$3,672,321)	\$1,043,567	\$256,707	\$1,056,049	\$1,312,756
S.T.P.	\$2,811,814	(\$3,925,782)	\$1,211,052	\$97,084	\$1,211,052	\$1,308,136

FY 2006 Estimated Expenditures:

TRAFFIC SIGNAL UPGRADE

Project Name/Location	Project Number	TRACS#	STP	OA
AVE C 1ST ST TO 8TH ST	HRF-YYU-0-817	HF11701C	\$775,169	\$800,000
CO 14TH AVE 7E TO 13E	HRF-YYU-0-818	HF11801C	\$255,806	\$264,000
32ND STREET AVE A - B	HRF-YUM-0-793	HF09302C	\$928,394	\$800,000
AVE E PORT- JS BLVD	HRF-YYU-0-082	HF08203C	\$850,161	\$800,000
SOMERTON FERN TO CO. 17	HRF-SOM-0-826	HF12601C	\$248,791	\$245,180
Total			(\$3,058,321)	(\$2,909,180)
FY 2006 Expected to Obligate/C	Carry Forward			
A STREET/10TH AVE	PENDING		\$754,320	\$650,000
LTAP	FY 2006		\$5,000	\$5,000

PENDING

\$108,141	\$108,141
(\$867,461)	(\$763,141)

YMPO YUMA METROPOLITAN PLANNING ORGANIZATION SURFACE TRANSPORTATION PROGRAM (STP) PROJECTS <u>WITH FUNDING BALANCES</u>

PROPOSED

				OA Rate 86.	158625714		OBLIGATIONAL	STP BALANCE			
							AUTHORITY	AFTER			
PROJECT LOCATION	TYPE		ESTIM	IATED COST	AFTER	CONSTRUCTION					
	IMPROVEMENT						CONSTRUCTION				
		FUNCTIONAL	FEDERAL	FEDERAL	LOCAL	TOTAL	FY 2007	FY 2007			
FY 2007							BEGINNING	BEGINNING			
		CLASS	STP	OA			OA BALANCE	STP BALANCE			
							\$256,707	\$97,084			
FY 2007 Apportionment of OA				\$1,211,052			\$1,211,052				
FY 2007 Apportionment of											
STP			\$1,211,052					\$1,211,052			
Starting Balance							\$1,467,759	\$1,308,136			
32 St : Ave A to Ave B	Reconstruction	Urban									
City of Yuma	Construction	Principal Arterial	\$581,377	\$600,000	\$2,500,000	\$3,100,000					
Partial Funding	Total		\$581,377	\$600,000	\$1,800,000	\$2,400,000	\$867,759	\$726,759			
Ave E :Port to Juan Sanchez											
Blvd.	Reconstruct	Rural Major									
San Luis/Yuma County	Construction	Collector	\$348,826	\$360,000	\$51,300	\$411,300					
Partial Funding	Total		\$348,826	\$360,000	\$51,300	\$411,300	\$507,759	\$377,933			
LTAP	Total		\$5,000	\$5,000	\$0	\$5,000	\$502,759	\$372,933			

FY 20	FY 2008		FEDERAL STP	FEDERAL OA	LOCAL	TOTAL	FY 2008 BEGINNING OA BALANCE	FY 2008 BEGINNING STP BALANCE
FY2008 Apportionment OA				\$1,211,052			\$502,759 \$1,211,052	\$372,933
FY2008 Apportionment STP Starting Balance			\$1,211,052				\$1,713,811	\$1,211,052 \$1,583,985
Fern Street to US HWY 95	Reconstruction to Widen	Urban						
City of Somerton	Engineering	Minor Arterial	\$365,492	\$377,200	\$14,820	\$260,000		
			\$365,492	\$377,200	\$14,820	\$260,000	\$1,336,611	\$1,218,493
1st St: Ave B to Ave C	Construction	Rural Major						
City of Yuma/Yuma County	Construction	Collector	\$629,825	\$650,000	\$45,600	\$695,600		
Partial Funding	Total		\$629,825	\$650,000	\$45,600	\$695,600	\$686,611	\$588,668
	Total		\$0	\$0	\$0	\$0	\$686,611	\$588,668
LTAP	Total		\$5,000	\$5,000	\$0	\$5,000	\$681,611	\$583,668

FY 20	009	Functional CLASS	FEDERAL STP	FEDERAL	LOCAL	TOTAL	FY 2009 BEGINNING OA BALANCE	FY 2009 BEGINNING STP BALANCE
FY 2009 Apportionment OA FY 2009 Apportionment STP			\$1,211,052	\$1,211,052			\$681,611 \$1,211,052	\$583,668 \$1,211,052
Starting Balance			¢1,211,002				\$1,892,663	\$1,794,720
1st St: Ave B to Ave C City of Yuma/Yuma County Partial Funding	Reconstruction Construction Total	Urban Collector	\$491,263 \$491,263	\$507,000 \$507,000	\$1,000,000 \$222,000	\$656,700 \$656,700	\$1,385,663	\$1,303,457
N&S Frontage Roads 9E to 13E Yuma County Partial Funding	Reconstruction Construction Total	Urban Minor Arterial	\$938,886 \$938,886	\$968,961 \$968,961	\$368,848 \$368,848	\$1,337,809 \$1,337,809	\$416,702	\$334,496
LTAP	Total		\$5,000	\$5,000	\$0	\$5,000	\$411,702	\$329,496

NOTE: 9/10/2009 Yuma County deleted Avenue B project and transferred funding to N/S Frontage Road Project.

FY 20	FY 2010		FEDERAL STP	FEDERAL OA	LOCAL	TOTAL	FY 2010 BEGINNING OA BALANCE	FY 2010 BEGINNING STP BALANCE
FY2010 Apportionment OA				\$1,211,052			\$411,702 \$1,211,052	\$329,496
FY2010 Apportionment STP			\$1,211,052	\$1,211,032			\$1,211,052	\$1,211,052
Starting Balance							\$1,622,754	\$1,540,548
N&S Frontage Roads 9E to 13E	Reconstruction	Urban						
Yuma County	Construction	Minor Arterial	\$657,220	\$678,273	\$454,769	\$1,133,042		
Partial Funding	Total		\$657,220	\$678,273	\$454,769	\$1,133,042	\$944,481	\$883,327
LTAP	Total		\$5,000	\$5,000	\$0	\$5,000	\$939,481	\$878,327

NOTE: 9/10/2009 Yuma County deleted 8th Street project and transferred funding to N/S Frontage Road Project

FY 20	11	Functional CLASS	FEDERAL STP	FEDERAL OA	LOCAL	TOTAL	FY 2011 BEGINNING OA BALANCE	FY 2011 BEGINNING STP BALANCE
FY 2011 Apportionment OA FY 2011 Apportionment STP Starting Balance			\$1,211,052	\$1,211,052			\$939,481 \$1,211,052 \$2,150,533	\$878,327 \$1,211,052 \$2,089,379
N&S Frontage Roads 9E to 13E Yuma County	Reconstruction Construction Total	Urban Minor Arterial		\$1,100,000 \$1,100,000	\$2,300,000 \$2,350,000	\$3,450,000 \$3,450,000	\$1,050,533	\$1,038,846
Avenue E City of San Luis CBI Funded (if available)	Roadway widening Juan Sanchez Blvd. to Co. 14th					\$12,500,000		
4th Avenue Pavement City of Yuma Partial Funding ARRA Funded (if available)	4th Ave. Catalina Dr. to 1st Street Mill & Replace		\$1,654,800 \$1,654,800		\$193,100 \$193,100	\$1,847,900 \$1,847,900		
32nd Street Pavement City of Yuma Partial Funding ARRA Funded (if available)	32nd St. Catalina Dr. to Avenue 3E Mill & Replace		\$814,300 \$814,300		\$95,000 \$95,000	\$909,300 \$909,300		
LTAP	Total		\$5,000	\$5,000	\$0	\$5,000	\$1,045,533	\$1,033,846

NOTE: 9/23/2009 City of Yuma added 4th Avenue mill & replace project pending additional ARRA funding becoming available.

9/23/2009 City of Yuma added 32nd Street mill & replace project pending additional ARRA funding becoming available.

10/23/2009 YMPO added Avenue E widening project pending CBI funding becoming available.

YMPO YUMA METROPOLITAN PLANNING ORGANIZATION BRIDGE CONSTRUCTION/REPLACEMENT PROJECTS

FISCAL YEAR 2007

BRIDGE	LOCATION	ESTIMATED COST (X 1000)		
NUMBER		FEDERAL SHARE (94.3%)	COUNTY/CITY MATCH (5.7%)	TOTAL
8338	South Gila Canal @Avenue 7E	SHARE (94.5%)	MAICH (5.7%)	
0550	Bridge Replacement CoY	\$120	\$30	\$150
9270	County 17th St. @ Somerton Ave. Bridge Replacement CoS	\$283	\$17	\$300
9271	County 19th St. (F1/2) Main Drain Bridge Replacement YC	\$943	\$57	\$1,000
	Yuma County Load Rating In-Depth Bridge Inspection	\$226	\$14	\$240
TOTAL		\$1,572	\$118	\$1,690

Notes:

Project 9270 Added July 10, 2008 by TAC and July 31, 2008 by Executive Board.

The total project cost is \$300, and the Federal Share and Match Amount was changed from 80/20 respectively to 94.3/5.7 respectively.

Bridge inspection project added July 9, 2009 by TAC and July 30, 2009 by Executive Board

Funding available from supplemental ARRA Grant transfer from Table 3A (Round-About)

YMPO

YUMA METROPOLITAN PLANNING ORGANIZATION US BUREAU OF INDIAN AFFAIRS (BIA), PROJECTS ON THE COCOPAH AND QUECHAN RESERVATIONS

	, i i i i i i i i i i i i i i i i i i i	OTAL	and guild	511,011	\$ 400	\$270	\$510	\$0 \$0	\$0	\$1,180
IR3	County 14 to IR102	0.60	Pave, with curb and gutter	STP,BIA	\$0	\$0	\$220	\$0	\$0	\$220
	E. Cocopah- IR 24 (IR 22 to end of Rd)									
	E. Cocopah- IR 22 (Salt Cedar Ave)									
	E. Cocopah- IR 21 (Cottonwood Loop)									
	E. Cocopah- IR 20 (Cottonwood Dr)									
	W. Cocopah- IR2 Levee Rd east to MP 1.5									
	W. Cocopah- IR1 Co 15th to MP 0.8									
CIIR C.S. No 1	West & East Cocopah	3.70	Rubber Chip Sealing	BIA	\$0	\$270	\$0	\$0	\$0	\$270
FYIR 102 (1)	Fort Yuma Baseline Rd to Ironwood Dr	0.40	Grade, Pave and Canal Crossing	BIA	\$400	\$0	\$0	\$0	\$0	\$400
FYIR 10(1)	Fort Yuma Amerian Farm Road to Baseline Rd	0.50	Grade, Drain, Pave (.5) Overlay (.5)	BIA	\$0	\$0	\$290	\$0	\$0	\$290
NAME	LOCATION	IN MILES	WORK	SOURCE	2005-2006	2006-2007	2007-2008	2008-2009	2009-2010	
PROJECT	PROJECT	LENGTH	TYPE	FUND		ESTIM	ATED COST (X1000)	-	TOTAL

FISCAL YEARS 2007-2011

TRANSPORTATION ENHANCEMENT FUNDS, APPROVED PROJECTS

FISCAL YEARS 2007-2011

PROJECT	PROJECT	LENGTH	TYPE	SPONSOR	FUND	ESTIMATE (X100		
NAME	LOCATION	IN MILES	WORK	bronson	SOURCE	FEDERAL	LOCAL	TOTAL
Los Angeles Ave-	Arizona Ave. to							
Median/Path	Fresno St	0.75	Design &Construction	Town Wellton	Enh	\$492	\$31	\$523
Retention Basins	Hwy 95 Somerton	0.1	Construction	ADOT	Enh	\$604	\$36	\$640
Yuma Del Sol								
Multimodal Center	Gila St @ 3rd St	0.1	ROW Purchase & Design	City of Yuma	Enh	\$500	\$106	\$606
I-8 Landscaping	Colo Rvr Bdge to Winterhaven Dr TI	0.15	Construction	YMPO/Caltrans	Enh	\$280	\$40	\$320
Main Street	1st St. to Giss Parkway	0.5	Design &Construction	City of Yuma	Enh	\$500	\$1,126	\$1,626
Gateway Park	4th Ave to Penitentiary Ave. @ river	0.5	Design &Construction	City of Yuma	Enh	\$500	\$31	\$531
Yuma Crossing								
Pathway	Ave A to Prison Hill	1.5	Design & Construction	City of Yuma	Enh	\$500	\$30	\$530
US95 Somerton	Bingham Ave to		Design/					
Gateway	Somerton Canal	0.2	Construction/Scoping	ADOT	Enh	\$519	\$31	\$550
Pivot Point Project	Yuma Riverfront Area	0.2	Design and Construction	City of Yuma	Enh	\$750	\$450	\$1,200
Main Street: Somerton to Bingham-Somerton	South side of US 95 MP 12.05 to 12.3)	0.25-0.33	Design and Construction	City of Somerton	Enh	\$398	\$23	\$421
West Wetland Parkway	14th Avenue to 22nd							
Beautification "Finding Our Way	Avenue	0.8	Design and Construction	City of Yuma	Enh	\$500	\$445	\$945
Home" Directional System	Yuma's Downtown & Riverfront	2	Design and Construction	City of Yuma	Enh	\$500	\$50	\$550
	Total					\$6,043	\$2,399	\$8,442

Amended June 25, 2009 / Pivot Point Project reduced to \$1,200; Add Directional System

TRANSPORTATION COMMUNITY & SYSTEM PRESERVATION PILOT PROGRAM (TCSP)

TEA-21 SECTION 1221

PROJECT NAME	PROJECT LOCATION	AREA	TYPE FUND Estimated Cost (X1000) WORK SOURCE 2007 2008 2009 2010 2011		TOTAL					
New San Luis	LOCITION		workk	BOURCE	2007	2008	2007	2010	2011	
Port of Entry	Ave E @ Border	20 Acres	Design Port Facility	TCSP	\$500	\$0	\$0	\$0	\$0	\$500
T OIT OF LINUY	TOTAL		Design Fort Facility	1051	\$500	\$0	\$0	\$0 \$0	\$0	\$500 \$500
PROJECT	PROJECT	AREA	TYPE	FUND	Es	timated	Cost (2	X1000)		TOTAL
NAME	LOCATION		WORK	SOURCE	2007	2008	2009	2010	2011	
New San Luis II			Land Purchase							
Motor Carrier Port of			Infrastructure							
Entry	Ave E @ Border	20 Acres	Construction	TCSP	\$2,650	\$0	\$0	\$0	\$0	\$2,650
	TOTAL				\$2,650	\$0	\$0	\$0	\$0	\$2,650

COORDINATED BORDER INFRASTRUCTURE PROGRAM

TEA-21 SECTION 1119

PROJECT	PROJECT	LENGTH	TYPE	FUND	Estimated Cost (X1000)					TOTAL
NAME	LOCATION		WORK	SOURCE	2007	2008	2009	2010	2011	
San Luis Port of Entry Improvements to	A Street -2nd St to 10th St 10th St- A St to Cty 23rd	2.3 miles	Design Roadway R/W Acqusition	CBI Sec 1119	\$50 \$0	\$0 \$0	\$0 \$0	\$0 \$0	\$0 \$0	\$50 \$0
Adjoining Streets			Construction		\$950	\$0	\$0	\$0	\$0	\$950
	TOTAL					\$0	\$0	\$0	\$0	\$1,000

Note: Project total includes \$500,000 in State SETIF, \$1,000,000 in CBI funds, \$650,000 in 2004-2005 STP, and \$640,000 in City of San Luis Funds for total \$2,790,000. \$300,000 spent in FY02.

Projected 2006-2007 total project expenditures at \$1,750,000

YMPO YUMA METROPOLITAN PLANNING ORGANIZATION NON-FEDERAL AID PROJECTS (PROPOSED)

		FI	SCAL YEARS Fund	2007 - 2011		Estimated Cost			Total Designed
CIP Number	Project Leastion	Lanath		2007	2008	2009	2010	2011	Total Project Cost
CIP Number	Project Location	Length	Source	2007	2008	2009	2010	2011	Cost
1.9841-1	Low Flow Drainage Crossing Evaluation, Dome Valley		HURF	\$60,000	\$0	\$0	\$0	\$0	\$1,060,000
1.9041-1	Irrigation Culvert Replacement Program, Misc.		покг	\$00,000	эU	ф О	\$U	фU	\$1,000,000
1.9941-3	Locations		HURF	\$524,000	\$0	\$250,000	\$300,000	\$250,000	\$1,004,000
1.0041-0	Bridge Replacement, Ave 21E at Co. 7 ½ Str &		nem	\$524,000	φυ	\$250,000	\$500,000	\$250,000	ψ1,00 4 ,000
1.9941-4	Old Hwy @ Red Top (Fed aid)		HURF	\$260,000	\$200,000	\$0	\$0	\$0	\$2,000,000
	Intersection Improvements; Misc. locations; Ave D			+=00,000	+=00,000	+ •		+ •	+_,,
1.9941-8	@ Co. 15th Str,		HURF	\$50,000	\$250,000	\$250,000	\$0	\$250,000	\$250,000
	Avenue C Reconstruction, 8th Street to 1st Street								
1.9941-12	(ISTEA funds)	1 MILE	HURF	\$1,660,000	\$628,000	\$0	\$250,000	\$0	\$3,600,000
	Co. 8th Street and Somerton Avenue realignment								
1.9941-13	(HES funds)		HURF	\$135,000	\$0	\$0	\$0	\$0	\$790,000
	North and South Frontage road widening, Ave 9E								
1.9941-14	to Ave 13E	4 MILE	HURF	\$2,500,000	\$2,703,800	\$1,250,000	\$0	\$500,000	\$26,814,600
	Traffic Signal Installation Program (US Hwy 95 &			* 4 < 0, 00 0	±125.000	#1 95 000	#1 010 000	#1 95 000	A () A A A A
1.9941-15	Ave 11E & Ave G, jt. ADOT)		HURF	\$460,000	\$125,000	\$125,000	\$1,910,800	\$125,000	\$140,000
1 00 11 1	Fortuna Avenue Reconstruction, Phase II,		IIIDE	\$1,210,000	¢0.	\$0	¢125.000	¢0.	¢5 000 000
1.0041-1	Interstate 8 - 40th Street Co. 14th Street roadway project, Ave 7E to Ave	.5 MILE	HURF	\$1,310,000	\$0	\$0	\$125,000	\$0	\$5,260,000
1.0041-2	13E (Fed. ISTEA funds)	5 MILE	HURF	\$520,000	\$290,000	\$1,346,000	\$0	\$0	\$3,310,000
1.0041-2	Co. 8th Street, Avenue C to Avenue D (ISTEA	5 MILL	покг	\$320,000	\$290,000	\$1,540,000	3 0	ф О	\$3,310,000
1.0041-3	funds)	1 MILE	HURF	\$520,000	\$150,000	\$842,900	\$915,900	\$1,160,000	\$3,232,900
1.0041.0	City 5th Street Reconstruction, Avenue B to		nem	\$520,000	\$150,000	φ0 4 2,700	ψ)15,900	\$1,100,000	<i>40,202,000</i>
1.0241-1	Avenue C		HURF	\$137,000	\$0	\$0	\$440,000	\$0	\$3,400,000
	Co. 12th Street Reconstruction; Avenue 11E to Ave			+,		+ •	+ ,	+ •	<i>40,100,000</i>
1.0241-2	12E (Phase I)	1 MILE	HURF	\$694,000		\$1,000,000	\$0	\$1,000,000	\$3,950,000
1.0241-3	Street Lights; Avenue 2E & misc locations		HURF	\$70,000	\$50,000	\$0	\$500,000	\$0	\$155,000
	Co. 14th Street & intersection impr. Ave 4E, 5E,								
1.0241-4	Ave C & Somerton Avenue		HURF	\$1,566,000	\$270,000	\$0	\$0	\$0	\$1,790,000
	Co. 8th Street roadway, Avenue 36E to Avenue 37								
1.0341-1	E	1 MILE	HURF	\$250,000	\$0	\$0	\$0	\$0	\$300,000
1.0441-1	Co. 14th Street, Somerton Avenue to Avenue G	1.5 MILE	HURF	\$200,000	\$0	\$0	\$400,000	\$0	\$600,000
1.0441-2	Co. 15th Street, Avenue F to Avenue G	1 MILE	HURF	\$50,000	\$0	\$0	\$0	\$0	\$550,000
	Avenue 3E reconstruction, US Hwy 95 to Interstate			+				+	
1.0541-1	8	.5 MILE	HURF	\$100,000	\$0	\$0	\$0	\$200,000	\$1,000,000
4 00 44 4	Co. 8th Street, Avenue B to E. Main Canal road		HUDE	#200.000	¢.0	**	* ^	* ^	#000 000
1.0641-1	surface reconstruction	.6 MILE	HURF	\$300,000	\$0	\$0	\$0	\$0	\$800,000
TOTAL				¢11.266.000	¢4.666.000	¢5.062.000	¢4.041.700	¢2,495,000	\$C0.00C 5 00
TOTAL				\$11,366,000	\$4,666,800	\$5,063,900	\$4,841,700	\$3,485,000	\$60,006,500

FISCAL YEARS 2007 - 2011

TABLE 14: CITY OF YUMA NON-FEDERAL PROJECTS FISCAL YEARS 2007-2011

CIP	Project Name	Yr.	Fund	2007	2008	2009	2010	2011
No.								-
GRNT								
1.9757	Budget Authority Reserve	06-07	GRNT	\$500,000	\$500,000	\$500,000	\$500,000	\$2,500,000
1.9802	Main Street Reconstruction	06-07	GRNT	\$1,460,000	\$0	\$0	\$0	\$0
1.0015	Gateway Riverfront Park Project	06-07	GRNT	\$1,900,000	\$0	\$0	\$0	\$0
1.0017	Riverfront Development Grande Promenade	06-07	GRNT	\$0	\$480,000	\$0	\$0	\$0
1.0300	Multi-Modal Reconstruction	06-07	GRNT	\$3,000,000	\$0	\$0	\$0	\$0
5.9622	West Main Canal Multi-use Path	06-07	GRNT	\$0	\$0	\$0	\$500,000	\$0
5.0509	School Traffic Safety and Circulation Improvements	06-07	GRNT	\$50,000	\$50,000	\$50,000	\$50,000	\$50,000
5.0518	Orange Avenue Improvements and Beautification	06-07	GRNT	\$0	\$500,000	\$0	\$0	\$0
	Totals			\$6,910,000	\$1,530,000	\$550,000	\$1,050,000	\$2,550,000
OTHR								
1.9757	Budget Authority Reserve	06-07	OTHR	\$700,000	\$800,000	\$800,000	\$600,000	\$3,000,000
1.9913	Multi-Agency Visitor Center	07-08	OTHR	\$0	\$0	\$1,000,000	\$0	\$0
1.0017	Riverfront Development Grande Promenade	06-07	OTHR	\$60,000	\$0	\$0	\$0	\$0
1.0500	Downtown / I-8 Trailblazing & City Identification Imps.	06-07	OTHR	\$0	\$155,000	\$0	\$0	\$0
1.0503	Yuma Crossing Exhibit Master Plan	06-07	OTHR	\$25,000	\$0	\$0	\$0	\$0
5.9701	Avenue A - 16th St. to 24th St.	06-07	OTHR	\$699,000	\$0	\$0	\$0	\$0
5.9812	24th Street - Avenue 6E to Avenue 9E	06-07	OTHR	\$0	\$3,500,000	\$0	\$0	\$0
5.0401	Avenue 3E - Gila Ridge Rd. to 32nd St.	06-07	OTHR	\$4,300,000	\$2,200,000	\$0	\$0	\$0
5.0409	8th Street - East Main Canal to Avenue B	06-07	OTHR	\$300,000	\$0	\$0	\$0	\$0
5.0411	Automated Traffic Counting Addition to Signal System	06-07	OTHR	\$100,000	\$100,000	\$100,000	\$100,000	\$0
5.0510	Bus Stops, Bus Bays and Bus Shelters	06-07	OTHR	\$225,000	\$75,000	\$75,000	\$75,000	\$75,000
5.0517	24th St & Ave 31/2E - Ave 3E to 56th St	06-07	OTHR	\$1,044,000	\$0	\$0	\$2,000,000	\$2,000,000
5.0584	MCAS Sign & Signal Improvements	06-07	OTHR	\$1,035,000	\$1,000,000	\$1,000,000	\$0	\$0
9.9301	28th Street Storm Drainage	06-07	OTHR	\$1,200,000	\$0	\$1,000,000	\$0	\$1,000,000
	Totals			\$9,688,000	\$7,830,000	\$3,975,000	\$2,775,000	\$6,075,000
TWO%								
1.0003	Yuma Crossing Retail Compon./Canal Walk	06-07	TWO%	\$30,000	\$0	\$0	\$0	\$0
1.0011	Riverfront Development Master Planning	06-07	TWO%	\$28,000	\$0	\$0	\$0	\$0
1.0500	Downtown / I-8 Trailblazing & City Identification Imps.	06-07	TWO%	\$0	\$100,000	\$0	\$0	\$0
1.0601	Pivot Point	06-07	TWO%	\$75,000	\$250,000	\$900,000	\$0	\$0
3.9802	Parking Lot Maintenance Upgrades	06-07	TWO%	\$150,000	\$0	\$0	\$0	\$0
	Totals			\$283,000	\$350,000	\$900,000	\$0	\$0

HURF		Yr.	Fund	2007	2008	2009	2010	2011
1.9601	Soil Remediation Site	06-07	HURF	\$0	\$0	\$0	\$0	\$200,000
1.0012	Gila Street Extension	06-07	HURF	\$825,000	\$0	\$0	\$0	\$0
1.0025	West Wetlands Road	06-07	HURF	\$50,000	\$0	\$0	\$0	\$0
1.0508	East Mesa Facilities	06-07	HURF	\$0	\$0	\$0	\$40,000	\$0
2.9605	Central Drain Linear Park - Ave C to C ³ / ₄	12-13	HURF	\$0	\$0	\$0	\$0	\$0
2.9606	Avenue C ³ / ₄ Alignment Linear Park - 16th St to 24th St	10-11	HURF	\$0	\$0	\$0	\$0	\$49,000
2.9714	Thacker Lateral Park - 24th to 32nd St.	11-12	HURF	\$0	\$0	\$0	\$0	\$0
2.9715	Avenue B ¹ / ₂ Linear Park - 32nd to 36th St.	10-11	HURF	\$0	\$0	\$0	\$0	\$0
2.9716	Avenue C ¹ / ₂ & 28th Street Linear Park	13-14	HURF	\$0	\$0	\$0	\$0	\$0
5.8330	1st Avenue - Giss Pkwy to 12th Street	07-08	HURF	\$0	\$800,000	\$0	\$0	\$0
5.8903	23rd Avenue Widening	06-07	HURF	\$230,000	\$0	\$0	\$0	\$0
5.9205	12th to 16th Streets - 4th Ave to Ave "A"	06-07	HURF	\$150,000	\$0	\$0	\$0	\$0
5.9208	Catalina Drive - 32nd St. to 4th Ave.	06-07	HURF	\$55,000	\$0	\$0	\$550,000	\$0
5.9408	Maiden Lane & Gila Street - 1st St to Giss Pkwy	06-07	HURF	\$50,000	\$0	\$0	\$0	\$0
5.9506	Elks Lane - 24th Street to 14th Avenue	09-10	HURF	\$0	\$0	\$0	\$45,000	\$390,000
5.9510	Driveway Replacements	06-07	HURF	\$40,000	\$40,000	\$40,000	\$40,000	\$40,000
5.9511	Sidewalk Handicap Ramps	06-07	HURF	\$10,000	\$10,000	\$10,000	\$10,000	\$0
5.9602	1st Avenue - 16th Street to 12th Street	06-07	HURF	\$100,000	\$400,000	\$0	\$0	\$0
5.9609	Thacker Lateral Multi-Use Path (North)	12-13	HURF	\$0	\$0	\$0	\$0	\$0
5.9610	Thacker Lateral Multi-Use Path (South)	08-09	HURF	\$0	\$0	\$580,000	\$0	\$0
5.9710	3rd Street - Magnolia Ave to Ave B	07-08	HURF	\$0 \$0	\$40.000	\$380,000	\$0	\$0
5.9711	Sahuaro Estates Reconstruction	06-07	HURF	\$10.000	\$0	\$0	\$0	\$0
5.9714	Engler Avenue - 24th St. & E. Palo Verde St.	06-07	HURF	\$50.000	\$100.000	\$0	\$0	\$0
5.9715	29th Street between 4th Ave. & 8th Ave.	06-07	HURF	\$140,000	\$0	\$0	\$0	\$0
5.9753	New Fleet Services Maintenance Shop	06-07	HURF	\$100.000	\$50,000	\$0	\$0	\$0
5.9804	El Paseo Real Construction	10-11	HURF	\$0	\$0	\$0	\$0	\$202,000
5.9807	11th Street - 3rd Avenue to 2nd Avenue	06-07	HURF	\$70,000	\$0	\$0	\$0	\$0
5.9904	Street Lights - Infill/Growth	06-07	HURF	\$50,000	\$0	\$0	\$0	\$0
5.9906	Rancho Verde Subdivision Reconstruction	10-11	HURF	\$0	\$0	\$0	\$0	\$30,000
5.9910	14th Street - 1st Ave to 4th Ave	06-07	HURF	\$210,000	\$0	\$0 \$0	\$0 \$0	\$0
5.0411	Automated Traffic Counting Addition to Signal System	06-07	HURF	\$10,000	\$10,000	\$10,000	\$10,000	\$0
5.0412	3rd Avenue Realignment	14-15	HURF	\$0	\$0	\$0	\$0	<u>\$0</u>
5.0505	38th Ave. and U.S.B.R. Central Drain	08-09	HURF	\$0 \$0	\$0 \$0	\$50,000	\$200,000	\$0
5.0503	Trap Lane Safety Improvements	07-08	HURF	\$0 \$0	\$271,300	\$0 \$0	\$0	\$0
5.0512	Traffic Signal Upgrades	11-12	HURF	\$0 \$0	\$0	\$0 \$0	\$0 \$0	\$0
5.0566	52nd Street Construction	15-16	HURF	\$0 \$0	\$0 \$0	\$0 \$0	\$0 \$0	<u>\$0</u> \$0
5.0577	Major Intersection and Location Studies	06-07	HURF	\$0 \$0	\$100,000	\$0 \$0	\$100,000	<u>\$0</u> \$0
5.0578	Roadway Safety Improvements	08-09	HURF	\$0 \$0	\$100,000	\$0 \$0	\$250,000	<u>\$0</u> \$0
5.0578	Palo Verde Street Speed Control Improvements	06-07	HURF	\$0 \$0	\$0 \$0	\$0 \$0	\$141.600	<u>\$0</u> \$0
9.9319	Ext. Storm Sewer/Arena Dr/9th to 10th St	07-08	HURF	\$0 \$0	\$100,000	\$0 \$0	\$141,600	<u>\$0</u> \$0
9.9319		07-08	HURF	\$0 \$100,000	\$100,000	\$0 \$0	\$0 \$0	<u>\$0</u> \$0
	Fix Alley Drainage - 4th Avenue & Ave. A		HURF		\$0 \$0	\$0 \$0	\$0 \$0	<u>\$0</u> \$0
9.0401	Cibola Heights Stormwater Basin Improvements	06-07	HURF	\$15,000	\$0 \$0	\$0 \$0	\$0	<u>\$0</u> \$0
9.0500	Storm Water Drainage	06-07		\$260,000				
9.0501	Storm Water Lift Station Conversion	10-11	HURF	\$0	\$0	\$0	\$0	\$160,000
9.0502	Dunes Drainage Basin	06-07	HURF	\$10,000	\$0	\$90,000	\$5,000	\$0
	Totals			\$2,537,007	\$1,923,308	\$1,162,009	\$1,393,610	\$1,073,011

GEN		Yr.	Fund	2007	2008	2009	2010	2011
1.9913	Multi-Agency Visitor Center	07-08	GEN	\$0	\$550,000	\$0	\$0	\$0
1.0300	Multi-Modal Reconstruction	06-07	GEN	\$42,000	\$0	\$0	\$0	\$0
1.0501	New Downtown Redevelopment Initiative	06-07	GEN	\$50,000	\$28,000	\$0	\$0	\$0
1.0502	Downtown Wayfinder Initiative	08-09	GEN	\$0	\$0	\$100,000	\$0	\$0
2.9605	Central Drain Linear Park - Ave C to C ³ / ₄	12-13	GEN	\$0	\$0	\$0	\$0	\$0
2.9607	45th Avenue & Central Stub 1 Linear Parks	10-11	GEN	\$0	\$0	\$0	\$0	\$0
2.9704	South Valley Area Park	08-09	GEN	\$0	\$0	\$0	\$200,000	\$0
2.9711	Central Canal Park - Ave. B to E. Main Canal	11-12	GEN	\$0	\$0	\$0	\$0	\$0
2.9712	Central Drain Linear Park - Ave B to Ave C	10-11	GEN	\$0	\$0	\$0	\$0	\$70,000
2.9713	Central Canal Linear Park - Ave. C to Ave. D	07-08	GEN	\$0	\$20,000	\$0	\$0	\$0
2.9714	Thacker Lateral Park - 24th to 32nd St.	11-12	GEN	\$0	\$0	\$0	\$0	\$0
2.9715	Avenue B ¹ / ₂ Linear Park - 32nd to 36th St.	10-11	GEN	\$0	\$0	\$0	\$0	\$45,000
2.9716	Avenue C ¹ / ₂ & 28th Street Linear Park	13-14	GEN	\$0	\$0	\$0	\$0	\$0
2.0500	Kennedy Park Parking Lot Expansion	06-07	GEN	\$180,000	\$200,000	\$0	\$0	\$0
2.0506	Beautification of the Entry Way to the Readiness Center	07-08	GEN	\$0	\$20,000	\$183,820	\$0	\$0
2.0509	Stewart Vincent Wolfe Memorial Playground	06-07	GEN	\$50,000	\$0	\$0	\$0	\$0
3.9802	Parking Lot Maintenance Upgrades	06-07	GEN	\$100,000	\$350,000	\$350,000	\$350,000	\$350,000
4.0500	Emergency Vehicle Signal Pre-empt	06-07	GEN	\$0	\$54,000	\$54,000	\$0	\$54,000
	Totals			\$422,000	\$1,222,000	\$687,820	\$550,000	\$519,000

ROAD		Yr.	Fund	2007	2008	2009	2010	2011
1.9802	Main Street Reconstruction	06-07	ROAD	\$1,815,000	\$0	\$0	\$0	\$0
1.9908	Madison Avenue Reconstruction	06-07	ROAD	\$150,000	\$0	\$0	\$0	\$0
1.0017	Riverfront Development Grande Promenade	06-07	ROAD	\$0	\$60,000	\$0	\$0	\$0
5.8308	Arizona Ave - 16th Street to Palo Verde	06-07	ROAD	\$250,000	\$0	\$0	\$0	\$0
5.8312	4th Avenue Reconstruction	10-11	ROAD	\$0	\$0	\$0	\$0	\$500,000
5.8322	Arizona Avenue - 32nd to 40th Street	07-08	ROAD	\$0	\$120,000	\$0	\$0	\$0
5.8323	40th Street - Arizona Avenue to Avenue A	06-07	ROAD	\$0	\$500,000	\$0	\$0	\$0
5.8325	24th Street - Avenue B to Avenue C	06-07	ROAD	\$50,000	\$100,000	\$0	\$0	\$0
5.8326	Ave A - 40th St to Airport Loop Road	07-08	ROAD	\$0	\$50,000	\$0	\$0	\$0
5.8702	1st Street - Gila Street to Avenue C	06-07	ROAD	\$200,000	\$0	\$0	\$0	\$0
5.9108	28th St 4th Ave. to Alley West of Madison Ave.	09-10	ROAD	\$0	\$0	\$0	\$300,000	\$0
5.9203	36th Street Const 4th Ave to 8th Ave	11-12	ROAD	\$0	\$0	\$0	\$0	\$0
5.9211	Airport Loop Road, et al	06-07	ROAD	\$97,200	\$0	\$0	\$0	\$0
5.9404	Major Intersection Improvements	07-08	ROAD	\$0	\$180,000	\$0	\$0	\$0
5.9504	36th Street - Arizona Avenue to 4th Avenue	11-12	ROAD	\$0	\$0	\$0	\$0	\$0
5.9508	8th Avenue - 24th Street to 32nd Street	08-09	ROAD	\$0	\$0	\$135,000	\$0	\$0
5.9512	Right-of-Way Acquisition	06-07	ROAD	\$125,000	\$250,000	\$250,000	\$250,000	\$250,000
5.9618	16th Street - 45th Ave to Ave D	08-09	ROAD	\$0	\$0	\$2,900,000	\$0	\$0
5.9619	24th Street - Avenue C to Avenue D	06-07	ROAD	\$0	\$0	\$200,000	\$0	\$0
5.9622	West Main Canal Multi-use Path	06-07	ROAD	\$0	\$0	\$80,000	\$100,000	\$0
5.9628	Intersection Sight Distance	06-07	ROAD	\$200,000	\$200,000	\$100,000	\$100,000	\$100,000
5.9700	Pacific Avenue Sidewalks	06-07	ROAD	\$360,000	\$0	\$0	\$0	\$0
5.9702	Avenue A - 8th St. to 16th St.	06-07	ROAD	\$650,000	\$0	\$0	\$0	\$0
5.9705	Avenue A - 32nd St. to 36th St.	06-07	ROAD	\$75,000	\$0	\$0	\$0	\$0
5.9707	Giss Parkway Extension	08-09	ROAD	\$0	\$0	\$800,000	\$1,200,000	\$0
5.9713	East Palo Verde St Pacific Ave to Ave 21/2E	08-09	ROAD	\$0	\$0	\$495,000	\$1,575,000	\$0
5.9718	32nd Street Reconstruct Ave. B to Ave. C	06-07	ROAD	\$300,000	\$600,000	\$0	\$0	\$0
5.9719	40th Street Reconst Ave. A to Ave. B	09-10	ROAD	\$0	\$0	\$0	\$650,000	\$800,000
5.9720	32nd Street Reconstruct Ave. C to Ave. D	07-08	ROAD	\$0	\$250,000	\$200,000	\$0	\$0
5.9724	36th Street Construction - Ave, B to Ave, C	09-10	ROAD	\$0	\$0	\$0	\$285,000	\$400.000
5.9725	28th Street Construction - Ave. C to Ave. D	11-12	ROAD	\$0	\$0	\$0	\$0	\$0
5.9726	28th Street Constr Ave. B to Ave. C	06-07	ROAD	\$0	\$380,000	\$900,000	\$0	\$0
5.9728	Avenue C Reconstruction - 32nd to 40th Street	09-10	ROAD	\$0	\$0	\$0	\$300,000	\$700,000
5.9729	Avenue C Reconst 24th St. to 32nd St.	06-07	ROAD	\$300,000	\$0	\$0	\$0	\$0
5.9731	Avenue B Reconst 24th to 32nd Street	12-13	ROAD	\$0	\$0	\$0	\$0	\$0
5.9732	40th St. ROW Acquisition - Ave. C to Ave. D	11-12	ROAD	\$0	\$0	\$0	\$0	\$0
5.9733	40th St. ROW Acquisition - Ave. B to Ave. C	10-11	ROAD	\$0	\$0	\$0	\$0	\$600,000
5.9736	Avenue B ¹ / ₂ Construction - 32nd St. to 40th St.	11-12	ROAD	\$0	\$0	\$0	\$0	\$0
5.9737	Avenue C ¹ / ₂ Construction - 36th to 40th St.	13-14	ROAD	\$0	\$0	\$0	\$0	\$0
5.9739	Traffic Signal Install - Avenue C & 28th Street	10-11	ROAD	\$0	\$0	\$0	\$0	\$250,000
5.9806	Traffic Signal Interconnection	06-07	ROAD	\$315,000	\$0	\$0	\$0	\$0
5.9811	12th Street - 14th Avenue to Avenue B	07-08	ROAD	\$0	\$250,000	\$0	\$0	\$0
5.9907	Upgrade Traffic Signals w/Illumin. Signs	11-12	ROAD	\$0 \$0	\$0	\$0	\$0	\$0
5.9912	32nd Street - Avenue A to 8th Avenue	06-07	ROAD	\$100,000	\$0	\$0	\$0	\$0
5.9913	Arizona Avenue - 16th to Giss Pky	06-07	ROAD	\$400,000	\$400,000	\$0	\$0	\$0 \$0
5.9990	Traffic Signal Installation and Upgrades	06-07	ROAD	\$390,000	\$460,000	\$350,000	\$400,000	\$400,000
5.0005	28th Street - 8th Ave to 4th Ave	11-12	ROAD	\$0 \$0	\$0	\$0 \$0	\$0	\$0

ROAD		Yr.	Fund	2007	2008	2009	2010	2011
5.0008	56th Street - ASH to Ave 13E	12-13	ROAD	\$0	\$0	\$0	\$0	\$0
5.0104	Intersection Safety Upgrades	06-07	ROAD	\$100,000	\$0	\$0	\$0	\$0
5.0113	Avenue B Turn Lanes	10-11	ROAD	\$0	\$0	\$0	\$0	\$0
5.0200	Araby Road - I-8 West to 24th Street	06-07	ROAD	\$400,000	\$0	\$0	\$0	\$0
5.0401	Avenue 3E - Gila Ridge Rd. to 32nd St.	06-07	ROAD	\$150,000	\$0	\$0	\$0	\$0
5.0404	16th Street Corridor Study	06-07	ROAD	\$75,500	\$0	\$0	\$0	\$0
5.0405	4th Avenue - 32nd Street Corridor Study	06-07	ROAD	\$75,500	\$0	\$0	\$0	\$0
5.0406	Pacific Avenue Access Study & Implementation	08-09	ROAD	\$0	\$0	\$40,000	\$90,000	\$280,000
5.0408	24th Street - Ave 21/2E to Ave 3E	06-07	ROAD	\$60,000	\$0	\$775,000	\$0	\$0
5.0409	8th Street - East Main Canal to Avenue B	06-07	ROAD	\$445,000	\$0	\$0	\$0	\$0
5.0414	Avenue 7E Bridge Replacement	06-07	ROAD	\$30,000	\$0	\$0	\$0	\$0
5.0416	33rd Drive Extension	06-07	ROAD	\$340,000	\$0	\$0	\$0	\$0
5.0503	40th Street Bridge - Area Service Highway	10-11	ROAD	\$0	\$0	\$0	\$0	\$0
5.0507	Ave. B & 24th St. Intersection	06-07	ROAD	\$90,000	\$0	\$0	\$0	\$0
5.0508	'A' Canal Crossings	10-11	ROAD	\$0	\$0	\$0	\$0	\$100,000
5.0522	Expressways Access Studies	06-07	ROAD	\$154,000	\$255,000	\$223,000	\$143,000	\$0
5.0523	Avenue 6E Widening: 32nd Street to 40th Street	10-11	ROAD	\$0	\$0	\$0	\$0	\$500,000
5.0524	32nd Street & Pacific Avenue Improvements	08-09	ROAD	\$0	\$0	\$94,500	\$372,600	\$0
5.0525	32nd Street Widening - Avenue 3E to Avenue 5E	07-08	ROAD	\$0	\$420,000	\$0	\$0	\$0
5.0534	Avenue 8½E - 32nd St Expressway to 44th St	06-07	ROAD	\$60,000	\$0	\$0	\$300,000	\$400,000
5.0538	Avenue 7E - Gila Ridge Rd to 52nd St	14-15	ROAD	\$0	\$0	\$0	\$0	\$0
5.0548	Avenue 5½E Construction	11-12	ROAD	\$0	\$0	\$0	\$0	\$0
5.0552	East Yuma Freeway	06-07	ROAD	\$100,000	\$0	\$0	\$0	\$0
5.0554	Giss Parkway - 4th Avenue to I-8	07-08	ROAD	\$0	\$450,000	\$0	\$0	\$0
5.0564	45th Avenue - 5th St to 28th St	06-07	ROAD	\$470,000	\$0	\$0	\$0	\$0
5.0566	52nd Street Construction	15-16	ROAD	\$0	\$0	\$0	\$0	\$0
5.0575	16th Street Widening - 6th Avenue to 13th Avenue	12-13	ROAD	\$0	\$0	\$0	\$0	\$0
5.0576	24th Street / Avenue B Corridor Studies	11-12	ROAD	\$0	\$0	\$0	\$0	\$0
5.0577	Major Intersection and Location Studies	06-07	ROAD	\$0	\$0	\$100,000	\$0	\$100,000
5.0578	Roadway Safety Improvements	08-09	ROAD	\$0	\$0	\$250,000	\$0	\$0
5.0582	Expressways Access Studies	08-09	ROAD	\$0	\$0	\$154,000	\$255,000	\$223,000
9.9301	28th Street Storm Drainage	06-07	ROAD	\$130,000	\$0	\$0	\$0	\$0
9.9400	The Manors Storm Sewer System	09-10	ROAD	\$0	\$0	\$0	\$0	\$0
9.9401	8th Avenue Storm Sewer Extension	09-10	ROAD	\$0	\$0	\$0	\$40,000	\$0
9.0100	Araby Road Drainage Improvements	06-07	ROAD	\$42,000	\$0	\$0	\$0	\$0
9.0101	Stormwater NPDES Permit	06-07	ROAD	\$125,000	\$136,000	\$100,000	\$184,000	\$0
	Totals			\$8,628,214	\$5,065,016	\$8,150,518	\$6,548,620	\$5,607,022

CDBG		Yr.	Fund	2007	2008	2009	2010	2011
1.0300	Multi-Modal Reconstruction	06-07	CDBG	\$100,000	\$0	\$0	\$0	\$0
	Totals			\$100,000	\$0	\$0	\$0	\$0
SUF								
8.9502	Manhole Rehabilitation/Reconstruction	06-07	SUF	\$0	\$200,000	\$200,000	\$200,000	\$200,000
	Totals			\$0	\$200,000	\$200,000	\$200,000	\$200,000
PBSF								
4.0503	Land Acquisition for all current Fire Facility Projects	06-07	PBSF	\$2,250,000	\$1,250,000	\$312,500	\$350,000	\$0
	Totals			\$2,250,000	\$1,250,000	\$312,500	\$350,000	\$0
UNF								
1.9601	Soil Remediation Site	06-07	UNF	\$135,000	\$0	\$0	\$0	\$0
2.0001	Smucker Park Improvements	06-07	UNF	\$0	\$0	\$150,000	\$500,000	\$0
2.0504	Shade Structures	06-07	UNF	\$120,000	\$120,000	\$0	\$0	\$0
5.9102	16th Street Right Turn Lane @ Avenue B	10-11	UNF	\$0	\$0	\$0	\$0	\$325,000
5.9716	8th Street and Main Street Paving	14-15	UNF	\$0	\$0	\$0	\$0	\$0
5.9723	36th Street Construction - Ave. C to Ave. D	11-12	UNF	\$0	\$0	\$0	\$0	\$200,000
5.9734	Avenue D Bike Path	13-14	UNF	\$0	\$0	\$0	\$0	\$0
5.9744	Avenue D ROW Acquisition - 32nd St. to 40th St.	12-13	UNF	\$0	\$0	\$0	\$0	\$0
5.9745	Avenue C ¹ / ₂ Bike Path	10-11	UNF	\$0	\$0	\$0	\$0	\$85,000
5.9990	Traffic Signal Installation and Upgrades	06-07	UNF	\$0	\$0	\$0	\$350,000	\$350,000
5.0302	Palo Verde Street Construction	10-11	UNF	\$0	\$0	\$0	\$0	\$140,000
5.0540	Avenue 91/2E - 32nd St to 40th St	16-17	UNF	\$0	\$0	\$0	\$0	\$0
5.0541	Avenue 9E Construction	18-19	UNF	\$0	\$0	\$0	\$0	\$0
5.0542	Avenue 10E Widening	07-08	UNF	\$0	\$0	\$0	\$0	\$0
5.0546	Avenue 41/2E - 32nd St Expressway to 44th St	14-15	UNF	\$0	\$0	\$0	\$0	\$0
5.0547	Avenue 4E - Gila Ridge Rd to Yuma Expressway	14-15	UNF	\$0	\$0	\$0	\$0	\$0
5.0548	Avenue 5½E Construction	11-12	UNF	\$0	\$0	\$0	\$0	\$0
5.0549	Avenue 5E - 16th St Expressway to Yuma Expressway	14-15	UNF	\$0	\$0	\$0	\$0	\$0
5.0551	Avenue 71/2E - 32nd St Expressway to 56th St	10-11	UNF	\$0	\$0	\$0	\$0	\$1,325,000
5.0552	East Yuma Freeway	06-07	UNF	\$0	\$0	\$0	\$0	\$310,900,000
5.0562	40th Street - Avenue B to Avenue D	15-16	UNF	\$0	\$0	\$0	\$0	\$0
5.0564	45th Avenue - 5th St to 28th St	06-07	UNF	\$0	\$0	\$0	\$0	\$17,220,000
5.0581	4th Avenue Integrated Corridor	10-11	UNF	\$0	\$0	\$0	\$0	\$1,460,400
	Totals			\$257,007	\$122,008	\$152,009	\$852,010	\$332,007,411

BOND		Yr.	Fund	2007	2008	2009	2010	2011
1.9757	Budget Authority Reserve	06-07	BOND	\$3,100,000	\$2,000,000	\$2,000,000	\$2,000,000	\$5,000,000
1.9910	Downtown Parking Structure(s)	06-07	BOND	\$0	\$0	\$3,840,000	\$0	\$0
1.0002	East Wetlands	06-07	BOND	\$970,000	\$0	\$0	\$0	\$0
2.9704	South Valley Area Park	08-09	BOND	\$0	\$0	\$2,000,000	\$0	\$2,300,000
3.0500	Deyo Complex Adapative Re-use	06-07	BOND	\$17,880,000	\$0	\$0	\$0	\$0
4.9401	Public Safety Training Facility	06-07	BOND	\$4,177,750	\$0	\$0	\$0	\$0
4.9601	Fire Station 6 (B) - Avenue C and 32nd St.	06-07	BOND	\$2,680,000	\$0	\$0	\$0	\$0
4.9602	Fire Station A - 32nd St. & Avenue 4E	07-08	BOND	\$0	\$212,500	\$2,325,000	\$0	\$0
4.9605	Fire Station E - I-8 and Fortuna Road	10-11	BOND	\$0	\$0	\$0	\$0	\$265,600
4.9607	Fire Station C - Avenue C and 8th Street	13-14	BOND	\$0	\$0	\$0	\$0	\$0
4.9903	Fire Station D - 40th Street & Avenue 8E	07-08	BOND	\$0	\$244,375	\$2,643,750	\$0	\$0
4.0402	Fire Station I	11-12	BOND	\$0	\$0	\$0	\$0	\$0
5.8312	4th Avenue Reconstruction	10-11	BOND	\$0	\$0	\$0	\$0	\$0
5.8323	40th Street - Arizona Avenue to Avenue A	06-07	BOND	\$0	\$0	\$800,000	\$4,500,000	\$0
5.8325	24th Street - Avenue B to Avenue C	06-07	BOND	\$0	\$0	\$1,080,000	\$0	\$0
5.8702	1st Street - Gila Street to Avenue C	06-07	BOND	\$1,000,000	\$4,500,000	\$0	\$0	\$0
5.9105	Magnolia Avenue, et al	06-07	BOND	\$1,090,000	\$0	\$0	\$0	\$0
5.9205	12th to 16th Streets - 4th Ave to Ave "A"	06-07	BOND	\$0	\$700,000	\$500,000	\$0	\$0
5.9207	Camino Alameda, et al (Casa Mañana)	06-07	BOND	\$500,000	\$1,000,000	\$0	\$0	\$0
5.9209	17th to 19th Streets - 5th Ave to Ave A	06-07	BOND	\$2,500,000	\$0	\$0	\$0	\$0
5.9401	Villa Hermosa No. 2	06-07	BOND	\$1,800,000	\$0	\$0	\$0	\$0
5.9402	32nd Street - 4th Avenue to Avenue B	06-07	BOND	\$3,800,000	\$2,776,393	\$0	\$0	\$0
5.9408	Maiden Lane & Gila Street - 1st St to Giss Pkwy	06-07	BOND	\$0	\$0	\$475,000	\$0	\$0
5.9504	36th Street - Arizona Avenue to 4th Avenue	11-12	BOND	\$0	\$0	\$0	\$0	\$0
5.9507	20th Street - Avenue B to Avenue C	06-07	BOND	\$1,300,000	\$0	\$0	\$0	\$0
5.9512	Right-of-Way Acquisition	06-07	BOND	\$15,000,000	\$0	\$0	\$0	\$0
5.9609	Thacker Lateral Multi-Use Path (North)	12-13	BOND	\$0	\$0	\$0	\$0	\$0
5.9701	Avenue A - 16th St. to 24th St.	06-07	BOND	\$3,355,000	\$0	\$0	\$0	\$0
5.9702	Avenue A - 8th St. to 16th St.	06-07	BOND	\$0	\$3,100,000	\$600,000	\$0	\$4,550,000
5.9705	Avenue A - 32nd St. to 36th St.	06-07	BOND	\$0	\$2,250,000	\$0	\$0	\$0
5.9707	Giss Parkway Extension	08-09	BOND	\$0	\$0	\$0	\$0	\$11,450,000
5.9711	Sahuaro Estates Reconstruction	06-07	BOND	\$910,000	\$0	\$0	\$0	\$0
5.9714	Engler Avenue - 24th St. & E. Palo Verde St.	06-07	BOND	\$0	\$0	\$1,800,000	\$0	\$0
5.9718	32nd Street Reconstruct Ave. B to Ave. C	06-07	BOND	\$0	\$0	\$0	\$6,000,000	\$0
5.9719	40th Street Reconst Ave. A to Ave. B	09-10	BOND	\$0	\$0	\$0	\$0	\$0
5.9720	32nd Street Reconstruct Ave. C to Ave. D	07-08	BOND	\$0	\$0	\$0	\$0	\$0
5.9724	36th Street Construction - Ave. B to Ave. C	09-10	BOND	\$0	\$0	\$0	\$0	\$2,700,000
5.9725	28th Street Construction - Ave. C to Ave. D	11-12	BOND	\$0	\$0	\$0	\$0	\$0
5.9728	Avenue C Reconstruction - 32nd to 40th Street	09-10	BOND	\$0	\$0	\$0	\$5,585,000	\$300,000
5.9729	Avenue C Reconst 24th St. to 32nd St.	06-07	BOND	\$0	\$0	\$900,000	\$0	\$5,550,000
5.9736	Avenue B ¹ / ₂ Construction - 32nd St. to 40th St.	11-12	BOND	\$0	\$0	\$0	\$0	\$0
5.9737	Avenue C ¹ / ₂ Construction - 36th to 40th St.	13-14	BOND	\$0	\$0	\$0	\$0	\$0
5.9753	New Fleet Services Maintenance Shop	06-07	BOND	\$0	\$0	\$9,000,000	\$8,450,000	\$0
5.9811	12th Street - 14th Avenue to Avenue B	07-08	BOND	\$0	\$800,000	\$4,400,000	\$0	\$3,600,000
5.9812	24th Street - Avenue 6E to Avenue 9E	06-07	BOND	\$8,050,000	\$4,200,000	\$2,920,000	\$0	\$0
5.0005	28th Street - 8th Ave to 4th Ave	11-12	BOND	\$0	\$0	\$0	\$0	\$0
5.0008	56th Street - ASH to Ave 13E	12-13	BOND	\$0	\$0	\$0	\$0	\$0

BOND		Yr.	Fund	2007	2008	2009	2010	2011
5.0301	Traffic Signal System Implementation	06-07	BOND	\$130,000	\$200,000	\$200,000	\$200,000	\$200,000
5.0401	Avenue 3E - Gila Ridge Rd. to 32nd St.	06-07	BOND	\$0	\$1,650,000	\$0	\$0	\$0
5.0403	Pavement Replacement	06-07	BOND	\$500,000	\$300,000	\$600,000	\$0	\$300,000
5.0506	34th Drive and U.S.B.R. Central Drain	07-08	BOND	\$0	\$70,000	\$240,000	\$0	\$0
5.0517	24th St & Ave 31/2E - Ave 3E to 56th St	06-07	BOND	\$1,000,000	\$4,006,000	\$0	\$6,936,000	\$13,989,000
5.0518	Orange Avenue Improvements and Beautification	06-07	BOND	\$260,000	\$1,968,000	\$0	\$0	\$0
5.0523	Avenue 6E Widening: 32nd Street to 40th Street	10-11	BOND	\$0	\$0	\$0	\$0	\$0
5.0525	32nd Street Widening - Avenue 3E to Avenue 5E	07-08	BOND	\$0	\$0	\$3,810,000	\$0	\$0
5.0528	24th Street - North Frontage Road Widening	14-15	BOND	\$0	\$0	\$0	\$0	\$0
5.0529	32nd Street Expressway Construction	15-16	BOND	\$0	\$0	\$0	\$0	\$0
5.0530	36th Street - Ave 31/2E to Ave 6E & Ave 7E to Ave 10E	14-15	BOND	\$0	\$0	\$0	\$0	\$0
5.0532	40th Street - Ave 31/2E to Ave 10E	13-14	BOND	\$0	\$0	\$0	\$0	\$0
5.0533	Frontage Road - Ave 9E to Ave 11E	06-07	BOND	\$1,080,000	\$7,000,000	\$1,000,000	\$6,020,000	\$0
5.0534	Avenue 8½E - 32nd St Expressway to 44th St	06-07	BOND	\$0	\$0	\$0	\$0	\$2,400,000
5.0535	Avenue 8E - 32nd St Expressway to 56th St	06-07	BOND	\$3,100,000	\$0	\$0	\$11,302,000	\$0
5.0536	16th Street Expressway - Ave 2E to Ave 10E	15-16	BOND	\$0	\$0	\$0	\$0	\$0
5.0537	Yuma Expressway	15-16	BOND	\$0	\$0	\$0	\$0	\$0
5.0538	Avenue 7E - Gila Ridge Rd to 52nd St	14-15	BOND	\$0	\$0	\$0	\$0	\$0
5.0539	Avenue 7E - 32nd St Expressway to 56th St	14-15	BOND	\$0	\$0	\$0	\$0	\$0
5.0542	Avenue 10E Widening	07-08	BOND	\$0	\$4,000,000	\$0	\$0	\$0
5.0544	4th Avenue Corridor Construction	10-11	BOND	\$0	\$0	\$0	\$0	\$10,900,000
5.0554	Giss Parkway - 4th Avenue to I-8	07-08	BOND	\$0	\$0	\$3,400,000	\$0	\$0
5.0566	52nd Street Construction	15-16	BOND	\$0	\$0	\$0	\$0	\$0
5.0574	16th Street & 4th Avenue Intersection Improvements	06-07	BOND	\$3,000,000	\$2,000,000	\$0	\$8,875,000	\$0
5.0575	16th Street Widening - 6th Avenue to 13th Avenue	12-13	BOND	\$0	\$0	\$0	\$0	\$0
5.0584	16th Street Widening	06-07	BOND	\$2,170,000	\$6,430,000	\$0	\$0	\$0
9.9301	28th Street Storm Drainage	06-07	BOND	\$3,700,000	\$2,400,000	\$2,400,000	\$0	\$0
	Totals			\$83,056,764	\$51,811,284	\$46,937,768	\$59,872,020	\$63,508,622

DD		Yr.	Fund	2007	2008	2009	2010	2011
1.9757	Budget Authority Reserve	06-07	DD	\$1,500,000	\$200,000	\$200,000	\$200,000	\$1,000,000
5.0104	Intersection Safety Upgrades	06-07	DD	\$22,500	\$0	\$0	\$0	\$0
5.0599	Traffic Impact Analysis Studies	06-07	DD	\$100,000	\$100,000	\$100,000	\$100,000	\$100,000
	Totals			\$2,122,500	\$800,000	\$800,000	\$800,000	\$1,600,000
PRO								
2.9602	Yuma Valley Area Park	06-07	PRO	\$370,000	\$0	\$0	\$0	\$0
5.8325	24th Street - Avenue B to Avenue C	06-07	PRO	\$0	\$0	\$3,420,000	\$0	\$0
	Totals			\$370,000	\$0	\$3,420,000	\$0	\$0
RCX								
3.9802	Parking Lot Maintenance Upgrades	06-07	RCX	\$150,000	\$250,000	\$300,000	\$0	\$0
CIT								
1.9604	Annex./Economic Development Improvements	06-07	CIT	\$400,000	\$200,000	\$200,000	\$200,000	\$200,000
				\$400,000	\$200,000	\$200,000	\$200,000	\$200,000
IMPD								
1.0568	Improvement District No. 68 - Castle Dome Ave.	06-07	IMPD	\$3,300,000	\$0	\$0	\$0	\$0
5.8703	Del Oro Reconstruction, et al	07-08	IMPD	\$0	\$150,000	\$550,000	\$0	\$0
8.9800	Cemetery/Main Street - 6th-7th Streets	10-11	IMPD	\$0	\$0	\$0	\$0	\$0
9.9316	Storm Water Drainage - Del Oro Estates	11-12	IMPD	\$0	\$0	\$0	\$0	\$0
	Totals			\$3,300,000	\$150,000	\$550,000	\$0	\$0
IMPCT						· · · ·		
1.9757	Budget Authority Reserve	06-07	IMPCT	\$3,000,000	\$0	\$0	\$0	\$0
5.9718	32nd Street Reconstruct Ave. B to Ave. C	06-07	IMPCT	\$300,000	\$600,000	\$0	\$0	\$0
5.9720	32nd Street Reconstruct Ave. C to Ave. D	07-08	IMPCT	\$0	\$400,000	\$0	\$0	\$0
5.9722	Avenue B ¹ / ₂ Construction - 28th St. to 32nd St.	10-11	IMPCT	\$0	\$0	\$0	\$0	\$0
5.9726	28th Street Constr Ave. B to Ave. C	06-07	IMPCT	\$0	\$0	\$300,000	\$0	\$0
5.9729	Avenue C Reconst 24th St. to 32nd St.	06-07	IMPCT	\$300,000	\$0	\$0	\$0	\$0
5.9731	Avenue B Reconst 24th to 32nd Street	12-13	IMPCT	\$0	\$0	\$0	\$0	\$0
5.9741	Traffic Signal - Ave B½ & 32nd Street	06-07	IMPCT	\$0	\$0	\$0	\$240,000	\$0
5.9742	Traffic Signal Install Ave. B & 36th St.	11-12	IMPCT	\$0	\$0	\$0	\$0	\$0
5.9812	24th Street - Avenue 6E to Avenue 9E	06-07	IMPCT	\$750,000	\$0	\$0	\$0	\$0
5.9990	Traffic Signal Installation and Upgrades	06-07	IMPCT	\$400,000	\$400,000	\$0	\$0	\$0
5.0503	40th Street Bridge - Area Service Highway	10-11	IMPCT	\$0	\$0	\$0	\$0	\$0
5.0508	'A' Canal Crossings	10-11	IMPCT	\$0	\$0	\$0	\$0	\$0
5.0516	Roadways Plan Alignment Studies	06-07	IMPCT	\$260,000	\$0	\$0	\$0	\$0
	Totals			\$5,010,000	\$1,400,000	\$300,000	\$240,000	\$0
	Grand Totals			\$116,856,278	\$69,038,600	\$60,447,106	\$68,282,640	\$407,733,044

YMPO YUMA METROPOLITAN PLANNING ORGANIZATION POSSIBLE JOINT NON-FEDERAL AID PROJECTS

FISCAL YEARS 2007-2011

	CITIES OF YUMA, S	OMERTON AND SAN LU	JIS, WELLTON, YUMA COUNTY, AN	D THE ARIZONA DE	PARTMEN	NT OF TH	RANSPO	RTATIO	DN	
PROJECT	PROJECT	LENGTH	TYPE	FUND	ESTIMATED COST (X1000)					TOTAL
NAME	LOCATION	IN MILES	WORK	SOURCE	2007	2008	2009	2010	2011	
US95	At Avenue A	0.1	Intersection Improvment	COY/ADOT	\$2,870	\$0	\$0	\$0	\$0	\$2,870
US95	28th St	0.1	Traffic Signal	COY/ADOT	\$255	\$0	\$0	\$0	\$0	\$255
US95	20th St	0.1	Intersection improvement	COY/ADOT	\$160	\$0	\$0	\$0	\$0	\$160
US95	11E	0.1	Traffic Signal	YCo/ADOT	\$0	\$150	\$0	\$0	\$0	\$150
US95	9E	0.1	Traffic Signal	YCo/ADOT	\$0	\$0	\$150	\$0	\$0	\$150
		TOTAL			\$3,285	\$150	\$150	\$0	\$0	\$3,585

SMALL COMMUNITY ASSISTANCE FUNDS

JURISDICTION	FY 2006	FY 2007	FY 2007	FY 2007
	Balance as of 6/30/06	Estimated Expenditures	ALLOCATION*	AVAILABILITY
CITY OF SAN LUIS	\$7,650	\$0	\$7,604	\$15,254
CITY OF SOMERTON	\$9,456	\$0	\$4,728	\$14,184
TOWN OF WELLTON	\$14,865	\$0	\$2,668	\$17,533
TOTAL PROGRAM	\$31,971	\$0	\$15,000	\$46,971

*Based on \$2000 Base + 2000 Population Distribution. San Luis 62.24%, Somerton 30.32%, and Wellton 7.42% of \$9000

CITY OF SOMERTON, PROPOSED NON-FEDERAL AID PROJECTS (AND MATCH)

PROJECT	PROJECT	LENGTH	TYPE	FUND		ESTIMAT	TED COST	(X1000)		TOTAL
NAME	LOCATION	IN MILES	WORK	SOURCE	2007	2008	2009	2010	2011	
Avenue B.	Intersection County 15th		Widen and Reconstruct	HURF*	\$0	\$0	\$0	\$0	\$300	\$300
Somerton Ave.	Jefferson St. to County 15th	0.5	Bury Canal, Reconstruct, C&G, SW,	HURF*	\$0	\$0	\$1,300	\$0	\$0	\$1,300
Somerton Ave.	Main St. to Jefferson St.	0.5	Widen and Reconstruct	HURF*	\$0	\$0	\$0	\$97	\$1,360	\$1,457
C.Chavez @ Ave F	US95-C.Chavez Ave. to Fulton	0.35	Intersection Improvement	HURF*	\$0	\$0	\$0	\$0	\$1,122	\$1,122
			Toler Lateral Canal No. 9270,							
Somerton Ave.	Intersection County 17th		Reconstruct Bridge	HURF*	\$0	\$0	\$0	\$300	\$0	\$300
										\$0
	TOTAL \$0 \$0 \$1,300 \$397 \$2,782 \$4,479							\$4,479		

* Match to STP funds

CITY OF SAN LUIS, PROPOSED NON-FEDERAL AID PROJECTS

FISCAL YEARS 2007-2011

PROJECT	PROJECT	LENGTH	ТҮРЕ	FUND	ES	ТІМАТ	ED COS	ST (X10	00)	TOTAL
NAME	LOCATION	IN MILES	WORK	SOURCE	2007	2008	2009	2010	2011	TOTAL
		II (MILLS	C&G, SWK, PAVMT, STM	BOORCE	2007	2000	2007	2010	2011	
SECOND STREET	E STREET TO A STREET	0.68	SWR	HURF	\$0	\$0	\$371	\$0	\$0	\$371
		0.00	C&G, SWK, PAVMT, STM	mena	<i>\</i>	φū	<i>QUT</i> 1	40	40	<i>QU/2</i>
CESAR CHAVEZ	E STREET TO A STREET	0.68	SWR	HURF	\$0	\$0	\$0	\$371	\$0	\$371
	1ST STREET TO 2TH									
A STREET	STREET	0.06	C&G, PAVMT AND SWK	HURF	\$0	\$4	\$0	\$0	\$9	\$13
	1ST STREET TO 4TH									
B STREET	STREET	0.18	C&G ,PAVMT AND SWK	HURF	\$0	\$0	\$0	\$0	\$62	\$62
	1ST STREET TO 4TH									
C STREET	STREET	0.18	C&G ,PAVMT AND SWK	HURF	\$0	\$20	\$0	\$0	\$62	\$82
	1ST STREET TO 4TH									
D STREET	STREET	0.16	C&G, PAVMT AND SWK	HURF	\$0	\$0	\$18	\$0	\$58	\$76
	1ST STREET TO 4TH									
E STREET	STREET	0,15	C&G , PAVMT AND SWK	HURF	\$0	\$0	\$0	\$16	\$53	\$69
ARCHIBALD AVE	A STREET TO F STREET	0.39	C&G AND SWK	HURF	\$0	\$0	\$0	\$0	\$166	\$166
	E ST TO JUAN SANCHEZ									
MESA AVE	BVD	0.13	C&G AND SWK	HURF	\$0	\$0	\$0	\$0	\$54	\$54
MESA AVE	C ST TO E ST	0.12	C&G AND SWK	HURF	\$0	\$0	\$0	\$0	\$46	\$46
	ARCHIBOLD AV TO									
E STREET	MESA AV	0.05	C&G AND SWK	HURF	\$0	\$0	\$0	\$0	\$21	\$21
F STREET	MAIN ST TO MESA AV	0.07	C&G AND SWK	HURF	\$0	\$0	\$0	\$0	\$28	\$28
JUAN SANCHEZ BLVD	US 95 TO 4TH AVENUE	0.4	C&G SW AND PAVMT	HURF	\$400	\$0	\$0	\$0	\$0	\$400
	MAIN ST TO									
JUAN SANCHEZ BLVD	ESCONDIDO ST	0.12	C&G AND SWK	HURF	\$0	\$0	\$0	\$0	\$42	\$42
TOTAL					\$400	\$24	\$389	\$387	\$601	\$1,801

TOWN OF WELLTON, PROPOSED NON-FEDERAL AID PROJECTS

FISCAL YEARS 2007-2011										
PROJECT	PROJECT	LENGTH	TYPE	FUND	ESTIMATED COST (X1000)					TOTAL
NAME	LOCATION	IN MILES	WORK	SOURCE	2007	2008	2009	2010	2011	
11th STREET	271/2 AVE TO WILLIAMS STREET	1.50	PAVEMENT	CDBG	\$86	\$0	\$0	\$0	\$0	\$86
LOS ANGLES AVE	COYOTE WASH TO MOHAWK BLVD	0.75	SIDEWALK	CDBG	\$0	\$99	\$0	\$0	\$0	\$99
COYOTE BRIDGE	LOS ANGLES AVE	0.02	RETROFIT	CDBG	\$0	\$0	\$100	\$0	\$0	\$100
RR CROSSING	DOME STREET AND RR	0.02	CONSTRUCTION	UNK	\$0	\$0	\$0	\$125	\$0	\$125
LOS ANGLES AVE	BUSINESS FRONTAGE ROAD	2.00	PAVEMENT	UNK	\$0	\$0	\$0	\$0	\$300	\$300
RR CROSSING	WILLIAMS ST RR	0.02	CONSTRUCTION	UNK		\$25,000				\$25,000
I8 EXCHANGE	WILLIAMS ST RR	0.50	CONSTRUCTION	UNK						
TOTAL					\$86	\$25,099	\$100	\$125	\$300	\$25,710

FISCAL YEARS 2007-2011

FOREST SERVICE AND NATIONAL PARK SERVICE

04/08/2008			PROPOSED 2009 F		GHWAY PR	ROGRAM				
Appendix 2				ARIZONA /EN-YEAR						
Арреник 2	1		FISCAL YEAR	FY09	FY10	FY11	FY12	FY13	FY14	FY15
			ALLOCATION	\$8,800,000	\$8,800,000	\$8,800,000	\$8,800,000	\$8,800,000	\$8,800,000	\$8,800,000
PROJECT	ROUTE NAME	TYPE OF VORK	*ACTUAL/PROP. BAL.BORROW/(LOAN)S	(\$4,150,000)						
			"ACTUAL LOANS or (REPAYMENTS)	\$0	\$0	\$0	\$0	\$0	\$0	\$0
			CARRYOVER & ROLLUP TOTAL AVAILABLE	\$72,148 \$4,722,148	\$22,148 \$8,822,148	\$22,148 \$8,822,148	\$22,148 \$8,822,148	\$6,622,148 \$15,422,148	\$5,222,148 \$14,022,148	\$2,322,148 \$11,122,148
ALL ROUTES ALL ROUTES FH 49-1(0) TBD ALL ROUTES	STATEWIDE STATEWIDE APACHE - ROOSEVELT DAM TBD STATEWIDE	PE-03 CE-03 RETAINING VALL R TBD CONTINGENCIES		\$150,000 \$1,250,000 \$200,000 \$2,600,000 \$500,000				acing Earmark		\$11,122,1 1 0
ALL ROUTES ALL ROUTES AZ PFH 43-1(3) AZ PFH 49-1(1) ALL ROUTES	STATEWIDE STATEWIDE SUNRISE PARK-BIG LAKE APACHE - ROOSEVELT DAM STATEWIDE	PE-10 CE-10 3.0 MI GRADING, DF RETAINING VALL R CONTINGENCIES	BAINAGE, AND PAYING EPAIR		\$900,000 \$900,000 \$4.600,000 \$2.000,000 \$400,000					
ALL ROUTES ALL ROUTES AZ PFH 43-1(4) ALL ROUTES	STATEWIDE STATEWIDE SUNRISE PARK-BIG LAKE STATEWIDE	PE-11 CE-11 3.0 MI PAYING CONTINGENCIES				\$900,000 \$900,000 \$6.600.000 \$400,000	< FY10 B	ackup		
ALL ROUTES ALL ROUTES ALL ROUTES	STATEVIDE STATEVIDE STATEVIDE	PE-12 CE-12 CONTINGENCIES					\$900,000 \$900,000 \$400,000			
ALL ROUTES ALL ROUTES AZ PFH 43-1(5) ALL ROUTES	STATEWIDE STATEWIDE SUNRISE PARK-BIG LAKE STATEWIDE	PE-13 CE-13 PAYING CONTRAC CONTINGENCIES	r			Finishe	s Route>	\$900,000 \$900,000 \$8,000,000 \$400,000		
ALL ROUTES ALL ROUTES STATEVIDE ALL ROUTES	STATEWIDE STATEWIDE TBD STATEWIDE	PE-14 CE-14 TBD CONTINGENCIES							\$900,000 \$900,000 \$9,500,000 \$400,000	
ALL ROUTES ALL ROUTES STATEVIDE ALL ROUTES	STATEWIDE STATEWIDE TBD STATEWIDE	PE-15 CE-15 TBD CONTINGENCIES								\$900,000 \$900,000 \$9,000,000 \$400,000
"ACTUAL LOANS or (RE	PAYMENTS): Loans Repayments from UT and SI	n at \$3.0M and \$0.2M	TOTAL SPENT	\$4,700,000	\$8,800,000	\$8,800,000	\$2,200,000	\$10,200,000	\$11,700,000	\$11,200,000
		CARRYOVER->	\$72,148 FY08	\$22,148 FY09	\$22,148 FY10	\$22,148 FY11	\$6,622,148 FY12	\$5,222,148 FY13	\$2,322,148 FY14	(\$77,852) FY15

FEDERAL HIGHWAY ADMINISTRATION CENTRAL FEDERAL LANDS HIGHWAY DIVISION 12300 WEST DAKOTA AVE. DENVER, COLORADO 80228

PROJECT APPLICATION FOR THE STIP/TIP

STATE: Arizona & Nevada COUNTY: Clark & Mohave MPO: N/A ROUTE NO.: HPP 93(5) ROUTE NAME: Hoover Dam Bypass

DESCRIPTION : Final Surfacing

AGENCY RESPONSIBLE FOR CARRYING OUT THE PROJECT: Federal Highway Administration, Central Federal Lands Highway Division. FUNDS SOURCE: Various Title 23 - HPP & PLH-D

ESTIMATED COST	FY 2009	FY 2010	FY 2011	FY 2012
PRELIMINARY ENGINEERING	\$0	\$0	\$0	\$0
CONSTRUCTION ENGINEERING	\$0	\$1,000,000	\$0	\$0
CONSTRUCTION	\$0	\$12,000,000	\$0	\$0

U.S. DEPARTMENT OF TRANSPORTATION FEDERAL HIGHWAY ADMINISTRATION CENTRAL FEDERAL LANDS HIGHWAY DIVISION 12300 WEST DAKOTA AVE. DENVER, COLORADO 80228

PROJECT APPLICATION FOR THE STIP/TIP

STATE: Arizona COUNTY: Apache MFO: Northern Arizona Council of Governements ROUTE NO.: Canyon de Chelly National Monument, PRA CACH 10(2) ROUTE NAME: Canyon De Chelly

DESCRIPTION: Repair dteriorated pavement along 14.5 miles of South Rim Road and selected spur roads

ESTIMATED COST	FY 2009	FY 2010	FY 2011	FY 2012
PRELIMINARY ENGINEERING	\$200,000	\$0	\$0	\$0
CONSTRUCTION ENGINEERING	\$0	\$215,000	\$215,000	\$0
CONSTRUCTION	\$0	\$4,350,000	\$0	\$0

AGENCY RESPONSIBLE FOR CARRYING OUT THE PROJECT: Federal Highway Administration, Central Federal Lands Highway Division. FUNDS SOURCE: 23 USC 204 (FEDERAL LANDS HIGHWAY PROGRAM)

FEDERAL HIGHWAY ADMINISTRATION CENTRAL FEDERAL LANDS HIGHWAY DIVISION 555 ZANG STREET DENVER, COLORADO 80228

PROJECT APPLICATION FOR THE STIP/TIP

AMENDMENT

STATE: Arizona COUNTY: Apache MFO: Northern Arizona Council of Governements ROUTE NO.: Petrified Forest National Park, PRA PEFO 10(4) ROUTE NAME: Repair/Overlay Park Roads and Pullouts

DESCRIPTION : Repair/Overlay Park Roads and Pullouts

AGENCY RESPONSIBLE FOR CARRYING OUT THE PROJECT: Federal Highway Administration, Central Federal Lands Highway Division. FUNDS SOURCE: 23 USC 204 (FEDERAL LANDS HIGHWAY PROGRAM)

ESTIMATED COST	FY 2009	FY 2010	FY 2011	FY 2012
PRELIMINARY ENGINEERING	\$45,000	\$0	\$0	\$0
CONSTRUCTION ENGINEERING	\$184,000	\$0	\$0	\$0
CONSTRUCTION	\$1,840,624	\$0	\$0	\$0

FEDERAL HIGHWAY ADMINISTRATION CENTRAL FEDERAL LANDS HIGHWAY DIVISION 555 ZANG STREET DENVER, COLORADO 80228

PROJECT APPLICATION FOR THE STIP/TIP

AMENDMENT: Increase in construction amount

STATE: Arizona COUNTY: Coconino MPO: Flagstaff Metropolitan Planning Organization ROUTE NO.: Forest Highway, PFH 3-1(1) ROUTE NAME: Flagstaff-Clints Well

DESCRIPTION : 3.5 km 4R in City of Flagstaff.

AGENCY RESPONSIBLE FOR CARRYING OUT THE PROJECT: Federal Highway Administration, Central Federal Lands Highway Division.

FUNDS SOURCE: 23 USC 204 (FEDERAL LANDS HIGHWAY PROGRAM)

ESTIMATED COST	FY 2009	FY 2010	FY 2011	FY 2012
PRELIMINARY ENGINEERING	\$0	\$0	\$0	\$0
CONSTRUCTION ENGINEERING	\$600,000	\$600,000	\$0	\$0
CONSTRUCTION	\$11,950,000	\$0	\$0	\$0

U.S. DEPARTMENT OF TRANSPORTATION FEDERAL HIGHWAY ADMINISTRATION CENTRAL FEDERAL LANDS HIGHWAY DIVISION 12300 WEST DAKOTA AVE. DENVER, COLORADO 80228

PROJECT APPLICATION FOR THE STIP/TIP

NEW PROPOSAL

STATE: Arizona COUNTY: Cochise MPO: N/A ROUTE NO.: San Berardino National Refuge, RRP SABE 10(1) ROUTE NAME: San Gabriel Road

DESCRIPTION : 4R; widenand repair San Gabriel Road

AGENCY RESPONSIBLE FOR CARRYING OUT THE PROJECT: Federal Highway Administration, Central Federal Lands Highway Division. FUNDS SOURCE: 23 USC 204 (FEDERAL LANDS HIGHWAY PROGRAM)

ESTIMATED COST	FY 2009	FY 2010	FY 2011	FY 2012
PRELIMINARY ENGINEERING	\$50,000	\$0	\$0	\$0
CONSTRUCTION ENGINEERING	\$0	\$90,000	\$0	\$0
CONSTRUCTION	\$0	\$960,000	\$0	\$0

PROJECT APPLICATION FOR THE STIP/TIP FEDERAL HIGHWAY ADMINISTRATION CENTRAL FEDERAL LANDS HIGHWAY DIVISION 12300 WEST DAKOTA AVE, DENVER, COLORADO 80228

PROJECT APPLICATION FOR THE STIP/TIP

NEW PROPOSAL

STATE: Arizona COUNTY: Apache MPO: ROUTE NO.: Forest Highway; PFH 43-1(3) ROUTE NAME: Sunrise Park Big Lake

DESCRIPTION: 4R; 3.0 miles Grading, Drainage, and Surfacing

AGENCY RESPONSIBLE FOR CARRYING OUT THE PROJECT: Federal Highway Administration, Central Federal Lands Highway Division. FUNDS SOURCE: 23 USC 204 (FEDERAL LANDS HIGHWAY PROGRAM)

ESTIMATED COST	FY 2009	FY 2010	FY 2011	FY 2012
PRELIMINARY ENGINEERING	\$0	\$0	\$0.	\$0
CONSTRUCTION ENGINEERING	\$0	\$0	\$700,000	\$700,000
CONSTRUCTION	\$0	\$0	\$12,600,000	\$0

PROJECT APPLICATION FOR THE STIP/TIP FEDERAL HIGHWAY ADMINISTRATION CENTRAL FEDERAL LANDS HIGHWAY DIVISION 12300 WEST DAKOTA AVE. DENVER, COLORADO 80228

PROJECT APPLICATION FOR THE STIP/TIP

NEW PROPOSAL

STATE: Arizona COUNTY: Pima MPO: ROUTE NO.: ERFO 100(1) ROUTE NAME: Sabino Canyon Road

DESCRIPTION: Replacement of retaining wall with grout riprap structure, replace fill, surfacing

AGENCY RESPONSIBLE FOR CARRYING OUT THE PROJECT: Federal Highway Administration, Central Federal Lands Highway Division. FUNDS SOURCE: 23 USC 125 (ERFO)

ESTIMATED COST	FY 2009	FY 2010	FY 2011	FY 2012
PRELIMINARY ENGINEERING	\$148,187	\$0	\$0	\$0
CONSTRUCTION ENGINEERING	\$138,187	\$0	\$0	\$0
CONSTRUCTION	\$1,256,238	\$0	\$0	\$0

PUBLIC TRANSIT

The Arizona Department of Transportation supports alternative mode choices throughout the state with a broad array of capital and operating assistance, and planning programs. More specifically, ADOT funds local public, tribal and private-non-profit—and in limited instances, private-for-profit—agencies serving Arizona's rural and special needs transit dependent populations, provides rural transit planning assistance, and oversees allocations to MPOs for larger urban systems planning. For many, ADOT-funded programs literally represent the only public transportation service available and the assistance provided by these grant programs is critical to these services' day-to-day and long term operation.

ADOT operates no transit systems directly, but functions as administrator or otherwise in an oversight capacity for several Federal transit programs. The Department is designated by the Governor as the lead State agency to receive and disburse those federal transit funds which are directed specifically to the State—as grantee—by the Federal Transit Administration (FTA), These are:

Federal Transit Administration Section 5303 (49 USC §5303) – Metropolitan and Statewide Planning

The Federal Transit Administration (FTA) appropriated \$1,872,430 to ADOT in FY 2009 to fund and to provide financial assistance to states and local public bodies to support various types of planning. In order to qualify for metropolitan planning funding an agency must meet Metropolitan Planning Organization (MPO) eligibility.

There are currently five MPO's in the state of Arizona that receive metropolitan planning funding. They include: Maricopa Association of Governments (MAG), Pima Association of Governments (PAG), Yuma Metropolitan Planning Organization (YMPO), Flagstaff Metropolitan Planning Organization (FMPO) and Central Yavapai Metropolitan Planning Organization (CYMPO).

<u>MPOs</u>	FY 2009 Distribution
MAG	\$1,518,368
PAG	\$251,219
YMPO	\$42,706
FMPO	\$26,416
CYMPO	\$33,721

FTA apportions 80 percent of the Metropolitan Planning Program assistance to the states based on an urbanized area population formula established by statute. The state then allocates its funding assistance to the MPOs based on an FTA-approved formula developed by the State in cooperation with MPOs that considers population and provides an appropriate distribution. The MPOs must provide the remaining 20 percent as a matching pro-rata.

Specifically, the Metropolitan Planning Program (MPP) provides financial assistance, through the states, to MPOs to support the costs of preparing long-range transportation plans and financially feasible transit improvement projects. MPP assistance should be used to conduct balanced and comprehensive intermodal transportation planning and technical studies for the movement of people and goods in the metropolitan area.

Federal Transit Administration Section 5304 (49 USC §5304) – Statewide Planning

The Federal Transit Administration appropriated \$387,624 to ADOT in FY 2009 for technical assistance for the State's rural transit-planning program.

Section 5304 funds are apportioned annually to the states for use in rural planning and research. Other eligible uses, at the state's discretion, include statewide planning and other technical assistance activities, planning support for non-urbanized areas, research & development, demonstration projects, fellowships for training in the public transportation field, university research, and human resource development.

States are encouraged to develop a coordinated program of planning, research, training, and technical assistance, taking Sections 5304, 5311, and RTAP resources into consideration.

Federal Transit Administration Section 5310 (49 USC §5310) - Elderly Individuals & Individuals With Disabilities

The Federal Transit Administration provides ADOT in excess of \$3.9 million in formula FTA and Surface Transportation Program (STP) funds annually through the capital assistance program. ADOT administers all Section 5310 funding for Arizona, for both urban and rural areas. Eligible recipients include private non-profit and public agencies that provide transportation to the elderly and disabled. The Section 5310 Program is supported by 80% federal funds and 20% local match funds annually for the purchase of over 120 van type vehicles and related equipment statewide, as well as mobility management, a new eligibility category under SAFETEA-LU. The utilization of special transportation includes:

-Medical Appointments	-Service Appointments
-Nutrition appointments	-Shopping Trips
-Adult Day Care Facilities	-Employment
-Education and Training	

Federal Transit Administration Section 5311 (49 USC §5311) - Non Urbanized Public Transportation

The Federal Transit Administration provided ADOT over \$10 million in FY 2009 to fund rural public transit systems to service communities with under 50,000 population. ADOT distributes a percentage of funds to cities, towns, and Native American tribes to operate these systems at the local level. Approximately 3.4 million miles of transportation service are provided annually to more than 1 million passengers. Over 200,000 hours of service are provided by these systems to enhance the access of people in rural communities to health care, shopping, education, employment, public services and recreation. In some regions, the ADOT special needs and rural programs represent the only transit service available to local communities.

Federal Transit Administration Section 5316 (49 USC §5316) – Job Access and Reverse Commute (JARC)

Arizona administers Section 5316 for non-urbanized and small urban (<200,000 pop.) regions of the state. The purpose of the JARC grant program is to assist states and localities in developing new or expanded transportation services that connect welfare recipients and other low income persons to jobs and other employment related services. Job Access and Reverse Commute projects are targeted at developing new or expanded transportation services such as shuttles, vanpools, new bus routes, connector services to mass transit, and guaranteed ride home programs for welfare recipients and low income persons. JARC projects provide transportation services—without specific regard to users' income level— to suburban employment centers from urban, rural and other suburban locations. Eligible applicants include private non-profit organizations, State, local, or tribal governmental authorities, and private-for-profit operators of transportation services designed to meet public job access objectives.

Federal Transit Administration Section 5317 (49 USC §5317) – New Freedom

Arizona administers the Section 5317 for non-urbanized and small urban (<200,000 pop.) regions of the state. The purpose of the New Freedom grant program is to encourage services and facility improvements to address the transportation needs of persons with disabilities that go beyond those required by the Americans with Disabilities Act (ADA). Funds are available to support the capital and operating costs of new public transportation service—provided by public, private-non-and-for-profit agencies, state, local, and tribal governmental authorities—targeted toward people with disabilities or the provision of public transportation alternatives that go beyond those required by the ADA.

Project Selection

Project selection for ADOT's transit programs begin with annual statewide application cycles, with the majority of solicitation and selection activity taking place from December through April. Based on a published combined guidelines and application document, for each program, selection committees are established, at ADOT's request by COGs and MPOs at the regional level for the special needs program and by ADOT at the state level for the rural public program, to assist the ADOT Public Transportation Division in its prioritization of projects.

Project selection for ADOT's rural (49 USC §5311) and special needs (49 USC §5310, 5316 and 5317) programs typically begin with each program's annual statewide application processes, with the majority of solicitation and selection activity taking place from December through April. Section 5310, 5316 and 5317 applicants in particular (Section 5311 grantees participating where appropriate) have been specifically involved in the development of statewide regional coordination plans in support of new SAFETEA-LU coordination planning requirements, in response to the federal United We Ride (UWR) Executive Order (c.2004).

In 2005, the Governor responded to UWR with her Executive Order 2005-16, which formed a council and formalized an initiative which had been underway since the President's Order. With the assistance of UWR grants, the State's efforts resulted in a statewide assessment and demonstration project. In addition, Arizona Rides supported the generation of nine regional coordination plans—further described below. The Arizona Rides Executive Order expired at the end of calendar year 2008. However the State carried on with continued support of the goals and objectives established by UWR and the Governor's Executive Order. These continuing efforts are reflected in the incorporation of Regional Human Services and Public Transportation Coordination Plans as federally required elements—and grantee participation—of its transit grant programs. Section 5311 grantees are expected to participate fully in related regional and sub-regional forums where appropriate. For the Section 5310, 5316 and 5317 application process — based on a published combined guidelines and application document for each Program — selection committees are established at ADOT's request by COGs and MPOs at the regional level to assist the Department in its prioritization of projects. In contrast, Section 5311 utilizes a statewide selection committee. Overall, the two processes are designed such that deliberations among and between the regional coordination planning functions will effectively serve as a pre-screening element, to raise issues or bring forward concepts,—which might be beneficial to the final statewide selection committees for Section 5310, 5316, 5317 and 5311 — as well as informing decisions regarding the newer Section 5316 and 5317 programs.

Among criteria established by ADOT for project selection for these programs, FTA-dictated eligibility requirements and related ADOT provisions include:

- Section 5310, 5316, 5317 and 5311 Programs have similar base eligibility requirements for applicant agencies: Privatenon-profit (PNP) corporations, Native American communities and agencies, or public agencies (that for 5310 operations can assure no PNPs are available, i.e., capable and willing to provide the same or essentially similar service). While eligible, historically only a few PNPs have been Section 5311 providers. Additionally, Section 5316 and 5317 permit private-for-profit participation where funded activities serve these programs' public objectives.
- More specifically, as its primary function, Section 5310 recipients must serve persons—as their core transportation • clientele-who are elderly (over 60 years of age) and/or who are persons of any age with disabilities. As a practical matter, it is understood that senior centers, for instance, are not expected to regularly serve individuals that are not part of the elderly population-nor would they be normally expected to have the expertise to assist severely disabled individuals. Similarly, an agency whose purpose is to serve severely mentally ill (SMI) individuals, would not reasonably be expected to provide regular (non SMI) senior program service. Section 5316 is intended to assist persons of any age (otherwise permitted by federal and state law and local policy) or ability with transportation to and from employment or employment related services, including day-care needs. Program funding for the "Job Access" portion of the program is limited to individuals whose income does not exceed 150% of the federal poverty level. The "Reverse Commute" portion-where implemented-is designed to aid individuals in predominately urban settings to access employment opportunities in more suburban locations and is not limited by this income restriction. Section 5317 funds programs seeking to "go beyond the ADA," that is, to provide services not normally required (and heretofore funded) by the ADA, but are otherwise considered beneficial to persons with disabilities. This criteria speaks primarily to public transit programs where the ADA requires a "complimentary paratransit" system to operate in conjunction with public fixed route systems to meet specific ADA needs. Where no such public transportation exists, other services permitted are those for persons with disabilities that cannot otherwise be accommodated within existing programs, provided that they are new programs, i.e., not simply augmentation of existing services. In this regard, "new" service for both 5316 and 5317 is defined as that which was initiated after August 2005.

Within a context that assures that these basic requirements and individual program core needs are being met, Federal and state executive orders and initiatives supporting coordination have served to greatly broaden acceptability of mixing grant assets, uses and benefits (vehicles, passengers, routes and other system elements) between the various transit programs. It is anticipated that, over time, there will be increasing collaboration between these often disparate human service and public transportation agencies in order to increase both efficiency and quality of service to all populations targeted by these programs.

In addition to the above basic eligibility criteria, ADOT requires review committees to evaluate candidate-agencies on such aspects as the need for—and appropriateness of—proposed service, historical utilization of equipment, historical or proposed coordination of transportation resources and services, financial and management capability, historical or proposed accessibility, safety and training programs; and equal access to programs.

Finally, to augment both its Section 5310 and 5311 programs, ADOT requested and received the transfer of STP Flexible Funds from FHWA to its Federal Transit (FTA) accounts for qualifying local rural jurisdictions to purchase rolling stock and other capital equipment. Under ADOT initial guidance and request-to-FHWA and FTA, other funds from the statewide STP Flexible Fund allocation are distributed to FTA Urban Area Formula grantees. Historically, this Flexible Fund program stemmed from a 1999 State Transportation Board decision permitting the allocation of \$6.5 million in STP funds to existing federal transit programs in special needs, rural and urban Arizona comprising the Section 5310, 5311 and 5307 programs, respectively. The program continues for the FFY 2009 program year with \$3.5 million in STP funding distributed as follows:

Flagstaff (FMPO/Coconino County)	\$31,416	Yuma (YMPO	\$45,408
Tucson (PAG)	\$263,604	ADOT Section 5310	\$1,500,000
Phoenix (MAG)	\$979,572	ADOT Section 5311	\$680,000

MAG TRANSIT PROJECTS

http://www.mag.maricopa.gov/project.cms?item=413

PAG TRANSIT PROJECTS

http://www.pagnet.org/Default.aspx?tabid=687

CYMPO TRANSIT PROJECTS

Year	Location	Type of Work	Fund Type	Federal Cost	Regional Cost	Local Cost	Total Cost	ALI*
2010	Region	Operations Enhanced Voucher System	5307	\$260,000	\$0	\$140,000	\$400,000	30.09.01
2010	Region	Capital - Communication equipment, computer, software, MDT's, AVL's	5307	\$100,000	\$0	\$25,000	\$125,000	11.62.20
2010	Region	Operations - Planning (marketing, materials, web site	5307	\$38,000	\$0	\$38,000	\$76,000	44.26.14
2010	Region	Capital - Planning (Studies)	5307	\$100,000	\$0	\$25,000	\$125,000	44.26.14
2010	Region	Operations - Project Administration	5307	\$18,000	\$0	\$18,000	\$36,000	11.79.00
		Total FY 2010		\$516,000	\$0	\$246,000	\$762,000	
2011	Region	Enhanced Voucher System	5307	\$300,000	\$0	\$300,000	\$600,000	30.09.01
		Total FY 2011		\$300,000	\$0	\$300,000	\$600,000	
2012	Region	Enhanced Voucher System	5307	\$300,000	\$0	\$300,000	\$600,000	30.09.01
		Total FY 2012		\$300,000	\$0	\$300,000	\$600,000	
2013	Region	Enhanced Voucher System	5307	\$300,000	\$0	\$300,000	\$600,000	30.09.01
		Total FY 2013		\$300,000	\$0	\$300,000	\$600,000	
2014	Region	Enhanced Voucher System	5307	\$300,000	\$0	\$300,000	\$600,000	30.09.01
		Total FY 2014		\$300,000	\$0	\$300,000	\$600,000	

FMPO TRANSIT PROJECTS

Fiscal Year	ALI Code	Location	Project Description	Fund Type	Local Cost	Federal Cost	Total Cost
2010	30.09.00	Region	Operating Assistance, including Project Management	5307	\$3,475,402	\$904,974	\$4,380,376
2010	11.13.02	Flagstaff	1 Hybrid Electric Bus (expansion of fleet, increase frequency)	5307 ARRA		\$540,000	\$540,000
2010	11.7A.00	Region	Vehicle Rehab and Maintenance	5307 ARRA	\$25,200	\$319,084	\$344,284
2010	11.33.02	Flagstaff	Passenger Shelter - Mall Transfer Center	5307 ARRA	\$0	\$200,000	\$200,000
2010	11.32.10	Flagstaff	Passenger Shelters, Signs, and Poles	5307 ARRA	\$44,569	\$178,274	\$222,843
2010	11.71.01	Flagstaff	Design & Engineerng Mountain Links - BRT	5307 STP	\$17,312	\$230,000	\$247,312
			TOTAL ALL	CATEGORIES-2010	\$3,562,483	\$2,372,332	\$5,934,815
2011	30.09.00	Region	Operating Assistance, including Project Management	5307	\$4,751,127	\$904,974	\$5,656,101
2011	11.7A.00	Region	Vehicle Rehab and Maintenance	5307	\$25,960	\$103,840	\$129,800
2011	11.12.15	Region	1 Para-Transit Van (Replacement)	5307	\$13,049	\$52,195	\$65,244
2011	11.32.10	Flagstaff	Passenger Shelters, Signs, and Poles	5309	\$7,750	\$31,000	\$38,750
			TOTAL ALL	CATEGORIES-2011	\$4,797,886	\$1,092,009	\$5,889,895
2012	30.09.00	Region	Operating Assistance, including Project Management	5307	\$4,941,471	\$904,974	\$5,846,445
2012	11.12.15	Region	1 Para-Transit Van (Replacement)	5307	\$13,375	\$53,500	\$66,875
2012	11.32.10	Flagstaff	Passenger Shelters, Signs, and Poles	5307	\$5,000	\$20,000	\$25,000
			TOTAL ALL	CATEGORIES-2012	\$4,959,846	\$978,474	\$5,938,320

Fiscal Year	ALI Code	Location	Project Description	Fund Type	Local Cost	Federal Cost	Total Cost
2013	30.09.00	Region	Operating Assistance, including Project Management	5307	\$5,139,475	\$904,974	\$6,044,449
2013	11.7A.00	Region	Vehicle Rehab and Maintenance	5307	\$27,600	\$110,400	\$138,000
2013	11.12.15	Region	1 Para-Transit Van (Replacement)	5307	\$13,709	\$54,838	\$68,547
2013	11.32.10	Flagstaff	Passenger Shelters, Signs, and Poles	5307	\$5,000	\$20,000	\$25,000
			TOTAL ALL	CATEGORIES-2013	\$5,185,784	\$1,090,212	\$6,275,996
2014	30.09.00	Region	Operating Assistance, including Project Management	5307	\$5,139,475	\$904,974	\$6,044,449
2014	11.12.15	Region	2 Para-Transit Van (Replacement)	5307	\$28,104	\$112,417	\$140,521
2014	11.32.10	Region	Passenger Shelters, Signs, and Poles	5307	\$60,000	\$240,000	\$300,000
2014	11.33.02	Flagstaff	Design and Construction of BRT Route/Corridor	5309	\$943,000	\$3,772,000	\$4,715,000
2014	11.13.02	Flagstaff	4 Hybrid Electric Bus (expansion of fleet, implementation of BRT)	5309	\$432,000	\$1,728,000	\$2,160,000
2014	11.13.02	Flagstaff	6 Hybrid Electric Bus (replacement of expired fleet))	5307 ARRA TIGGER	\$0	\$3,240,540	\$3,240,540
2014	11.13.02	Flagstaff	4 Hybrid Electric Buses (replacement of expired fleet)	5309	\$472,984	\$1,891,936	\$2,364,920
2014	11.76.91	Flagstaff	Building Construction - Phase 2 of Admin Facility	5309	\$1,200,000	\$4,800,000	\$6,000,000
			TOTAL ALL	CATEGORIES-2014	\$8,275,563	\$16,689,867	\$24,965,430

YMPO TRANSIT PROJECTS

FY 2010 -	- 2011 YM	NPO Tran	sit Projects				
Fiscal Year	ALI Code	Location	Project Description	Fund Type	Local Cost	Federal Cost	Total Cost
2010	44.24.00	YMPO	MPO Short Range Transit Planning	5303	\$10,676	\$42,706	\$53,382
2010	11.71.12	YMPO	DAR Capital	5307	\$115,062	\$233,610	\$348,672
2010	30.09.00	YMPO	DAR Operating Assistance	5307	\$109,441	\$222,197	\$331,638
2010	11.71.09	YMPO	DAR Vehicle Rehab	5307	\$4,000	\$16,000	\$20,000
2010	11.12.15	YMPO	DAR BUS Replacement / ARRA	5307	\$0	\$160,830	\$160,830
2010	11.13.15	YMPO	DAR VAN Purchase / ARRA	5307	\$0	\$208,940	\$208,940
2010	11.71.12	YMPO	Fixed Route Capital	5307	\$101,412	\$405,648	\$507,060
2010	30.09.00	YMPO	Fixed Route Operating	5307	\$265,310	\$1,061,239	\$1,326,549
2010	11.13.04	YMPO	Fixed Bus Purchase / ARRA	5307	\$0	\$1,520,000	\$1,520,000
2010	11.42.10	YMPO	Fixed Fareboxes / ARRA	5307	\$0	\$72,800	\$72,800
2010	11.33.10	YMPO	Fixed Route shelters / ARRA	5307	\$0	\$395,808	\$395,808
2010	11.43.09	YMPO	Bus Security Camera System / ARRA	5307	\$0	\$21,600	\$21,600
2010	11.32.09	YMPO	Fixed Route -signs / ARRA	5307	\$0	\$28,200	\$28,200
2010	11.63.03	YMPO	Fixed Route - PA System / ARRA	5307	\$0	\$6,300	\$6,300
2010	44.26.82	YMPO	Transit Planning	5307	\$10,000	\$40,000	\$50,000
2010	44.21.00	YMPO	Program Support Administration	5307	\$50,000	\$200,000	\$250,000
2010	11.46.02	YMPO	Lease - Maintenance Facility	5307	\$8,640	\$34,560	\$43,200
			TOTAL ALL CATEGORIES FY 2010		\$674,541	\$4,670,438	\$5,344,979

Fiscal	ALI	Location	Project Decorintion	Fund	Local Cost	Federal Cost	Total Cost
Year	Code	Location	Project Description	Туре	Local Cost	rederal Cost	Total Cost
2011	44.24.00	YMPO	MPO Short Range Transit Planning	5303	\$10,676	\$42,706	\$53,382
2011	11.71.12	YMPO	DAR Capital	5307	\$115,062	\$233,610	\$348,672
2011	30.09.00	YMPO	DAR Operating Assistance	5307	\$109,441	\$222,197	\$331,638
2011	11.71.09	YMPO	DAR Vehicle Rehab	5307	\$4,000	\$16,000	\$20,000
2011	11.71.12	YMPO	Fixed Route Capital	5307	\$101,412	\$405,648	\$507,060
2011	30.09.00	YMPO	Fixed Route Operating	5307	\$265,310	\$1,061,239	\$1,326,549
2011	11.33.20	YMPO	Bus Turnout	5307	\$25,000	\$100,000	\$125,000
2011	11.32.09	YMPO	Fixed Route -signs	5307	\$1,250	\$5,000	\$6,250
2011	44.26.82	YMPO	Transit Planning	5307	\$10,000	\$40,000	\$50,000
2011	44.21.00	YMPO	Program Support Administration	5307	\$50,000	\$200,000	\$250,000
2011	11.46.02	YMPO	Lease - Maintenance Facility	5307	\$8,640	\$34,560	\$43,200
2011	11.33.03	YMPO	MMTC Construction	5307	\$68,750	\$275,000	\$343,750
			TOTAL ALL CATEGORIES FY 2011		\$769,541	\$2,635,960	\$3,405,501

ADOT TRANSIT PROJECTS

ADOT 5310							
Year	Location	Work Type	Fund Type	Local Cost	Federal Cost	Total Cost	ALI
2010	Statewide	Buy Replacement Van (20)	STP	\$76,772	\$690,400	\$767,172	11.12.15
2010	Statewide	Buy Expansion Van (16)	STP	\$71,201	\$640,300	\$711,501	11.13.15
2010	Statewide	Program Reserve	STP	\$2,162	\$19,300	\$21,462	11.73.00
2010	Statewide	State Administration	STP	\$0	\$150,000	\$150,000	11.80.00
2010	Statewide	Buy Replacement Van (32)	5310	\$137,388	\$1,235,500	\$1,372,888	11.12.15
2010	Statewide	Buy Expansion Van (16)	5310	\$70,078	\$630,200	\$700,278	11.13.15
2010	Statewide	Mobility Management (4)	5310	\$32,733	\$294,360	\$327,093	11.7L.00
2010	Statewide	Communication Equipment (2)	5310	\$200	\$1,800	\$2,000	11.62.03
2010	Statewide	Misc/Scheduling Software (1)	5310	\$1,321	\$11,880	\$13,201	11.62.20
2010	Statewide	Mobility Carts (2)	5310	\$3,002	\$27,000	\$30,002	11.42.11
2010	Statewide	Program Reserve	5310	\$3,114	\$28,001	\$31,115	11.73.00
2010	Statewide	State Administration	5310	\$0	\$247,638	\$247,638	11.80.00
ADOT 5311							
Year	Location	Work Type	Fund Type	Local Cost	Federal Cost	Total Cost	ALI
2010	Statewide	Bus	STP	\$22,596	\$300,204	\$322,800	11.13.04
2010	Statewide	Bus Lease	STP	\$15,410	\$204,736	\$220,146	11.18.01
2010	Statewide	Signage	STP	\$154	\$2,046	\$2,200	11.32.09
2010	Statewide	Shelters	STP	\$2,870	\$38,130	\$41,000	11.33.10
2010	Statewide	Shop Equipment	STP	\$5,302	\$70,435	\$75,737	11.42.06
2010	Statewide	Software	STP	\$420	\$5,580	\$6,000	11.42.07
2010	Statewide	Software	STP	\$700	\$9,300	\$10,000	11.42.08
2010	Statewide	Miscellaneous	STP	\$2,625	\$34,875	\$37,500	11.42.20
2010	Statewide	Bike Racks	STP	\$1,106	\$14,694	\$15,800	11.92.06
2010	Statewide	Van	5311	\$10,135	\$40,540	\$50,675	11.12.15
2010	Statewide	Project Operating	5311	\$3,011,117	\$4,158,210	\$7,169,327	30.09.02
2010	Statewide	State Administration	5311	\$0	\$980,479	\$980,479	11.80.00
2010	Statewide	Project Administration	5311	\$595,218	\$2,380,873	\$2,976,091	11.79.00
2010	Statewide	Project Intercity	5311	\$1,386,323	\$1,914,447	\$3,300,770	30.09.02
2010	Statewide	Training	5311	\$0	\$99,265	\$99,265	43.50.01
2010	Statewide	Technical Assistance	5311	\$0	\$20,000	\$20,000	43.50.02
2010	Statewide	Training Reserve	5311	\$0	\$4,000	\$4,000	43.50.04

2010	Statewide	Program Reserve	5311	\$0	\$4,000	\$4,000	43.50.04
2010	Statewide	Bus	ARRA	\$0	\$1,125,000	\$1,125,000	11.12.02
2010	Statewide	Bus	ARRA	\$0	\$2,416,242	\$2,416,242	11.12.04
2010	Statewide	Bus	ARRA	\$0	\$624,490	\$624,490	11.12.01
2010	Statewide	Bus	ARRA	\$0	\$577,245	\$577,245	11.13.04
2010	Statewide	Transfer Station	ARRA	\$0	\$170,000	\$170,000	11.33.02
2010	Statewide	Park & Ride Lot	ARRA	\$0	\$435,300	\$435,300	11.33.04
2010	Statewide	Passenger Shelters	ARRA	\$0	\$309,990	\$309,990	11.33.10
2010	Statewide	Shop Truck	ARRA	\$0	\$35,000	\$35,000	11.42.11
2010	Statewide	Shop Equipment	ARRA	\$0	\$90,000	\$90,000	11.42.06
2010	Statewide	Software	ARRA	\$0	\$73,638	\$73,638	11.42.07
2010	Statewide	Aquire Administration Building	ARRA	\$0	\$1,792,112	\$1,792,112	11.42.01
2010	Statewide	Modular Facility	ARRA	\$0	\$20,000	\$20,000	11.42.05
2010	Statewide	Surveillance	ARRA	\$0	\$34,700	\$34,700	11.42.09
2010	Statewide	Miscellaneous	ARRA	\$0	\$341,668	\$341,668	11.42.20
2010	Statewide	Transit Facility	ARRA	\$0	\$4,579,380	\$4,579,380	11.43.02
2010	Statewide	Facility Rehab	ARRA	\$0	\$771,000	\$771,000	11.44.03
2010	Statewide	Radios	ARRA	\$0	\$4,172	\$4,172	11.62.02
2010	Statewide	Signage	ARRA	\$0	\$12,675	\$12,675	11.94.08
2010	Statewide	Bus Lot & Shelters	ARRA	\$0	\$106,212	\$106,212	11.43.05
2010	Statewide	Bus Storage Lot	ARRA	\$0	\$18,719	\$18,719	11.44.04
2010	Statewide	Facility Rehab	ARRA	\$0	\$66,705	\$66,705	11.44.04
2010	Statewide	State Administration	ARRA	\$0	\$567,306	\$567,306	11.80.00

ADOT 5316							
Year	Location	Work Type	Fund Type	Local Cost	Federal Cost	Total Cost	ALI
		Buy Van for Service Expansion					
2010	Statewide	(1)	5316	\$5,556	\$22,225	\$27,781	11.13.15
2010	Statewide	Support Vehicles (2)	5316	\$12,000	\$48,000	\$60,000	11.42.11
2010	Statewide	Vehicle Locator System (2)	5316	\$51,250	\$205,000	\$256,250	11.52.04
2010	Statewide	ADA Vehicle Equipment	5316	\$1,800	\$7,200	\$9,000	11.42.43
2010	Statewide	Contingencies/Program Reserve	5316	\$32,749	\$32,749	\$65,498	11.73.00
2010	Statewide	Operations (9)	5316	\$628,833	\$628,833	\$1,257,666	30.09.01
2010	Statewide	State Administration	5316	\$0	\$84,367	\$84,367	11.80.00
ADOT 5317							
Year	Location	Work Type	Fund Type	Local Cost	Federal Cost	Total Cost	ALI
		Buy Van for Service Expansion					
2010	Statewide	(2)	5317	\$13,623	\$54,490	\$68,113	11.13.15
2010	Statewide	Mobility Manager (1)	5317	\$2,295	\$9,180	\$11,475	11.7L.00
2010	Statewide	Vehicle Locator System (2)	5317	\$20,000	\$80,000	\$100,000	11.52.04
2010	Statewide	Contingencies/Program Reserve	5317	\$6,461	\$6,461	\$12,922	11.73.00
2010	Statewide	Operations (9)	5317	\$275,765	\$275,765	\$551,530	30.09.01
2010	Statewide	State Administration	5317	\$0	\$37,749	\$37,749	11.80.00

INDIAN RESERVATION ROADS TRANSPORTATION IMPROVEMENTS PROGRAM

Federal Lands Highway Program, (Navajo & Western Regions)



INDIAN RESERVATION ROADS TRANSPORTATION IMPROVEMENT PROGRAM FEDERAL LANDS HIGHWAY PROGRAM, 23 USC 204

	Report run on: Augu	ust 9, 2007 9:12 AM	APPROVED		09-AUG-2	007 07:06[:04]	Page 1 of	1
Region: Nav State: New FFS: 931	-							
Project Id Route No(s) Structure No	County Agency Reservation	Project Name Length Roads mi / Bridges m	Type of Work PCAS			PROJECT TO		
49410 5000	SAN JUAN SHIPROCK NAVAJO	N5000(2-1)4 PAVING 12.1	RECONS N3249410	PE CE CON	FY2007 \$0 \$2,207,147	FY2008 \$0 \$0 \$0	FY2009 \$0 \$0 \$0	FY2007 2009 \$0 \$0 \$2,207,147
			State Tota	als:	\$2,207,147 \$2,207,147	\$0 \$0	\$0 \$0	\$2,207,147 \$2,207,147
Region: Nav State: Ariz FFS: 931	ona							
Project Id Route No(s) Structure No	County Agency Reservation	Project Name Length Roads mi / Bridges m	Type of Work PCAS			PROJECT TO	TALS	
11100	APACHE NAVAJO AREA OFF	BALANCE OUTLYING YEARS	PLANING N0011100	PE CE	FY2007 \$0 \$0	FY2008 \$2,455,403 \$0	FY2009 \$2,455,403 \$0	FY2007 2009 \$4,910,806 \$0
	NAVAJO AREA HDQTS			CON	<u>\$0</u> \$0	\$0 \$2,455,403	\$0 \$2,455,403	<u>\$0</u> \$4,910,806
60310	APACHE CHINLE	N4(2-3)(4-2)/N102(3-1)/N13(6)4 CHIP SEAL	SEALING	PE CE	FY2007 \$0 \$0	FY2008 \$0 \$0	FY2009 \$0 \$0	FY2007 2009 \$0 \$0
0004 0013 0102	NAVAJO	19.2	N3560310	CON	\$0 \$248,256 \$248,256	\$0 \$0 \$0	\$0 \$0 \$0	\$0 \$248,256 \$248,256
			State Tota	als:	\$248,256	\$2,455,403	\$2,455,403	\$5,159,062
			Region Tota	als:	\$2,455,403	\$2,455,403	\$2,455,403	\$7,366,209

2007



		0.0007.0.00.014				42-221-221	.		
	Report run on: July	9, 2007 3:26 PM A	PPROVED		09-JUL-20	007 13:22[:22]	Page 1	of	1
Region: Nav State: New FFS: F83	Mexico								
Project Id Route No(s) Structure No	County Agency Reservation	Project Name Length Roads mi / Bridges m	Type of Work PCA S			PROJECT TOT	ALS		
70100	MCKINLEY EASTERN NAVAJO	N472(1) TINIAN MISSION BRDG N472 REPLACE	REPLACE	PE CE	FY2007 \$0 \$10,000	FY2008 \$0 \$0	FY2009	\$0 \$0	FY2007 2009 \$0 \$10,000
N472	NAVAJO	31.5	N3470100	CON	\$1,948,900 \$1,958,900	\$0 \$0		\$0 \$0 \$0	\$1,948,900 \$1,958,900
			State Tota	ıls:	\$1,958,900	\$0		\$0	\$1,958,900
Region: Nav State: Ariz FFS: F83	iona								
Project Id Route No(s) Structure No	County Agency Reservation	Project Name Length Roads mi / Bridges m	Type of Work PCA S			PROJECT TOT	ALS		
70600	COCONINO WESTERN NAVAJO	N6331(1)1,2&4 BRDG N310 15.3	REHAB	PE CE	FY2007 \$0 \$0	FY2008 \$0 \$0	FY2009	\$0 \$0	FY2007 2009 \$0 \$0
N310	NAVAJO		N3370600	CON	\$0 \$0 \$0	\$0 \$650.000 \$650,000		\$0 \$0 \$0	\$0 \$650.000 \$650,000
			State Tota	ıls:	\$0	\$650,000		\$0 \$0	\$650,000
Region: Nav State: Utal FFS: F83	h								
Project Id Route No(s) Structure No	County Agency Reservation	Project Name Length Roads mi / Bridges m	Type of Work PCAS			PROJECT TOT			
70700	SAN JUAN WESTERN NAVAJO	N6310(1-1)1,2 BRDG N323 27.4	REHAB	PE CE	FY2007 \$10,000 \$0	FY2008 \$0 \$0	FY2009	\$0 \$0	FY2007 2009 \$10,000 \$0
N323	NAVAJO		N3370700	CON	\$0 \$10,000	\$250.000 \$250.000		\$0 \$0	\$250.000 \$260,000
			State Tota	ıls:	\$10,000	\$250,000		\$0	\$260,000
			Region Tota	ls:	\$1,968,900	\$900,000		\$0	\$2,868,900



- Star	Report run on: Septe	mber 18, 2007 3:51 PM	APPROVED		18-SEP-2	2007 13:47[:23]	Page 12 of	29
Region: Nav State: Ariz FFS: F31	iona							
Project Id Route No(s) Structure No	County Agency Reservation	Project Name Length Roads mi / Bridges m	Type of Work PCAS			PROJECT TO	TALS	
10200	APACHE NAVAJO AREA OFF	TRANSPORTATION PLANNING	PLANING	PE	FY2007 \$1,000,000	FY2008 \$500,000	FY2009 \$500,000	FY2007 2009 \$2,000,000
	NAVAJO AREA HDQTS		N0010200	CE CON	\$0 \$0	\$0 \$0	\$0 \$0	\$0 \$0
					\$1,000,000	\$500,000	\$500,000	\$2,000,000
10300		REGIONAL MAINTENANCE SAFETY PROJECTS	PLANING	PE	FY2007 \$40,000	FY2008 \$0	FY2009 \$0	FY2007 2009 \$40,000
	NAVAJO AREA OFF NAVAJO AREA HDQTS		N0010300	CE CON	\$0 \$0	\$0 \$4,000,000	\$0 \$0	\$0 \$4,000,000
	NAVAUG AREA IIDero				\$40,000	\$4,000,000	\$0	\$4,040,000
84100	APACHE	N2007(1)1,2,4 NEW LANDS BRDG N666	BRIDGE	PE	FY2007 \$0	FY2008 \$20,000	FY2009 \$0	FY2007 2009 \$20,000
2007 N666	NAVAJO AREA OFF	282	N0084100	CE CON	\$0 \$0	\$0 \$200.000	\$0 \$0	\$ \$200.00
	NAVAJO OFF RES LANDS				\$0	\$220,000	\$0	\$220,000
24400	APACHE	N13(7)2&4 BUFFALO PASS	RECONS	PE	FY2007 \$0	FY2008 \$0	FY2009 \$0	FY2007 2009 \$0
0013	SHIPROCK NAVAJO	4.3	N3224400	CE	\$5,000 \$10,000	\$5,000 \$0	\$0 \$0	\$10,000 \$10,000
				CON	\$15,000	\$5,000	\$0	\$20,000
42800	APACHE	N8008(1)1,2&3 LUKACHUKAI BRDG	RECONS	PE	FY2007 \$24,000	FY2008 \$10,000	FY2009 \$0	FY2007 2009 \$34,000
8008	SHIPROCK	4.7	N3242800	CE	\$0	\$100,000	\$0 \$0	\$100,000
	NAVAJO		N3242800	CON	\$0	\$2,750,000	\$0	\$2,750,000
					\$24,000	\$2,860,000	\$0	\$2,884



	Report run on: Sej	ptember 18, 2007 3:51 PM	APPROVED		18-SE	P-2007 13:47[:23]	Page 13 of	29
Region: Nava State: Arizo FFS: F31	ona							
Project Id Route No(s) Structure No	County Agency Reservation	Project Name Length Roads mi / Bridges m	Type of Work PCA S			PROJECT T		
42900	APACHE	N35(6)2&4 US191 TO RED MESA	RECONS	PE	FY2007 \$0	FY2008 \$0	FY2009 \$0	FY2007 2009 \$0
0035	SHIPROCK	13	N3242000	CE	\$5,000	\$5,000	\$0	\$10,000
	NAVAJO		N3242900	CON	\$160,000	\$0	\$0	\$160,000
					\$165,000	\$5,000	\$0	\$170,000
43000	APACHE	N35(7)2,4 US191 TO RED MESA	RECONS	PE	FY2007 \$0	FY2008 \$35,000	FY2009 \$30,000	FY2007 2009 \$65,000
0035	SHIPROCK	8.1	N3243000	CE	\$0		\$0	\$0
	NAVAJO		N3243000	CON	\$0	\$0	\$0	\$0
					\$0	\$35,000	\$30,000	\$65,000
43100	APACHE	N35(8)1,2&4 US160 TO SWT H2O	RECONS	PE	FY2007 \$0	FY2008 \$44,000	FY2009 \$53,000	FY2007 2009 \$97,000
0035	SHIPROCK	8.3	N3243100	CE	\$0	\$0	\$0	\$0
	NAVAJO		1102 10 100	CON	\$0	\$0	\$0	\$0
					\$0	\$44,000	\$53,000	\$97,000
60300	APACHE	N34(1-1)/N5000(1-1)/N5114(1-1)4 CHIF SEAL	SEALING	PE	FY2007 \$8,000	FY2008 \$2,000	FY2009 \$0	FY2007 2009 \$10,000
	SHIPROCK	16.2	N3260300	CE	\$0	\$50,000	\$0	\$50,000
0034 0034	NAVAJO	10.2	110200000	CON	\$25,000	\$10,000	\$0	\$35,000
5000 5000 5114 5114					\$33,000	\$62,000	\$0	\$95,000
84200	APACHE	N5037(1)/N351(1)1,2,4 EMANUAL SPUR	RECONS	PE	FY2007 \$0	FY2008 \$12,000	FY2009 \$32,000	FY2007 2009 \$44,000
0251	SHIPROCK	14.8	N3284200	CE	\$0		\$0	\$0
0351 0351	NAVAJO			CON	\$0		\$0	\$0
5037 5037 5045 5045					\$0	\$12,000	\$32,000	\$44,000



- And	Report run on: Sep	tember 18, 2007 3:51 PM				18-SEP-2	007 13:47[:23]	Page 14 of	29
Region: Nav State: Ariz FFS: F31	•								
Project Id Route No(s) Structure No	County Agency Reservation	Project Name Length Roads mi / Bridges m	Type of Work PCA S				PROJECT TO	TALS	
84500 0035	APACHE SHIPROCK	N35(9)1,2&4 US 160 TO SWEETWATER	RECONS	PE	FY2007 \$1	5,000	FY2008 \$37,000	FY2009 \$0	FY2007 2009 \$52,000
0000	NAVAJO	9.9	N3284500	CE CON		\$0 \$0	\$150,000 \$4,500,000	\$50,000 \$0	\$200,000 \$4,500,000
84600 0035	APACHE SHIPROCK	N35(5-1)4 US160 NORTH TO STATE LINE 3.4	RECONS N3284600	PE CE	\$1 FY2007	\$0 \$0 \$0	\$4,687,000 FY2008 \$18,000 \$0	\$50,000 FY2009 \$5,000 \$0	\$4,752,000 FY2007 2009 \$23,000 \$0
	NAVAJO			CON		\$0 \$0	\$0 \$18,000	\$0 \$5,000	\$ \$23,00
20600 6485 0106 0106 6485 6485	NAVAJO WESTERN NAVAJO NAVAJO	N6485(1-1)2&4 2.4	RECONS N3320600	PE CE CON	FY2007	\$0 \$0 \$0 \$0	FY2008 \$22,000 \$0 \$0 \$22,000	FY2009 \$32,000 \$0 \$0 \$32,000	FY2007 2009 \$54,000 \$0 \$0 \$54,000
24300 0059	NAVAJO WESTERN NAVAJO NAVAJO	N59(4-1)(5-1)4 OVERLAY 25.1	OVRLAY N3324300	PE CE CON	FY2007	\$0 \$0 \$0	FY2008 \$1,000 \$0 \$0	FY2009 \$1,000 \$0 \$0	FY2007 2009 \$2,000 \$0 \$0
						\$0	\$1,000	\$1,000	\$2,000



Report run on:	September 18	2007.3	·51 PM
report run on.	ocpieniber ro	2007 0	51110

APPROVED

OVED

Page 15 of 29

18-SEP-2007 13:47[:23]

Region: Nav State: Ariz FFS: F31	•							
Project Id Route No(s) Structure No	County Agency Reservation	Project Name Length Roads mi / Bridges m	Type of Work PCA S			PROJECT TO		
27100	COCONINO	N16(5)2&4 NAVAJO MNT	RECONS	PE	FY2007 \$0	FY2008 \$0	FY2009 \$0	FY2007 2009 \$0
0016	WESTERN NAVAJO	6.9	10007400	CE	\$150,000	\$75,000	\$0 \$0	\$225,000
	NAVAJO		N3327100	CON	\$0	\$75,000	\$0	\$75,000
					\$150,000	\$150,000	\$0	\$300,000
39900	COCONINO	N619(1)2&4 COLORADO STREET	RECONS	PE	FY2007 \$23,000	FY2008 \$21,000	FY2009 \$35,000	FY2007 2009 \$79,000
0619	WESTERN NAVAJO	2	N3339900	CE	\$0	\$0	\$0	\$0
	NAVAJO		N3339900	CON	\$0	\$0	\$0	\$0
					\$23,000	\$21,000	\$35,000	\$79,000
40100 0071	COCONINO WESTERN NAVAJO NAVAJO	N71(1)(2)1,2&3 BIRD SPG 4.4	RECONS N3340100	PE CE CON	FY2007 \$0 \$0 \$0	FY2008 \$0 \$2,000 \$0	FY2009 \$0 \$0 \$0	FY2007 2009 \$0 \$2,000 \$0
40200 0016	NAVAJO WESTERN NAVAJO NAVAJO	N16(7)1,2, 3 SOUR CYN BRDG (NEW) 7.8	RECONS N3340200	PE CE	\$0 FY2007 \$0	\$2,000 FY2008 \$6,000 \$0	\$0 FY2009 \$7,000 \$0	\$2,000 FY2007 2009 \$13,000 \$0
	1010100			CON	\$0 \$0	\$0 \$6,000	\$0 \$7,000	\$0 \$13,000
						- •		
40400	COCONINO	N71(3)2,3 BIRD SPG TO N15	RECONS	PE	FY2007 \$0	FY2008 \$20,000	FY2009 \$15,000	FY2007 2009 \$35,000
0071	WESTERN NAVAJO	9.4	N3340400	CE	\$0	\$0	\$0	\$0
	NAVAJO		145540400	CON	\$0	\$0	\$0	\$0
					\$0	\$20,000	\$15,000	\$35,000



Region: Navajo

INDIAN RESERVATION ROADS TRANSPORTATION IMPROVEMENT PROGRAM FEDERAL LANDS HIGHWAY PROGRAM, 23 USC 204 Direct Service Tribes

Report run on: September 18, 2007 3:51 PM

APPROVED

OVED

18-SEP-2007 13:47[:23]

Page 16 of 29

State: Ariz FFS: F31									
Project Id Route No(s) Structure No	County Agency Reservation	Project Name Length Roads mi / Bridges m	Type of Work PCA S				PROJECT T	OTALS	
40700	COCONINO	N609(1)2&4 KERLY ST TC	RECONS	PE	FY2007	\$0	FY2008 \$48,000	FY2009 \$23,000	FY2007 2009 \$71,000
0609	WESTERN NAVAJO	1.6		CE		\$0	\$0 \$0	\$0	\$1,000
	NAVAJO		N3340700	CON		\$0	\$0 \$0	\$1,250,000	\$1,250.000
				CON		\$0	\$48,000	\$1,273,000	\$1,321,000
40800	COCONINO	N20(1)1,2,4 GAP WASH BRDG	RECONS	PE	FY2007	\$0	FY2008	FY2009 \$0	FY2007 2009 \$0
0020	WESTERN NAVAJO	4.5		CE	¢10/	5,000	\$50,000	\$0 \$0	\$175,000
	NAVAJO		N3340800	CON		5,000	\$30,000	30 \$0	\$135,000
				CON		0,000	\$80,000	\$0	\$310,000
40900	COCONINO	N6731(1)1,2,3 GUN CLUB RD	RECONS	PE	FY2007	\$0	FY2008 \$70,000	FY2009 \$50,000	FY2007 2009 \$120,000
6731	WESTERN NAVAJO	7.4		CE		φ0 \$0	\$70,000	\$75,000	\$120,000
	NAVAJO		N3340900	CON		\$0 \$0	\$0 \$0	\$2.050.000	\$2.050.000
				CON		\$0	\$70,000	\$2,175,000	\$2,245,00
41200	COCONINO	N21(2)2&4 RED LAKE TO KIABETO	RECONS	PE	FY2007	\$0	FY2008	FY2009 \$0	FY2007 2009 \$0
0021	WESTERN NAVAJO	7.2		CE	¢15(0.000	\$25,000	\$0 \$0	\$175,000
	NAVAJO		N3341200	CON		0.000	\$10.000	\$0 \$0	\$20,000
				con		0,000	\$35,000	\$0	\$195,000
41300	COCONINO	N21(3)2&4 KIABETO TO RED LK	RECONS	05	FY2007	- 000	FY2008	FY2009	FY2007 2009
0021	WESTERN NAVAJO	10.4		PE	\$2	5,000	\$30,000	\$13,000	\$68,000
	NAVAJO		N3341300	CE		\$0	\$0	\$0	\$0
				CON		\$0	\$0	\$0	\$00.00
					\$2	5,000	\$30,000	\$13,000	\$68,00



....

INDIAN RESERVATION ROADS TRANSPORTATION IMPROVEMENT PROGRAM FEDERAL LANDS HIGHWAY PROGRAM, 23 USC 204 Direct Service Tribes

Report run on: September 18, 2007 3:51 PM

APPROVED

OVED

Page 17

of 29

18-SEP-2007 13:47[:23]

Region: Nav	•							
State: Ariz FFS: F31	ona							
Project Id Route No(s) Structure No	County Agency Reservation	Project Name Length Roads mi / Bridges m	Type of Work PCA S			PROJECT TO		
41500	COCONINO	N20(3)1,2&4 COPPER MINE TO GAP	RECONS	PE	FY2007 \$41,000	FY2008 \$79.000	FY2009 \$15,000	FY2007 2009 \$135,000
0020	WESTERN NAVAJO	20.8		CE	\$0	\$0	\$125,000	\$125,000
	NAVAJO		N3341500	CON	\$0 \$0	\$0 \$0	\$11,025,000	\$11,025,000
				2011	\$41,000	\$79,000	\$11,165,000	\$11,285,000
41501	COCONINO	N20(4)2&4 GAP TO COPPERMINE	RECONS	PE	FY2007 \$0	FY2008 \$80,000	FY2009 \$35,000	FY2007 2009 \$115,000
0020	WESTERN NAVAJO	13.5		CE	\$0	\$0	\$00,000	\$0
	NAVAJO		N3341501	CON	\$0 \$0	\$0 \$0	\$0 \$0	\$0
					\$0	\$80,000	\$35,000	\$115,000
43000	NAVAJO	N106(1)2&4 WETHERILL ROAD	RECONS	PE	FY2007 \$54,000	FY2008 \$19,000	FY2009 \$0	FY2007 2009 \$73,000
0106	WESTERN NAVAJO	8.7	N3343000	CE	\$0	\$100,000	\$0	\$100,000
	NAVAJO			CON	\$0	\$2.000.000	\$0	\$2.000.000
					\$54,000	\$2,119,000	\$0	\$2,173,000
43100	NAVAJO	N106(1-1)2&4 KAYENTA PHS ACCESS	RECONS	PE	FY2007 \$4,000	FY2008 \$31,000	FY2009 \$30,000	FY2007 2009 \$65,000
0106	WESTERN NAVAJO	4.2	N3343100	CE	\$0	\$0	\$0	\$0
	NAVAJO			CON	\$0	\$0	\$0	\$0
					\$4,000	\$31,000	\$30,000	\$65,000
46100	APACHE	N6461(1)1,2,4 DENNEHOTSO ACC &	RECONS		FY2007	FY2008	FY2009	FY2007 2009
6461	WESTERN NAVAJO	N313	RECONS	PE	\$17,000	\$31,000	\$0	\$48,000
0401	WESTERN NAVAU	3.4	N3346100	CE	\$0	\$0	\$0	\$0
	NAVAJO			CON	\$0	\$0	\$0	\$0
					\$17,000	\$31,000	\$0	\$48,000



Report run on: September 18, 2007 3:51 PM

APPROVED

VED

18-SEP-2007 13:47[:23] Page 1

Page 18 of 29

Project Id Route No(s) Structure No	County Agency Reservation	Project Name Length Roads mi / Bridges m	Type of Work PCAS			PROJECT TO	TALS	
48100	COCONINO	N221(1)2&4 SHONTO TO BETATAKIN	RECONS	PE	FY2007 \$5,000	FY2008 \$30.000	FY2009 \$0	FY2007 2009 \$35,00
0221	WESTERN NAVAJO	9.3		CE	\$0,000	\$0	\$0 \$0	\$
	NAVAJO		N3348100	CON	\$0 \$0	\$0 \$0	\$0 \$0	\$
					\$5,000	\$30,000	\$0	\$35,00
49800	NAVAJO	N70(1)1,2,3 GRAND FALLS	RECONS	PE	FY2007 \$0	FY2008 \$9,000	FY2009 \$0	FY2007 2009 \$9.00
0070	WESTERN NAVAJO	6.5		CE	\$0 \$0	\$9,000	\$0 \$0	\$9,00
	NAVAJO		N3349800	CON	\$0	\$0	\$0 \$0	s
				\$0	\$9,000	\$0	\$9,00	
49900	NAVAJO	N70(2)2&3 GRAND FALLS TO N15	RECONS	PE	FY2007 \$11,000	FY2008 \$21,000	FY2009 \$0	FY2007 2009 \$32,00
0070	WESTERN NAVAJO	6.5		CE	\$11,000 \$0	\$21,000	\$0 \$0	\$32,00
	NAVAJO		N3349900	CON	\$0 \$0	\$0	\$0 \$0	9
					\$11,000	\$21,000	\$0	\$32,00
64700	COCONINO	N16(1-1)(2-1)4 CHIP SEAL	SEALING	PE	FY2007 \$8,000	FY2008 \$11,000	FY2009 \$10,000	FY2007 2009 \$29,00
0016	WESTERN NAVAJO	14.8	N3364700	CE	\$0	\$0	\$0	S
	NAVAJO		N3304700	CON	\$0	\$0	\$0	\$
					\$8,000	\$11,000	\$10,000	\$29,00
64800	APACHE	N42(1-1)4 CHIP SEAL	SEALING	PE	FY2007 \$8,000	FY2008 \$9,000	FY2009 \$10.000	FY2007 200 \$27,00
0042	WESTERN NAVAJO	4.2	1000 1000	CE	\$0,000	\$0	\$10,000 \$0	\$21,00
	NAVAJO		N3364800	CON	\$0	\$0 \$0	\$0 \$0	s
					\$8,000	\$9,000	\$10,000	\$27,00



Region: Navajo

INDIAN RESERVATION ROADS TRANSPORTATION IMPROVEMENT PROGRAM FEDERAL LANDS HIGHWAY PROGRAM, 23 USC 204 Direct Service Tribes

Report run on: September 18, 2007 3:51 PM

APPROVED

OVED

18-SEP-2007 13:47[:23] Page 1

Page 19 of 29

State: Ariz FFS: F31	ona							
Project Id Route No(s) Structure No	County Agency Reservation	Project Name Length Roads mi / Bridges m	Type of Work PCAS			PROJECT TO	TALS	
64900	COCONINO	N15(1-1)(2-1)4 CHIP SEAL	SEALING	PE	FY2007 \$1,000	FY2008 \$3,000	FY2009 \$7.000	FY2007 2009 \$11,00
0015	WESTERN NAVAJO	14.5		CE	\$1,000	\$3,000 \$0	\$7,000 \$0	\$11,00
	NAVAJO		N3364900	CON	\$0 \$0	\$0 \$0	\$0 \$0	5
				CON	\$1,000	\$3,000	\$7,000	\$11,00
					- *			
70200	COCONINO	N6486(1)1,2 LAGUNA CREEK BRDG	RECONS	PE	FY2007 \$25,000	FY2008 \$18,000	FY2009 \$0	FY2007 2009 \$43,00
6486	WESTERN NAVAJO	N308		CE	\$25,000		\$0 \$0	\$45,00
		.9	N3370200	CON	\$0 \$0	\$15,000 \$50,000	\$0 \$0	\$15,00
	NAVAJO			CON	\$25,000	\$30,000	\$0 \$0	\$108.00
					\$20,000	\$00,000	Ç.	\$100,00
70400	COCONINO	N6923(1)1.2 SAN FRAN BRDG N318	BRIDGE		FY2007	FY2008	FY2009	FY2007 200
6923	WESTERN NAVAJO	64		PE	\$25,000	\$27,000	\$0	\$52,00
N318	NAVAJO		N3370400	CE	\$0 \$0	\$50,000	\$0	\$50,00
				CON	\$25,000	\$50.000 \$127.000	\$0 \$0	\$50.00 \$152,00
					\$25,000	\$121,000	\$ 0	\$152,00
70500	COCONINO	N6910(1)1,2 DIABLO CYN BRDG N319	BRIDGE	PE	FY2007 \$25,000	FY2008 \$25,000	FY2009 \$0	FY2007 2009 \$50,00
6910	WESTERN NAVAJO	65	N3370500	CE	\$0	\$25,000	\$0	\$25,00
N319	NAVAJO		N3370500	CON	\$0	\$150,000	\$0	\$150.00
					\$25,000	\$200,000	\$0	\$225,00
					51/0007	51/0000	-	
70600	COCONINO	N6331(1)/N6330(1)1,2&4 N310 BRDG	BRIDGE	PE	FY2007 \$24.000	FY2008 \$25,000	FY2009 \$13,000	FY2007 2009 \$62,00
6331	WESTERN NAVAJO	50	N0070606	CE	\$0	\$0	\$75,000	\$75,00
N310	NAVAJO		N3370600	CON	\$0	\$0	\$986,006	\$986.00
					\$24,000	\$25,000	\$1,074,006	\$1,123,00



Region: Navajo

INDIAN RESERVATION ROADS TRANSPORTATION IMPROVEMENT PROGRAM FEDERAL LANDS HIGHWAY PROGRAM, 23 USC 204 Direct Service Tribes

Report run on: September 18, 2007 3:51 PM

APPROVED

VED

18-SEP-2007 13:47[:23] Page

Page 20 of 29

State: Ariz	-							
FFS: F31 Project Id Route No(s) Structure No	County Agency Reservation	Project Name Length Roads mi / Bridges m	Type of Work PCA S			PROJECT TO	TALS	
70700 6732 N320	COCONINO WESTERN NAVAJO NAVAJO	N6732(1)1,2 LWR DENNEBITO BRDG N320 65	BRIDGE N3370700	PE CE CON	FY2007 \$17,000 \$0 \$0 \$17,000	FY2008 \$25,000 \$0 \$25,000	FY2009 \$10,000 \$50,000 \$45,000 \$105,000	FY2007 2009 \$52,000 \$50,000 \$45,000 \$147,000
84200 0015	COCONINO WESTERN NAVAJO NAVAJO	N15(9-1)2&4 10.3	RECONS N3384200	PE CE CON	FY2007 \$0 \$1,000 \$0 \$1,000	FY2008 \$0 \$2,000 \$0 \$2,000	FY2009 \$0 \$0 \$0 \$0	FY2007 2009 \$0 \$3,000 \$0 \$3,000
84300 0015	COCONINO WESTERN NAVAJO NAVAJO	N15(11-2)(12-2)2&4 15	RECONS N3384300	PE CE CON	FY2007 \$0 \$0 \$0 \$0	FY2008 \$0 \$5,000 \$5,000 \$10,000	FY2009 \$0 \$0 \$0 \$ 0	FY2007 2009 \$0 \$5,000 \$5,000 \$10,000
94100 6810	COCONINO WESTERN NAVAJO NAVAJO	N6810(1)1,2,3 CORN CREEK WASH NEW BRDG .2	RECONS N3394100	PE CE CON	FY2007 \$0 \$0 \$0 \$0	FY2008 \$25,000 \$0 \$25,000	FY2009 \$18,000 \$0 \$0 \$18,000	FY2007 2009 \$43,000 \$0 \$0 \$43,000
70300 6720	COCONINO WESTERN NAVAJO NAVAJO-HOPI JT. USE	N6720(1)1,2 DINNEBITO WASH BRG N309 .5	RECONS N3370300	PE CE CON	FY2007 \$20,000 \$0 \$0 \$20,000	FY2008 \$5,000 \$20,000 \$150,000 \$175,000	FY2009 \$0 \$0 \$0 \$0	FY2007 2009 \$25,000 \$20,000 \$150,000 \$195,000



Report run on: September 18, 2007 3:51 PM

APPROVED

VED

18-SEP-2007 13:47[:23] Page

Page 21 of 29

legion: Nav State: Ariz FFS: F31	ona								
Project Id Route No(s) Structure No	County Agency Reservation	Project Name Length Roads mi / Bridges m	Type of Work PCAS				PROJECT TO		
24100	APACHE	N7(2-2)2&4 PARK SERVICE BNDY	RECONS	PE	FY2007	\$0	FY2008 \$40,000	FY2009 \$15,000	FY2007 2009 \$55,000
0007	CHINLE	8.2	N3524100	CE		\$0	\$0	\$0	\$0
	NAVAJO		N3524100	CON		\$0	\$0	\$0	\$0
						\$0	\$40,000	\$15,000	\$55,000
24300	APACHE	N8084(1)1,2,3 US191 - WINDMILL	RECONS	PE	FY2007	\$0	FY2008 \$70,000	FY2009 \$15,000	FY2007 2009 \$85,000
8084	CHINLE	16.3	N3524300	CE		\$0	\$0	\$0	\$0
	NAVAJO			CON		\$0	\$0	\$0	\$(
						\$0	\$70,000	\$15,000	\$85,000
25400	NAVAJO CHINLE	N4(4-3)/N810(1)2&4 PW TO BC WASH 8.5	RECONS	PE	FY2007 \$2	23,000	FY2008 \$37,000	FY2009 \$0	FY2007 2009 \$60,000
0004		8.5	N3525400	CE		\$0	\$150,000	\$0	\$150,000
0004 0004	NAVAJO			CON	\$6.9	80.552	\$1.000.000	\$0	\$7.980.55
0810 0810					\$7,0	03,552	\$1,187,000	\$0	\$8,190,552
25700	APACHE	N13(8)2&4	RECONS	PE	FY2007	\$0	FY2008 \$0	FY2009 \$0	FY2007 2009
0013	CHINLE	5.3		CE	S	25,000	\$5,000	\$0	\$30,000
	NAVAJO		N3525700	CON		40,000	\$605,000	\$0	\$645,000
					\$	65,000	\$610,000	\$0	\$675,000
26100	APACHE	N12(13-2)1,2&4	RECONS	PE	FY2007	\$0	FY2008 \$14,000	FY2009 \$0	FY2007 2009 \$14,000
0012	CHINLE	9.9	N3526100	CE		\$0	\$0	\$0	\$0
	NAVAJO		143320100	CON		\$0	\$0	\$0	\$0
						\$0	\$14,000	\$0	\$14,00



gion: Nav	ajo							
State: Ariz	•							
FFS: F31			T (11)					
roject Id oute No(s) tructure No	County Agency Reservation	Project Name Length Roads mi / Bridges m	Type of Work PCA S			PROJECT TO		
27400	APACHE	N27(2-1)/N271(1-1)2&4	RECONS	PE	FY2007 \$0	FY2008 \$0	FY2009 \$0	FY2007 2009 \$
	CHINLE	9.2		CE	\$150,000	\$50,000	\$15,000	\$215,00
0027	NAVAJO		N3527400	CON	\$35,000	\$40,000	\$0	\$75,00
0027 0271 0271					\$185,000	\$90,000	\$15,000	\$290,00
27500	APACHE	N27(2-2)2&4 NAZLINI TO CHINLE	RECONS	PE	FY2007 \$21,000	FY2008 \$30,000	FY2009 \$0	FY2007 200 \$51,00
0027	CHINLE	4.1	N3527500	CE	\$0	\$0	\$0	:
	NAVAJO		10021000	CON	\$0	\$0	\$0	ę
					\$21,000	\$30,000	\$0	\$51,0
27600	APACHE	N12(19-4)2&4 WHEATFLD TO LUK	RECONS	PE	FY2007 \$13,000	FY2008 \$27,000	FY2009 \$10,000	FY2007 200 \$50,00
0012	CHINLE	10.3	10507000	CE	\$0	\$0	\$0	
	NAVAJO		N3527600	CON	\$0	\$0	\$0	
					\$13,000	\$27,000	\$10,000	\$50,0
27900	APACHE	N64(1-2)2,4	RECONS	PE	FY2007	FY2008	FY2009	FY2007 200
0064	CHINLE	12.3		CE	\$0 \$50,000	\$0 \$25,000	\$0 \$0	\$ \$75,00
	NAVAJO		N3527900	CON	\$25,000	\$25,000	\$0 \$0	\$50.00
				CON	\$75,000	\$50,000	\$0	\$125,00
28100	APACHE	N27(2-3)2&4 CHINLE TOWARD	RECONS		FY2007	FY2008	FY2009	FY2007 200
0027	CHINLE	N27(2-3)2&4 CHINLE TOWARD NAZLINI	RECONS	PE	\$0	\$45,000	\$0	\$45,00
0027	UNINE	6.3	N3528100	CE	\$0	\$0	\$0	:
	NAVAJO			CON	\$0	\$0	\$0	



	Report run on: S	eptember 18, 2007 3:51 PM 🛛 🗛			18-SEP-20	007 13:47[:23]	Page 23 of	29
Region: Nav State: Ariz FFS: F31	iona							
Project Id Route No(s) Structure No	County Agency Reservation	Project Name Length Roads mi / Bridges m	Type of Work PCAS			PROJECT TO		
29100	NAVAJO	N4(2-2)/N41(1-1)2&4	RECONS	PE	FY2007 \$0	FY2008 \$0	FY2009 \$0	FY2007 2009 \$0
	CHINLE	9.6		CE	\$225,000	\$25,000	\$0 \$0	\$250,000
0004	NAVAJO		N3529100	CON	\$800,000	\$10,000	\$0 \$0	\$810,000
0004 0041				oon	\$1,025,000	\$35,000	\$0	\$1,060,000
0041								
					FY2007	FY2008	FY2009	FY2007 2009
29200	NAVAJO	N8066(2)/N59(2-1)2&4 KITSILLE SCH	RECONS	PE	\$35,000	\$5,000	\$0	\$40,000
0050	CHINLE	7	N3529200	CE	\$0	\$200,000	\$0	\$200,000
0059 0059	NAVAJO			CON	\$6,000,000	\$3,500,000	\$0	\$9,500,000
8066 8066					\$6,035,000	\$3,705,000	\$0	\$9,740,000
29300	NAVAJO	N8066(3)2&4	RECONS		FY2007	FY2008	FY2009	FY2007 2009
8066	CHINLE	8.1	RECONS	PE	\$0	\$23,000	\$50,000	\$73,000
0000	NAVAJO	0.1	N3529300	CE	\$0	\$0	\$0	\$0
	10/07/00			CON	\$0	\$0	\$0	\$0
					\$0	\$23,000	\$50,000	\$73,000
40300	APACHE	N8077&N8078(1-1)2&4	RECONS	PE	FY2007 \$5,000	FY2008 \$5,000	FY2009 \$0	FY2007 2009 \$10,000
	CHINLE	3.2	N3540300	CE	\$0	\$125,000	\$0	\$125,000
8077 8077	NAVAJO		N5540500	CON	\$6,700,000	\$150.000	\$0	\$6.850.000
8078					\$6,705,000	\$280,000	\$0	\$6,985,000
8078								
42100	NAVAJO	N67(1)/N671(1)1, 2&4 LOW MNT	RECONS		FY2007	FY2008	FY2009	FY2007 2009
42100	CHINLE	W/NEW BRDG	REGONO	PE	\$0	\$5,000	\$10,000	\$15,000
0067		7	N3542100	CE	\$0	\$0	\$0	\$0
0067	NAVAJO			CON	\$0	\$0	\$0	\$0
0673 0673					\$0	\$5,000	\$10,000	\$15,000



NAVAJO

INDIAN RESERVATION ROADS TRANSPORTATION IMPROVEMENT PROGRAM FEDERAL LANDS HIGHWAY PROGRAM, 23 USC 204 Direct Service Tribes

	Report run o	on: September 18, 2007 3:51 PM	APPROVED		18-S	EP-2007 13:47[:23]	Page 24 oi	f 29	
Region: Nav State: Ariz FFS: F31	-								
Project Id Route No(s) Structure No	Count Ageno Reserva	y Length	Type of Work PCAS			PROJECT 1	TOTALS		
43400	APACHE	N8090(1)2 ,3ROUGH ROCK SOUTH	RECONS	PE	FY2007	FY2008 \$5,000	FY2009 \$0	FY2007 2009 \$5,000	
8090	CHINLE	13.3	N3543400	CE	\$		\$0	\$0	
	NAVAJO		145545400	CON	\$	0 \$0	\$0	\$0	
					\$	\$5,000	\$0	\$5,000	
47100	APACHE	N8030(1)2&4 PINION LOOP	RECONS	PE	FY2007	FY2008	FY2009 \$0	FY2007 2009 \$0	
8030	CHINLE	1		CE	\$5,00		\$0	\$5,000	
	NAVAJO		N3547100	CON	\$5.00		\$0	\$5.000	
					\$10,00	0 \$0	\$0	\$10,000	
47200	APACHE	N8095(1)1.2,3 CHINLE VLLY RD	RECONS		FY2007	FY2008	FY2009	FY2007 2009	
8095	CHINLE	.9		PE CE	\$i \$i		\$15,000 \$0	\$55,000 \$0	
	NAVAJO		N3547200	CON	5		\$U \$0	\$0 \$0	
				CON	\$		\$15,000	\$55,000	
					4	\$13,000	\$10,000	\$55,500	
47300	APACHE	N8081(1)1.2.3 TAAYILKID ROAD W	/ RECONS		FY2007	FY2008	FY2009	FY2007 2009	
8081	CHINLE	BRDG		PE	\$		\$0	\$45,000	
		1.7	N3547300	CE	\$I		\$0 \$0	\$0 \$0	

CON

\$0

\$0

\$0

\$45,000

\$0

\$0

\$0

\$45,000



Region: Nav	-	eptember 18, 2007 3:51 PM	PPROVED		18-SEP-2	007 13:47[:23]	Page 25 o	f 29
State: Ariz FFS: F31	ona							
Project Id Route No(s) Structure No	County Agency Reservation	Project Name Length Roads mi / Bridges m	Type of Work PCA S			PROJECT TO		
49300	APACHE	N251(1-1)4 COTTNWD NO	RECONS	PE	FY2007 \$10,000	FY2008 \$12,000	FY2009 \$0	FY2007 2009 \$22,000
0251	CHINLE	16.3	NO5 40000	CE	\$0	\$0	\$0	\$0
	NAVAJO		N3549300	CON	\$0	\$0	\$0	\$0
					\$10,000	\$12,000	\$0	\$22,000
60300	APACHE	N4(2-3)(4-2)/N102(3-1)/N13(6-1)4 CHIP	SEALING	PE	FY2007 \$8,000	FY2008 \$0	FY2009 \$0	FY2007 2009 \$8,000
	CHINLE	SEAL		CE	\$0	\$25,000	\$0	\$25,000
0004	NAVATO	21.9	N3560300	CON	\$0	\$5,000	\$0	\$5,000
0004 0013 0013	NAVAJO				\$8,000	\$30,000	\$0	\$38,000
0102 0102								
60400	APACHE	N7(3-1)/N7A(1-1)/N27(4-2)4 CHIP SEAL	SEALING	PE	FY2007 \$7,000	FY2008 \$20,000	FY2009 \$0	FY2007 2009 \$27,000
	CHINLE	3.5	N3560400	CE	\$0	\$0	\$0	\$0
0007 0007	NAVAJO	0.0	110000100	CON	\$0	\$0	\$0	\$0
0027 0027					\$7,000	\$20,000	\$0	\$27,000
					FY2007	FY2008	FY2009	FY2007 2009
70100	APACHE	N26(1)1,2,3 N27 TO SAWMILL W/ NEW BRDG N006	RECONS	PE	\$108,000	\$48,000	\$0	\$156,000
0026	CHINLE	8.6	N3570100	CE	\$0	\$0	\$125,000	\$125,000
	NAVAJO			CON	\$0	\$0	\$6,000,000	\$6,000,000
					\$108,000	\$48,000	\$6,125,000	\$6,281,000
22500	APACHE	N12(3-3)2&4 HUNTER PT TO I40	RECONS	PE	FY2007 \$0	FY2008 \$6,000	FY2009 \$0	FY2007 2009 \$6,000
0012	FORT DEFIANCE	8	N3622500	CE	\$0	\$0	\$0	\$0
	NAVAJO		10022000	CON	\$0	\$0	\$0	\$0
					\$0	\$6,000	\$0	\$6,000



1 Sec	Report run on: Sep	tember 18, 2007 3:51 PM	APPROVED 18-SEP-2007 13			007 13:47[:23]	7 13:47[:23] Page 26 of 29			
egion: Nav State: Ariz FFS: F31	zona									
roject Id coute No(s) structure No	County Agency Reservation	Project Name Length Roads mi / Bridges m	Type of Work PCAS			PROJECT TO	TALS			
22600	APACHE	N15(2-3)2&4	RECONS	PE	FY2007 \$16,000	FY2008 \$15,000	FY2009 \$0	FY2007 200 \$31.00		
0015	FORT DEFIANCE	.5	Nacaacaa	CE	\$0	\$100,000	\$0	\$100,00		
	NAVAJO		N3622600	CON	\$0	\$1,700,000	\$0	\$1,700,00		
					\$16,000	\$1,815,000	\$0	\$1,831,00		
22700	APACHE	N15(2-4)2&4 GANADO SCH TO	RECONS	05	FY2007	FY2008	FY2009 \$0	FY2007 200		
0015	FORT DEFIANCE	CORNFIELDS		PE CE	\$17,000 \$0	\$16,000 \$0		\$33,0		
		4.2	N3622700	CON	\$0 \$0	\$0 \$0	\$0 \$0			
	NAVAJO			CON	\$17,000	\$16,000	\$0 \$0	\$33,0		
24000	APACHE	N15(2-1)(2-2)2&4 CORNFIELD TO N6	RECONS		FY2007	FY2008	FY2009	FY2007 200		
0015	FORT DEFIANCE	10.5		PE	\$0	\$21,000	\$10,000	\$31,0		
	NAVAJO		N3624000	CE	\$0 \$0	\$0 \$0	\$0 \$0			
				CON	\$0	\$0 \$21,000	\$10,000	\$31,0		
40300	APACHE	N9402(2)1,2,3 RIO PUERCO BRG	BRIDGE		FY2007	FY2008	FY2009	FY2007 200		
9402	FORT DEFIANCE	N656		PE	\$10,000	\$10,000	\$0	\$20,0		
N656		409	N3640300	CE	\$0 \$0	\$0 \$0	\$50,000 \$75,000	\$50,0		
	NAVAJO			CON	پ و \$10,000	\$0 \$10,000	\$125,000 \$125,000	\$75,00 \$145,0		
42700	APACHE	N39(1-1)(2)1,2&3 KINLICHEE BRDG	BRIDGE		FY2007	FY2008	FY2009	FY2007 200		
0039	FORT DEFIANCE	N628	DIGOC	PE	\$23,000	\$15,000	\$0	\$38,0		
N628		52	N3642700	CE	\$0	\$0	\$0			
	NAVAJO			CON	\$0	\$25,000	\$0	\$25,0		
					\$23,000	\$40,000	\$0	\$63,0		



Report run on: September 18, 2007 3:51 PM 18-SEP-2007 13:47[:23] Page 27 of 29 APPROVED Region: Navajo State: Arizona FFS: F31 Project Id County Project Name Type of Work PROJECT TOTALS Route No(s) Agency Length PCAS Structure No Reservation Roads mi / Bridges m FY2007 FY2008 FY2009 FY2007 -- 2009 43000 APACHE N9010(1)2&4 I40 TO PINE SPG RECONS PE \$325,000 \$10,000 \$0 \$335,000 FORT DEFIANCE 10 9010 CE \$0 \$125.000 \$0 \$125,000 N3643000 NAVAJO CON \$0 \$5,700,000 \$0 \$5,700,000 \$325,000 \$0 \$5,835,000 \$6,160,000 FY2007 FY2008 FY2009 FY2007 -- 2009 43400 APACHE N9073(1)1,2,3 BLUE CANYON RD W/ RECONS PE \$0 \$37,000 \$0 \$37,000 BRDG N606 9073 FORT DEFIANCE CE \$0 \$0 \$0 \$0 13.2 N3643400 CON \$0 \$0 \$0 \$0 NAVAJO \$0 \$37,000 \$0 \$37,000 FY2007 FY2008 FY2009 FY2007 -- 2009 43500 APACHE N203(1)1,2 SWITCHBACK BRDG N630 RECONS PE \$0 \$0 \$0 \$0 FORT DEFIANCE 0203 1 CE \$5,000 \$5,000 \$0 \$10,000 N3643500 NAVAJO \$0 CON \$0 \$0 \$0 \$5,000 \$5,000 \$0 \$10,000 FY2008 FY2009 FY2007 -- 2009 FY2007 43600 APACHE N203(2)1.2 .3 KINLECHEE BRDG N629 RECONS PE \$5.000 \$25,000 \$0 \$30,000 0203 FORT DEFIANCE 5.6 CE \$0 \$0 \$0 \$0 N3643600 NAVAJO \$0 \$0 \$0 \$0 CON \$5,000 \$25,000 \$0 \$30,000 FY2007 FY2008 FY2009 FY2007 -- 2009 46100 APACHE N7(4-1)2&4 SAWMILL TO FLUT RK RECONS PE \$5,000 \$15,000 \$0 \$20,000 8.8 0007 FORT DEFIANCE \$0 \$0 \$0 \$0 CE N3646100 NAVAJO CON \$0 \$0 \$0 \$0 \$5.000 \$15.000 \$0 \$20,000



Report run on: September 18, 200		OVED	18-SEP	-2007 13:47[:23]	Page 28 of	29
Region: Navajo State: Arizona FFS: F31						
Route No(s) Agency	roject Name Type of Length PCA s mi / Bridges m			PROJECT TO		
49700 APACHE N9345(2)28	4 WIDE RUINS SOUTH RECO	ONS PE	FY2007 \$55,000	FY2008 \$0	FY2009 \$0	FY2007 2009 \$55,000
9345 FORT DEFIANCE	2.6 N3649	0700 CE	\$0	\$150,000	\$0	\$150,000
NAVAJO	10043	CON	\$0	\$1,700,000	\$0	\$1,700,000
			\$55,000	\$1,850,000	\$0	\$1,905,000
63700 APACHE N12D	(1-1)4 CHIP SEAL SEAL	LING PE	FY2007 \$5,000	FY2008 \$8.000	FY2009 \$0	FY2007 2009 \$13,000
0012 FORT DEFIANCE	12.4 N3663	CE	\$0	\$0	\$0	\$0
NAVAJO	N3003	CON	\$0	\$0	\$0	\$0
			\$5,000	\$8,000	\$0	\$13,000
	,2 STEAMBOAT WASH BRID	DGE PE	FY2007 \$38,000	FY2008 \$16,000	FY2009 \$0	FY2007 2009 \$54,000
9054 FORT DEFIANCE	BRDG N645	CE	\$0	\$0	\$10,000	\$10,000
N645 NAVAJO	30 N3670	CON	\$0	\$0	\$125.000	\$125.000
NAVAJO			\$38,000	\$16,000	\$135,000	\$189,000
80100 NAVAJO N9001(1)2&4	WHITE CONE SCHOOL RECO	ONS PE	FY2007 \$4,000	FY2008 \$2,000	FY2009 \$0	FY2007 2009 \$6,000
9001 FORT DEFIANCE	ACCESS	CE	\$150,000	\$50,000	\$0	\$200,000
NAVATO	3.9 N3680	0100 CON	\$262,000	\$50,000	\$0	\$312,000
NAVAJO			\$416,000	\$102,000	\$0	\$518,000
	Stat	te Totals:	\$24,356,552	\$32,240,000	\$23,200,006	\$79,796,558



Reporting each CSTIP that meets the filter.

ER: .ocation = H-51-603 program_class_code = F31 CSTIP Type = CS



ntity Name ogram Class Code STIP Type	H51603 - Col F31 CS	Fiscal Year Fiscal Year Funding Amount	2008 457392				FIRST	PAGE FOR CST	P	
	- Arizona H51603 - Colora	ndo River				Projects on th			d and subtotaled	
PCAS	H5129200		P	hase	FY 2008 (\$)	FY 2009 (5)	FY 2010 (\$)	FY 2011 (\$)	FY 2012 (\$)	Tota
Class	R			CE	50.238	0	0	0	0	50,23
Name	CRIR 1 (19)			CONS	0	0	0	0	0	
County	012 - La Paz			PE	954	0	0	0	0	95
Project Type	SAFETY			Z	0	0	× ×	0	0	
Work Type	11			Total	51,192	0	0	0	0	51,19
PCAS	H5141100		P	hase	FY 2008 (\$)	FY 2009 (\$)	FY 2010 (\$)	FY 2011 (\$)	FY 2012 (\$)	Tot
Class	R			CE	0	49,310	0	0	0	49.31
Name	CRIR 4(1)		(CONS	0	1.064.400	0	0	0	1,064,40
County	012 - La Paz			PE	17.037	0	0	0	0	17,03
Project Type	RECONS			Z	0	0	0	0	0	
Work Type	7			Total	17.037	1,113.710	0	0	0	1,130,74
PCAS	H5141200		P	hase	FY 2008 (\$)	FY 2009 (\$)	FY 2010 (\$)	FY 2011 (\$)	FY 2012 (\$)	Tot
Class	R			CE	0	69,500	0	0	0	69.50
Name	CRIR 12(1)		(CONS	ŏ	935,601	õ	ŏ	ŏ	935,60
County	012 - La Paz			PE	26.393	0	ŏ	ő	ŏ	26,39
Project Type	RECONS			z	20,000	õ	ŏ	ŏ	õ	
Work Type	2			Total	26,393	1,005,101	0	0	Ö	1,031,49
PCAS	H5142200		-	hase	FY 2008 (\$)	FY 2009 (\$)	FY 2010 (\$)	FY 2011 (\$)	FY 2012 (\$)	Tot
Class	R		,	CE	17,795	0	0	0	0	17.7
Name	CRIR 5(1)		(CONS	0	ő	ŏ	õ	Ď	
County	012 - La Paz			PE	ő	ő	ő	ő	õ	
Project Type	RECONS			z	ŏ	õ	õ	ñ	õ	
Work Type	7			Total	17,795	0	0	0	0	17,79
PCAS	H5142300			hase	FY 2008 (\$)	FY 2009 (\$)	FY 2010 (S)	FY 2011 (5)	FY 2012 (\$)	Tot
Class	H5142300 R		r r	CE	8,993	0	0		0	8,99
Name	R CRIR 3(3)		,	CONS	0.993	0	0	0	ő	0.5
County	012 - La Paz		,	PE	0	0	ŏ	õ	õ	
County Project Type	RECONS			Z	0	0	0	0	0	
Work Type	7			Total	8,993	0	0	0	0	8,99
	1154 40 500			lhann	FY 2008 (\$)	FY 2009 (\$)	FY 2010 (\$)	FY 2011 (\$)	FY 2012 (\$)	Tot
PCAS	H5149500			hase		FT 2009 (S)	FT 2010 (5)	PT 2011 (\$)	FT 2012 (\$)	23.07
Class	R			CE	23.072	+	0	0	ŏ	23,07
Name	CRIR 17(1)		(CONS	Ů,	0	0	0	0	
County	012 - La Paz			PE	U	<i>•</i>	0	0	0	
Project Type	RECONS			Z	0	0			0	23,07
Work Type	1			Total	23,072	0	0	0	0	23,0

25-AUG-2008 08:41 AM

9-444 R-2008

Page 2 of 3



Reporting each CSTIP that meets the filter.

ER: .ocation = H-51-603 program_class_code = F31 CSTIP Type = CS



Entity Name Program Class Code CSTIP Type	H51603 - C F31 CS	olorado River Fiscal Year Funding Amount	2008 457392						
State 04	- Arizona				Projects on th	e CSTIP withn t	his state are list	ed and subtotale	ed in this section
Location	H51603 - Colo	rado River				Covers the	at part of the res	servation within	the current state.
PCAS	H5149600		Phase	FY 2008 (\$)	FY 2009 (\$)	FY 2010 (\$)	FY 2011 (\$)	FY 2012 (\$)	Total
Class	R		CE	40,841	0	0	0	0	40,841
Name	CRIR 6 (1) (Gould Rd.	CON	\$ 41,953	0	0	0	0	41,953
County	012 - La Pa	z	PE	0	0	0	0	0	0
Project Type	RECONS		z	0	0	0	0	0	0
Work Type	6		Tota	82.794	0	0	0	0	82,794
PCAS	H5149700		Phase	FY 2008 (\$)	FY 2009 (\$)	FY 2010 (\$)	FY 2011 (\$)	FY 2012 (\$)	Total
Class	R		CE	18,724	0	0	0	0	18,724
Name	CRIR 113 (1	1) 10th Ave.	CON	107,228	0	0	0	0	107,228
County	012 - La Pa	z	PE	0	0	0	0	0	0
Project Type	RECONS		Z	0	0	0	0	0	0
Work Type	7		Tota	125,952	0	0	0	0	125,952
PCAS	H5149800		Phase	FY 2008 (\$)	FY 2009 (\$)	FY 2010 (\$)	FY 2011 (\$)	FY 2012 (\$)	Total
Class	R		CE	10,902	0	0	0	Ő	10,902
Name	CRIR 8 (1) I	Little Rd.	CON	92,074	0	0	0	0	92,074
County	012 - La Pa	z	PE	0	0	0	0	0	0
Project Type	RECONS		Z	0	0	0	0	0	0
Work Type	7		Tota	102,976	0	0	0	0	102,976
PCAS	H5173100		Phase	FY 2008 (\$)	FY 2009 (\$)	FY 2010 (\$)	FY 2011 (\$)	FY 2012 (\$)	Total
Class	B		CE	0	0	0	0	0	0
Name	CRIR 1(21)		CON		0	0	0	0	0
County	012 - La Pa	z	PE	1,188	5,107	54,328	0	0	60.623
Project Type	BRIDGE		z	0	0	0	0	0	0
Work Type	BO		Tota			54,328	0		60,623
Location Subtot	al			457,392	2,123,918	54,328	0	-	2,635,638
State Subtotal		the second s		457,392	2,123,918		0	0	2,635,638
CSTIP Subtotal				457,392	2,123,918	54,328	0	0	2,635,638
Report Total				457,392	2,123,918	54,328	0	0	2.635.638

Page 3 of 3



Reporting each CSTIP that meets the filter.

ER: .ocation = H-51-604 program_class_code = F31 CSTIP Type = CS



ogram Class Code TIP Type	H51634 - Fort Mojave F31 Fiscal Year CS Funding Amount	2008 71460			FIRST	PAGE FOR CST	IP	
	4 - Arizona			Projects on th			and subtotaled in t	
Location	H51604 - Fort Mojave				Covers the	at part of the res	ervation within the cu	irrent state.
PCAS	H5163200	Phase	FY 2008 (\$)	FY 2009 (\$)	FY 2010 (\$)	FY 2011 (\$)	FY 2012 (\$)	Tot
Class	R	CE	35,652	10,130	0	0	0	45,7
Name	MOIR 101(2)	CONS	0	2,000	0	0	0	2,0
County	015 - Mohave	PE	0	0	0	0	0	
Project Type	SEALING	Z	0	0	Q	Û	Q	
Work Type	7R	Total	35,652	12,130	0	0		47.7
Location Subto	itad		35,652	12,130	0	0	0	47,7
			0.0.000	10 100				
			35,652	12,130	0	0	0	47.7
	6 - California H51604 - Fort Mojave		35,652		e CSTIP withn t	his state are liste	0 ad and subtotaled in t ervation within the cu	47,7 his section
tate 0		Phase	35,652 FY 2008 (\$)		e CSTIP withn t	his state are liste		47,7 this section urrent state.
itate 0 Location	H51604 - Fort Mojave	Phase CE		Projects on th	e CSTIP withn th Covers the	his state are liste at part of the res	ervation within the cu	47,7 this section urrent state. To
tate 04 Location PCAS	H51604 - Fort Mojave H5163300		FY 2008 (\$)	Projects on th	e CSTIP withn th Covers the	his state are liste at part of the res	ervation within the cu	47,7 this section urrent state. <u>To</u> 25.0
Location PCAS Class	H51604 - Fort Mojave H5163300 R	CE	FY 2008 (\$) 25,000	Projects on th	e CSTIP withn th Covers the	his state are liste at part of the res	ervation within the cu	47,7 this section urrent state. <u>To</u> 25.0
tate 04 Location PCAS Class Name	H51604 - Fort Mojave H5163300 R MOIR201(2) 071 - San Bernardino SEALING	CE CONS PE Z	FY 2008 (\$) 25,000 10,808 0 0	Projects on th FY 2009 (\$) 0 1,000 0 0	e CSTIP withn ti Covers the FY 2010 (\$) 0 0 0 0 0	his state are liste at part of the res FY 2011 (\$) 0 0 0 0	ervation within the cu	47,7 this section irrent state. <u>To</u> 25,0 11,8
tate 04 Location PCAS Class Name County Project Type Work Type	H51604 - Fort Mojave H5163300 R MOIR201(2) 071 - San Bernardino SEALING 7R	CE CONS PE	FY 2008 (\$) 25,000 10,808 0 0 35,808	Projects on th FY 2009 (\$) 0 1,000 0 1,000	e CSTIP withn to Covers that FY 2010 (\$) 0 0 0 0 0 0 0 0	his state are liste at part of the res FY 2011 (\$) 0 0 0 0 0 0 0	ervation within the cu	47,7 this section prrent state. <u>To</u> 25.0 11,8 36,8
tate 04 Location PCAS Class Name County Project Type Work Type Location Subto	H51604 - Fort Mojave H5163300 R MOIR201(2) 071 - San Bernardino SEALING 7R	CE CONS PE Z	FY 2008 (\$) 25,000 10,808 0 0 35,808 35,808	Projects on th FY 2009 (\$) 1,000 0 0 1,000	e CSTIP withn to Covers the FY 2010 (\$) 0 0 0 0 0 0 0 0 0	his state are liste at part of the res FY 2011 (\$) 0 0 0 0 0 0 0 0 0	ervation within the cu	47.7 this section irrent state. To 25.0 11,8 <u>36.8</u> 36.8
tate 0 Location PCAS Class Name County Project Type Work Type Location Subto tate Subtotal	H51604 - Fort Mojave H5163300 R MOIR201(2) 071 - San Bernardino SEALING 7R	CE CONS PE Z	FY 2008 (\$) 25,000 10,808 0 0 35,808 35,808 35,808	Projects on th FY 2009 (\$) 0 1,000 1,000 1,000	e CSTIP withn to Covers that FY 2010 (\$) 0 0 0 0 0 0 0 0	his state are liste at part of the res FY 2011 (\$) 0 0 0 0 0 0 0	ervation within the cu	47,7 this section irrent state. To 25.0 11,8 36,8 36,8 36,8
itate 04 Location PCAS Class Name County Project Type Work Type	H51604 - Fort Mojave H5163300 R MOIR201(2) 071 - San Bernardino SEALING 7R	CE CONS PE Z	FY 2008 (\$) 25,000 10,808 0 0 35,808 35,808	Projects on th FY 2009 (\$) 1,000 0 0 1,000	e CSTIP withn to Covers the FY 2010 (\$) 0 0 0 0 0 0 0 0 0	his state are liste at part of the res FY 2011 (\$) 0 0 0 0 0 0 0 0 0	ervation within the cu	47,7 his section



Reporting each CSTIP that meets the filter.

ER: .ocation = H-52-607 program_class_code = F31 CSTIP Type = CS



ntity Name rogram Class Code STIP Type	H52607 - Fort Apache F31 Fiscal Year CS Funding Amount	2008 1299463			FIRST	PAGE FOR CST	P	
State 04	- Arizona			Projects on th	o CSTIP witho #	his state are list	ed and subtotaled in	this section
	H52607 - Fort Apache			riojecte on un			ervation within the	
CONTRACTOR OF		125.27						277
PCAS	H5233100	Phase	FY 2008 (\$)	FY 2009 (\$)	FY 2010 (\$)	FY 2011 (\$)	FY 2012 (\$)	To
Class	R	CE	0	0	84,879	0	•	84.8
Name	FAIR 4(2)	CONS	0	0	1,065,551	0	0	1.065.5
County	007 - Gila	PE	0	29.079	1,500	0	0	30,
Project Type	RECONS	z	0	0	0	0	0	-
Work Type	7	Total	0	29,079	1,151,930	0	0	1,181,0
PCAS	H5239300	Phase	FY 2008 (\$)	FY 2009 (\$)	FY 2010 (\$)	FY 2011 (S)	FY 2012 (\$)	То
Class	R	CE	0	176.647	25,000	0	0	201.
Name	FAIR 310 (1) Cooley Rd.	CONS	ő	2,605,000	0	ő	õ	2,605,
County	017 - Navaio	PE	Ő	31,330	õ	0	õ	31.
Project Type	RECONS	z	Ő	0	0	0	õ	
Work Type	7	Total	0	2,812.977	25,000	0	0	2,837,
	15000400	Ohana	FV 2000 /21	FY 2009 (\$)	FY 2010 (\$)	FY 2011 (\$)	FY 2012 (\$)	т
PCAS	H5239400	Phase	FY 2008 (\$)	PT 2009 (\$)		PT 2011 (3)	PT 2012 (\$)	95.
Class	R	CE	95,014		0	0	Ŭ,	95,
Name	FAIR 6 (1) CEDAR CREEK STS	CONS	0	0	0	0	0	
County	007 - Gila	PE	0	0	0	0	U	
Project Type	RECONS	Z	0	0	0		0	
Work Type	6	Total	95,014	0	0	0	0	95,
PCAS	H5239600	Phase	FY 2008 (\$)	FY 2009 (\$)	FY 2010 (\$)	FY 2011 (\$)	FY 2012 (\$)	T
Class	R	ĆE	0	0	0	0	0	
Name	FAIR 111(1)	CONS	0	0	0	0	0	
County	001 - Apache	PE	31,639	0	0	0	0	31.
Project Type	RECONS	Z	0	0	0	0	0	
Work Type	7	Total	31,639	0	0	0	0	31.
PCAS	H5239700	Phase	FY 2008 (\$)	FY 2009 (\$)	FY 2010 (\$)	FY 2011 (\$)	FY 2012 (\$)	т
Class	R	CE	0	0	0	0		
Name	FAIR 1 (3) River Rd. Bridge	CONS	0	ő	ŏ	ŏ	ŏ	
County	017 - Navajo	PE	25,506	56,506	0	ő		82.
Project Type	RECONS	Z	20,000	00,000	õ	0	ő	02,
Work Type	B16	Total	25.506	56,506	0	0	0	82.
			EN 0000 (4)		EV 2040 /81	EV 0044 (6)	EX 2042 (8)	-
PCAS	H5239800	Phase	FY 2008 (\$)	FY 2009 (\$)	FY 2010 (\$)	FY 2011 (\$)	FY 2012 (\$)	28.
Class	R	CE	18.509	10,000	0	0	0	
Name	FAIR 1(4)	CONS	385,535	0	0	0	0	385,
County	017 - Navajo	PE	3,677	0	0	0	0	3,
Project Type	OVRLAY	Z	0	0	0	0	0	
Work Type	7R	Total	407,721	10,000	0	0	0	417.1

25-AUG-2008 08:46 AM

R.MD 19-54R-2008



Reporting each CSTIP that meets the filter.

TER: .ocation = H-52-607 program_class_code = F31 CSTIP Type = CS



							2008	Fiscal Year	H52607 - Fo F31	Entity Name Program Class Code
							1299463	Funding Amount	CS	CSTIP Type
section	and subtotaled in thi	are lister	nis state are	e CSTIP witho th	Projects on th				- Arizona	State 04
	ervation within the cure							Apache	H52607 - Fort /	
Total	FY 2012 (\$)	1 (\$)	FY 2011 (\$	FY 2010 (\$)	FY 2009 (\$)	FY 2008 (\$)	Phase		H5242300	PCAS
63,273	0	0		0	0	63,273	CE		R	Class
0	0	0		0	0	0	CONS		FAIR 40(1)	Name
0	0	0		0	0	0	PE		007 - Gila	County
0	Q	0		0	0	0	z		RECONS	Project Type
63,273	0	0		0	Û	63,273	Total		7	Work Type
Total	FY 2012 (\$)	1 (\$)	FY 2011 (\$	FY 2010 (\$)	FY 2009 (\$)	FY 2008 (\$)	Phase		H5243200	PCAS
69,033	0	0		0	0	69,033	CE		R	Class
0	0	0		0	0	0	CONS		FAIR 39(1)	Name
1.802	0	0		0	1,802	0	PE		007 - Gila	County
Q	0	0		0	0	0	Z		RECONS	Project Type
70,835	0	0		0	1,802	69,033	Total		6	Work Type
Total	FY 2012 (\$)	1 (\$)	FY 2011 (\$	FY 2010 (\$)	FY 2009 (\$)	FY 2008 (\$)	Phase		H5249100	PCAS
114,909	0	0		0	0	114,909	CE		R	Class
0	0	0		0	0	0	CONS	Hatchery Rd.	FAIR 69 (1) I	Name
1,101	0	0		0	1,101	0	PE)	017 - Navajo	County
0	<u>0</u>	0		0	0	0	z		RECONS	Project Type
116,010	0	0		0	1,101	114,909	Total		7	Work Type
Total	FY 2012 (\$)	1 (\$)	FY 2011 (\$	FY 2010 (\$)	FY 2009 (\$)	FY 2008 (\$)	Phase		H5262300	PCAS
30,499	0	0		0	9,938	20,561	CE		R	Class
129,864	0	Ô		0	0	129.864	CONS		FAIR 55(4)	Name
2,691	0	0		0	0	2,691	PE	2	017 - Navajo	County
0	0	0		0	0	.0	z		REHAB	Project Type
163,054	0	0		0	9,938	153,116	Total		S4	Work Type
Total	FY 2012 (\$)	1 (\$)	FY 2011 (\$	FY 2010 (\$)	FY 2009 (\$)	FY 2008 (\$)	Phase		H5271100	PCAS
43.210	0	0		0	43,210	0	CE		В	Class
106,540	0	0		0	106,540	0	CONS		FAR 651(1)	Name
0	0	0		0	0	0	PÉ	e	001 - Apach	County
0	0	0		0	0	0	z		BRIDGE	Project Type
149,750	0	0		0	149,750	0	Total		B0	Work Type
Total	FY 2012 (\$)	1 (\$)	FY 2011 (\$	FY 2010 (\$)	FY 2009 (\$)	FY 2008 (\$)	Phase		H5271200	PCAS
25,000	0	0		0	25,000	0	CE		B	Class
83,596	0	0		Ő	83,596	õ	CONS		FAIR 651(2)	Name
0	0	Ô		0	0	0	PE		001 - Apach	County
0	0	0		0	0	0	Z		BRIDĜE	Project Type
108,596	0	0		0	108,596	0	Total		B0	Work Type

25-AUG-2008 08:46 AM

4 1.1. 19-MAR-2008

Page 3 of 4



Reporting each CSTIP that meets the filter.

ER: .ocation = H-52-607 program_class_code = F31 CSTIP Type = CS



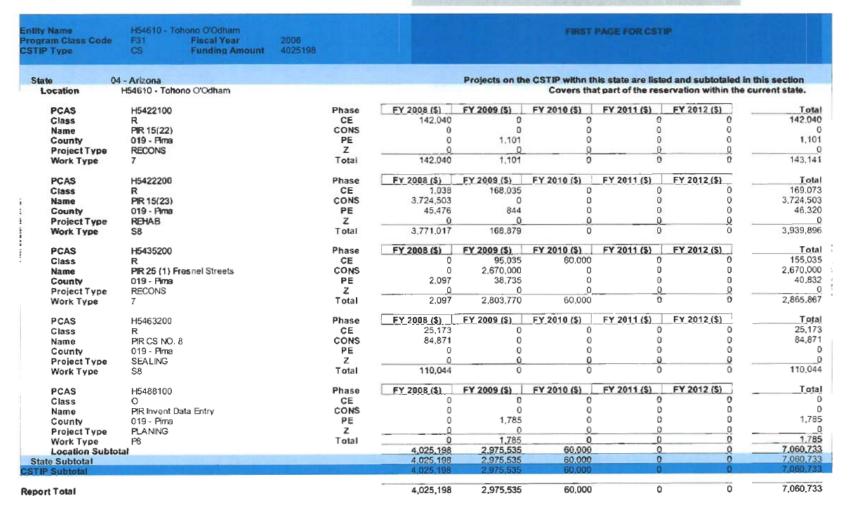
TIP Type	CS	Funding Amount	1299463							
State 04	- Arizona					Projects on th	e CSTIP withn ti	his state are list	ed and subtotak	ed in this section
Location	H52607 - Fort A	pache					Covers that	at part of the res	servation within	the current state.
PCAS	H5278300		F	phase	FY 2008 (\$)	FY_2009 (\$)	FY 2010 (\$)	FY 2011 (\$)	FY 2012 (\$)	To
Class	В			CE	0	104,642	0	C	0	104.6
Name	FAIR 60(7)			CONS	0	0	0	C	0	
County	001 - Apach	9		PE	30,633	58.501	0	C	0	89,1
Project Type	REPLACE			z	0	0	0		0	
Work Type	SD			Total	30,633	163,143	0	C	0	193.7
PCAS	H5278400		F	hase	FY 2008 (\$)	FY 2009 (\$)	FY 2010 (\$)	FY 2011 (\$)	FY 2012 (\$)	To
Class	в			CE	0	0	101.322	C	0	101.3
Name	FAIR 9(5)			CONS	0	0	0	C	0	
County	007 - Gila			PE	0	59,688	0	C	0	59.0
Project Type	BRIDGE			z	0	0	0	0	0	
Work Type	B2			Total	0	59,688	101,322	C	0	161.0
PCAS	H5288200		F	hase	FY 2008 (\$)	FY 2009 (\$)	FY 2010 (\$)	FY 2011 (\$)	FY 2012 (\$)	To
Class	0			CE	0	0	0	C	0	
Name	FAIR Trans (omm Activities		CONS	0	0	0	C	0	
County	001 - Apach	•		PE	40,935	0	0	C	0	40,
Project Type	PLANING			z	0	00	<u> </u>	0	0	
Work Type	P10			Total	40,935	0	0	C	0	40.9
PCAS	H52RM607		F	hase	FY 2008 (\$)	FY 2009 (\$)	FY 2010 (\$)	FY 2011 (\$)	FY 2012 (\$)	То
Class	R			CE	0	0	0	C	0	
Name	FT.APACHÉ	ROADS MAINT		CONS	0	0	0	0	0	
County	001 - Apach	9		PE	267,684	267,683	0	0	0	535,3
Project Type	PLANING			z	0	_0_	0	0	0	
Work Type	T3			Total	267,684	267,683	0	0		535.3
Location Subtol	al				1,299,463	3,670,263	1.278,252	0	0	6,247,9
tate Subtotal					1,299,463	3,670,263	1,278,252	C	0	6,247,
IP Subtotal					1,299,463	3.670,263	1,278,252	0	0	6,247,
ortTotal					1,299,463	3,670,263	1,278,252	0	0	6,247,9

Page 4 of 4



TER: Reporting one CSTIP.





-1 11 19-MAR-2008



TER: Reporting one CSTIP.



ntity Name rogram Class Code STIP Type		dow ell scal Year unding Amount	2008 140795				FIRST	PAGE FOR CST	•	
State 04	- Arizona					Projects on the	e CSTIP withn th	his state are liste	d and subtotaled in	this section
Location	H55613 - Fort Modo	well					Covers that	t part of the res	ervation within the	current state.
PCAS	H5564100			Phase	FY 2008 (5)	FY 2009 (\$)	FY 2010 (5)	FY 2011 (\$)	FY 2012 (\$)	Tota
Class	0			CE	16.795	5.681	0	0	0	22,476
Name	FMIR 103 (1)			CONS	0	0	0	0	0	(
County	013 - Maricopa			PE	0	0	0	0	0	(
Project Type	SEALING			Z	0	0	0	0	0	
Work Type	S8			Total	16,795	5,681	0	0	0	22,47
PCAS	H5564200			Phase	FY 2008 (\$)	FY 2009 (\$)	FY 2010 (\$)	FY 2011 (\$)	FY 2012 (\$)	Tota
Class	0			CE	0	11,203	0	0	0	11,203
Name	FMIR 106 (1)			CONS	124,000	0	0	0	0	124.000
County	013 - Maricopa			PE	0	1,000	0	0	0	1,000
Project Type	SEALING			Z	0	0	0	0	0	(
Work Type	\$8			Total	124,000	12,203	0	0	0	136,203
Location Subtot	al				140,795	17,884	0	0	0	158,679
State Subtotal					140,795	17.884	0	0	0	158,679
STIP Subtotal					140,795	17,884	0	0	0	158,679
eport Total					140,795	17,884	0	0	0	158.679



Indian Reservation Roads Programs Federal Lands Highway

TER: Reporting one CSTIP.



CSTIP Report

ntity Name rogram Class Code STIP Type	H55615 - Salt F31 CS	River Fiscal Year Funding Amount	2008 3188442	FIRST PAGE FOR CSTIP									
State 04	- Arizona					Projects on th	e CSTIP withn t	his state are list	ed and subtotal	ed in this section			
Location	H55615 - Salt Ri	ver								the current state.			
PCAS	H5543400		1	Phase	FY 2008 (\$)	FY 2009 (\$)	FY 2010 (\$)	FY 2011 (\$)	FY 2012 (\$)	Total			
Class	R			CE	97.027	0	0	0	0	97.027			
Name	SRIR 11 (4)			CONS	2.054.841	0	0	0	0	2.054.841			
County	013 - Maricop	a		PE	53.339	0	0	0	0	53,339			
Project Type	RECONS	-		7	0	0	0	Ő	Č.	0			
Work Type	7			Total	2.205.207	0	õ	0	ĉ	2,205,207			
PCAS	H5547100		1	Phase	FY 2008 (\$)	FY 2009 (\$)	FY 2010 (\$)	FY 2011 (\$)	FY 2012 (\$)	Total			
Class	R			CE	11.858	0	0	0	0	11,858			
Name	SRIR 220A			CONS	260,755	0	0	0	0	260,755			
County	013 - Maricop	a		PE	0	0	0	0	0	(
Project Type	RECONS			z	0	0	0	0	0				
Work Type	7			Total	272,613	0	0	0	Č	272,613			
PCAS	H5547200		1	Phase	FY 2008 (\$)	FY 2009 (\$)	FY 2010 (\$)	FY 2011 (\$)	FY 2012 (\$)	Tota			
Class	R			CE	30,761	15.380	0	0	C	46,141			
Name	SRIR 32 (1)			CONS	679.861	339,930	0	0	0	1.019.791			
County	013 - Maricop	а		PE	0	0	0	0	0	0			
Project Type	RECONS			z	0	0	0	0	0				
Work Type	7			Total	710,622	355,310	0	0	0	1,065,932			
Location Subtot	al				3,188,442	355,310	0	0	0	3,543,752			
State Subtotal					3,188,442	355,310	0	0	0	3.543.752			
TIP Subtotal					3,188,442	355,310	0	0	C	3,543,752			
eport Total					3,188,442	355,310	0	0	0	3.543.752			



Indian Reservation Roads Programs Federal Lands Highway

TTER: Reporting one CSTIP.



CSTIP Report

ntity Name ogram Class Code STIP Type	H55665 - Pa F31 CS	scua Yaqui Fiscal Year Funding Amount	2008 912668				FIRST	PAGE FOR CST	IP	
State 0	4 - Arizona	1.5 C				Projects on th	e CSTIP withn t	his state are liste	and subtotaled	in this section
Location	H55665 - Paso	ua Yaqui					Covers the	at part of the res	ervation within th	e current state.
PCAS	H5547300			Phase	FY 2008 (S)	FY 2009 (\$)	FY 2010 (\$)	FY 2011 (\$)	FY 2012 (\$)	Tota
Class	R			CE	0	0	0	0	0	
Name	PYIR3(1)			CONS	699,944	872,923	0	0	0	1,572,86
County	019 - Pima			PE	166,856	47,469	0	0	0	214,32
Project Type	NEWCON			Z	0	0	0	0	0	
Work Type	7			Total	866,800	920,392	0	0	0	1,787,19
PCAS	H5549300			Phase	FY 2008 (\$)	FY 2009 (\$)	FY 2010 (\$)	FY 2011 (\$)	FY 2012 (\$)	Tota
Class	R			CE	18,948	0	0	0	0	18,94
Name	PYIR 101 (5)		CONS	26,920	0	0	0	0	26,92
County	019 - Pima	F		PE	0	1.101	0	0	0	1.10
Project Type	NEWCON			Z	0	0	0	0	0	(
Work Type	7			Total	45,868	1,101	0	0	Q	46,969
Location Subto	tal				912,668	921,493	0	0	Q	1,834,161
State Subtotal	1				912,668	921,493	0	0	0	1,834,16
STIP Subtotal					912,668	921,493	0	0	0	1,834,16
eport Total					912,668	921,493	0	0	0	1,834,161



TER: Reporting one CSTIP.







tity Name ogram Class Code TIP Type	H57612 - M F31 CS	aricopa (Ak Chin) Fiscal Year Funding Amount	2008 Q			FIRST	PAGE FOR CS	TIP	
	- Arizona H57612 - Mari	copa (Ak Chin)			Projects on th				ed in this section the current state.
PCAS	H5738800		Phase	FY 2008 (\$)	FY 2009 (\$)	FY 2010 (S)	FY 2011 (\$)	FY 2012 (\$)	Tota
Class	R		CE	0	0	0	() 0	
Name	MAIR 104 (1)	CONS	0	0	0	() 0	
County	021 - Pinal		PE	0	31,422	0	() 0	31.42
Project Type	RECONS		z	0	0	0		0 0	
Work Type	7		Total	0	31,422	0	(0 0	31,42
PCAS	H5787200		Phase	FY 2008 (\$)	FY 2009 (\$)	FY 2010 (\$)	FY 2011 (\$)	FY 2012 (\$)	Tot
Class	0		CE	0	0	0	() 0	
Name	MAIR Tribal	Trans Ping	CONS	0	0	0	(0 0	E
County	021 - Pinal		PE	0	148.505	0	(0 0	148,5
Project Type	PLANING		z	0	0	0	() 0	
Work Type	P9		Total	0	148,505	0	(0 0	148,50
PCAS	H5788100		Phase	FY 2008 (\$)	FY 2009 (\$)	FY 2010 (\$)	FY 2011 (\$)	FY 2012 (\$)	Tot
Class	0		ĊE	0	0	0	() 0	
Name	MAIR Invent	t Data Entry	CONS	0	0	0	() 0	6
County	021 - Pinal		PE	0	1,118	0	() 0	1,1
Project Type	PLANING		z	0	0	0	() _ 0	
Work Type	P8		Total	0	1,118	0	() 0	1,1
PCAS	H5788700		Phase	FY 2008 (\$)	FY 2009 (\$)	FY 2010 (\$)	FY 2011 (\$)	FY 2012 (\$)	Tot
Class	R		CE	0	0	0	() 0	
Name	MAIR 108 (1	1)	CONS	0	0	0	(0 0	
County	021 - Pinal		PE	0	83,790	0	(0 0	83.7
Project Type	RECONS		z	0	0	0		00	
Work Type	7		Total	0	83,790	0			83.7
Location Subtot	at			- 0	264,835	0			264,8
tate Subtotal		Constant of the second		0	264,835	0	() 0	264,8
TIP Subtotal				0	264,835	0		0 0	264,8
oort⊤otal				0	264,835	0	(0 0	264.83



TER: Reporting one CSTIP.



itity Name ogram Class Code STIP Type	H57614 - Gila River F31 Fiscal Year CS Funding Amount	2008 276668			FIRST	PAGE FOR CST	112	
State 04	- Arizona			Projects on th	e CSTIP withn t	his state are list	ted and subtotaled	in this section
	H57614 - Gita River						servation within the	
PCAS	H5744200	Phase	FY 2008 (S)	FY 2009 (S)	FY 2010 (\$)	FY 2011 (S)	FY 2012 (S)	То
Class	R	CE	0	54,211	10,000	(64.2
Name	GRIR 104(3)	CONS	0	4.244.001	0	0	0	4,244.0
County	021 - Pinal	PE	52,794	0	0	0	0	52.7
Project Type	RECONS	z	0	0	0	0	0	
Work Type	7	Total	52,794	4,298,212	10,000	c	0	4,361.0
PCAS	H5744300	Phase	FY 2008 (\$)	FY 2009 (\$)	FY 2010 (\$)	FY 2011 (\$)	FY 2012 (\$)	То
Class	R	CE	0		50,000	0		54,6
Name	GRIR 103(1)	CONS	0		1,735,500	C	0	1,735,
County	021 - Pinal	PE	102,457	67.215	1,500	č) Ó	171.
Project Type	RECONS	z	0	0	0	0	0	
Work Type	7	Total	102.457	71.829	1,787,000	C	0	1,961,3
PCAS	H5748200	Phase	FY 2008 (\$)	FY 2009 (\$)	FY 2010 (\$)	FY 2011 (\$)	FY 2012 (\$)	т
Class	0	CE	0	0	0	C	0	
Name	GRIR 105 (1)	CONS	0	0	0	0	0 (
County	021 - Pinal	PE	0	1,000	0	C	0	1.0
Project Type	RECONS	z	0	0	0	0	0	
Work Type	7	Total	0	1.000	0	Ū.	0	1.
PCAS	H5749200	Phase	FY 2008 (\$)	FY 2009 (\$)	FY 2010 (\$)	FY 2011 (\$)	FY 2012 (\$)	T
Class	0	CE	0	0	0	C	0	
Name	GRIR 72 (1)	CONS	0	0	0	C) 0	
County	021 - Pinal	PE	0	1,000	0	C		1.0
Project Type	RECONS	Z	0		0	0	×	-
Work Type	7	Total	0	1,000	0	C	0	1.
PCAS	H5758100	Phase	FY 2008 (\$)	FY 2009 (\$)	FY 2010 (\$)	FY 2011 (\$)	FY 2012 (\$)	T
Class	R	CE	0	+	0	C		
Name	GRIR 155 (2)	CONS	0	0	0	C	0	
County	021 - Pinal	PE	0	49,500	0	C	0	49,
Project Type	RECONS	z	0	0	0	0	0	
Work Type	7	Total	0	49,500	0	c	0	49.
PCAS	H5768400	Phase	FY 2008 (\$)	FY 2009 (\$)	FY 2010 (\$)	FY 2011 (\$)	FY 2012 (\$)	Te
Class	R	CE	120,751	0	0	C		120,
Name	GRIR 1 (19)	CONS	0	0	0	C		
County	021 - Pinal	PE	666	0	0	c	· •	e
Project Type	RECONS	Z	0	0	0	C		
Work Type	7	Total	121,417	0	0	C	0	121,4

25-AUG-2008 09:17 AM

R.MD 194/AR-2008

Page 2 of 3



Indian Reservation Roads Programs Federal Lands Highway

TER: Reporting one CSTIP.



CSTIP Report

ntity Name ogram Class Code STIP Type		er scal Year inding Amount	2008 276668						
	- Arizona				Projects on th			ed and subtotale	
Location	H57614 - Gila River					Covers that	it part of the res	ervation within the	he current state.
PCAS	H5768900		Phase	FY 2008 (\$)	FY 2009 (\$)	FY 2010 (\$)	FY 2011 (\$)	FY 2012 (\$)	Tota
Class	R		CE	0	76.085	10.000	0	0	86,08
Name	GRIR 104 (2) Blac	kw ater Road	CONS	0	134,419	0	0	0	134,41
County	021 - Pinal		PE	0	0	0	0	0	
Project Type	SEALING		z	0	0	0	0	0	
Work Type	S8		Total	0	210.504	10.000	0	0	220,50
PCAS	H5769400		Phase	FY 2008 (\$)	FY 2009 (\$)	FY 2010 (\$)	FY 2011 (\$)	FY 2012 (\$)	Tota
Class	R		CE	0	50.000	10.000	0	0	60,00
Name	GRIR 68 (1) Sesa	me Rd	CONS	0	343,862	0	0	0	343,86
County	021 - Pinal		PE	0	0	0	0	0	
Project Type	OVRLAY		z	0	0	0	0	0	
Work Type	7R		Total	0	393,862	10,000	0	0	403,86
PCAS	H5769500		Phase	FY 2008 (\$)	FY 2009 (\$)	FY 2010 (\$)	FY 2011 (\$)	FY 2012 (\$)	Tot
Class	R		CE	0	50,000	10,000	0	0	60,00
Name	GRIR 72 (2) Low (er San Tan Rd	CONS	0	91,719	0	0	0	91,71
County	021 - Pinal		PE	0	0	0	0	0	
Project Type	OVRLAY		z	0	0	0	0	0	
Work Type	7R		Total	0	141,719	10,000	0	0	151,71
PCAS	H5788200		Phase	FY 2008 (\$)	FY 2009 (\$)	FY 2010 (\$)	FY 2011 (\$)	FY 2012 (\$)	Tot
Class	0		CE	0	0	0	0	0	
Name	GRIR Invent Data	Entry	CONS	0	0	0	0	0	
County	021 - Pinal		PE	0	1,785	0	0	0	1.78
Project Type	PLANING		z	0	0	0	0	0	
Work Type	Pê		Total	0	1,785	0	0	.0	1,78
Location Subtot	al			276,668	5,169,411	1,827,000	0	0	7,273,07
State Subtotal				276,668	5,169,411	1,827,000	0	0	7,273.07
TIP Subtotal				276,668	5,169,411	1,827,000	0	0	7,273,07
port Totai				276,668	5,169,411	1,827,000	0	0	7,273,07

25-AUG-2008 09:17 AM



TER: Reporting one CSTIP.



ntity Name rogram Class Code STIP Type	H58616 - Sar F31 CS	Fiscal Year Funding Amount	2008 39105			FIRST	PAGE FOR CST	riiP	
State 04	- Arizona			FIF RELLER	Projects on th	e CSTIP withn th	nis state are list	ed and subtotale	d in this section
Location	H58616 - San C	arlos			and the second	Covers that	it part of the rei	servation within t	the current state.
PCAS	H5839100		Phase	FY 2008 (\$)	FY 2009 (\$)	FY 2010 (\$)	FY 2011 (\$)	FY 2012 (\$)	Tota
Class	R		CE	16,371	0	0	C	0 0	16,37
Name	SCIR 105 (5)		CONS	0	0	0	Ċ	0	
County	009 - Grahan	n	PE	0	0	0	0	0	
Project Type	OVRLAY		z	0	0	0	0	0	
Work Type	7R		Total	16,371	0	0	C	0	16.37
PCAS	H5846300		Phase	FY 2008 (\$)	FY 2009 (\$)	FY 2010 (\$)	FY 2011 (\$)	FY 2012 (\$)	Tot
Class	R		CE	0	0	0	C	the second	
Name	SCIR 6 (9)		CONS	0	0	0	c	0	
County	007 - Gila		PE	õ	75,291	75.874	č	0	151.16
Project Type	RECONS		z	ő	0	0	Č.		101.14
Work Type	7		Total	0	75.291	75.874	c	v	151,16
PCAS	H5863400		Phase	FY 2008 (\$)	FY 2009 (\$)	FY 2010 (\$)	FY 2011 (\$)	FY 2012 (\$)	Tot
Class	8		CE	11,500	0	0	0	0	11,50
Name	SCIR CS #4		CONS	0	ō	0	č	0	
County	007 - Gila		PE	õ	õ	0	č	0	
Project Type	SEALING		z	õ	ő	0	č	0	
Work Type	S8		Total	11,500	0	0	0	0	11,50
PCAS	H5863500		Phase	FY 2008 (\$)	FY 2009 (\$)	FY 2010 (\$)	FY 2011 (\$)	FY 2012 (\$)	Tot
Class	R		CE	11,234	0	0	0	0	11.23
Name	SCIR SC#5		CONS	0	0	Ő.	õ	0	
County	007 - Gila		PE	ő	ő	ů.	0	0 0	
Project Type	SEALING		z	ő	0	0	0	0 0	
Work Type	S8		Total	11,234	0	0	C	Card and Card	11,23
PCAS	H5888100		Phase	FY 2008 (\$)	FY 2009 (\$)	FY 2010 (\$)	FY 2011 (\$)	FY 2012 (\$)	Tot
Class	0		CE	0	0	0	0		
Name	SCIR Invent D	ata Entry	CONS	ő	ŏ	õ	Č	Ő	
County	007 - Gila	Second and the g	PE	0	1,118	0	0	0	1.1
Project Type	FLANING		Z	0		0	0	0	1.1
Work Type	P8		Total	0	1,118	0	0	0	1.11
Location Subtot			TOtal	39,105	76,409	75,874	0		191,38
State Subtotal				39,105	76,409	75.874	0		191,38
ie odbiotai				55,105	1.2.1.1.1.1.1.1.1.1.1.1.1.1.1.1.1.1.1.1		and the second		and the second
tate					Projects on th	e CSTIP withn th	his state are list	ed and subtotale	d in this section



Indian Reservation Roads Programs Federal Lands Highway

"TER: Reporting one CSTIP.



00	TID	D-	mont
65	I IP	ĸe	port

ntity Name rogram Class Code STIP Type	H58616 - 5 F31 CS	San Carlos Fiscal Year Funding Amount	2008 39105							
State -						Projects on the	CSTIP withn th	ls state are liste	d and subtotaled	in this section
Location	H58616 - Sar	n Carlos				and the second sec	Covers tha	t part of the rese	ervation within the	current state.
PCAS	H5858100			Phase	FY 2008 (\$)	FY 2009 (\$)	FY 2010 (\$)	FY 2011 (\$)	FY 2012 (\$)	Tota
Class	R			CE	0	10,460	24,405	0	0	34,865
Name	SCIR 25 (1) Indian Hills Rd		CONS	0	367,000	0	0	0	367,000
County		7.010100.010101000000000		PE	0	293,600	0	0	0	293,60
Project Type	RECONS			Z	0	0	0	0	0	
Work Type	7			Total	0	671,060	24,405	0	0	695,46
Location Subto	tal				0	671,060	24,405	0	0	695,465
State Subtotal					0	671,060	24,405	0	0	695,465
STIP Subtotal					39,105	747,469	100,279	0	0	886.853
									-	886,853



Indian Reservation Roads Programs Federal Lands Highway

---- TER: Reporting one CSTIP.



CSTIP Report

ity Name gram Class Code TIP Type	H63602 - Cocopah F31 Fiscal Year CS Funding Amount	2008 146516			FIRST	PAGE FOR CST	IP	
	- Arizona			Projects on th			and subtotaled in	
Location	H63602 - Cocopah				Covers th	at part of the res	ervation within the c	urrent state.
PCAS	H6364200	Phase	FY 2008 (5)	FY 2009 (5)	FY 2010 (\$)	FY 2011 (5)	FY 2012 (\$)	То
Class	R	CE	0	12,579	0	0	0	12,5
Name	COIR CHIP SEAL NO. 2	CONS	146,294	0	0	0	0	146,2
County	027 - Yuma	PE	222	0	0	0	0	2
Project Type	SEALING	Z	0	0	0	0	0	
Work Type	S8	Total	146,516	12,579	0	0	0	159.0
PCAS	H6388100	Phase	FY 2008 (\$)	FY 2009 (\$)	FY 2010 (\$)	FY 2011 (\$)	FY 2012 (\$)	Te
Class	0	CE	0	0	0	0	0	
Name	COIR Road Inventory Data Entry	CONS	0	0	0	0	0	
County	027 - Yuma	PE	0	1,785	0	0	0	1.
Project Type	PLANING	Z	0	0	0	0	0	<u></u>
Work Type	P8	Total	0	1,785	0	0	0	1.
PCAS	H6388300	Phase	FY 2008 (\$)	FY 2009 (\$)	FY 2010 (\$)	FY 2011 (\$)	FY 2012 (\$)	
Class	0	CE	0	0	0	0	0	
Name	COIR Road inventory Update	CONS	0	0	0	0	0	
County	027 - Yuma	PE	0	55,101	0	0	0	55.
Project Type	PLANING	z	0	D	0	0	0	
Work Type	P8	Total	0	55,101	0	0	0	55
Location Subtol			146,516	69,465	0	0	0	215,
ate Subtotal			146,516	69,465	0	0	0	215.
IP Subtotal			146,516	69,465	0	0	0	215.
ort Total			146,516	69.465	0	0	0	215.



TER: Reporting one CSTIP.



ntity Name rogram Class Code STIP Type	H65608 - Hopi F31 Fiscal Year CS Funding Amount	2008 1474661			FIRST	PAGE FOR CST	IP	
State 04	- Arizona			Decision of the	- 00710			
	H65608 - Hopi			Projects on th			ed and subtotaled in ervation within the	
PCAS	H6527400	Phase	FY 2008 (5)	FY 2009 (5)	FY 2010 (S)	FY 2011 (5)	FY 2012 (\$)	Tot
Class	R	CE	0	0	0	0		
Name	HIR 4(29)	CONS	0	0	0	0	0	
County	017 - Navajo	PE	0	38,466	0	0	0	38,4
Project Type	NEWCON	Z	0	.0	0	0	0	
Work Type	7	Total	0	38,466	0	0	0	38,4
PCAS	H6538100	Phase	FY 2008 (\$)	FY 2009 (\$)	FY 2010 (\$)	FY 2011 (\$)	FY 2012 (\$)	Tot
Class	R	CE	170.485	0	0	0	0	170,4
Name	HIR 508 (1)	CONS	0	4.000	0	0	0	4.0
County	017 - Navajo	PE	0	684	0	0	0	6
Project Type	RECONS	z	0	0	0	0	0	
Work Type	7	Total	170.485	4.684	0	0	0	175,1
PCAS	H6547200	Phase	FY 2008 (\$)	FY 2009 (\$)	FY 2010 (\$)	FY 2011 (\$)	FY 2012 (S)	То
Class	R	CE	34,900	180,170	0	0	0	215,0
Name	HIR CONSOLIDATED NO.11	CONS	1.269.276	360,000	0	0	0	1,629,2
County	017 - Navajo	PE	0	2,423	0	0	0	2,4
Project Type	RECONS	Z	0	0	0	0	0	
Work Type	7	Total	1.304.176	542,593	0	0	0	1,846,7
PCAS	H6547500	Phase	FY 2008 (\$)	FY 2009 (\$)	FY 2010 (\$)	FY 2011 (\$)	FY 2012 (\$)	To
Class	R	CE	0	0	0	0	0	
Name	HIR 60(1)	CONS	0	0	0	0	0	
County	017 - Navajo	PE	0	40,357	0	0	0	40,3
Project Type	NEWCON	Z	0	0	0	_0_	0	
Work Type	7	Total	0	40,357	0	Q	0	40,3
PCAS	H6578100	Phase	FY 2008 (\$)	FY 2009 (\$)	FY_2010 (\$)	FY 2011 (\$)	FY 2012 (\$)	To
Class	В	CE	0	44,769	0	0	*	44,7
Name	HIR 58(1) BRDG H217	CONS	0	0	0	0	0	
County	005 - Coconino	PE	0	0	0	0	0	
Project Type	BRIDGE	Z	0	00	0	0	0	
Work Type	SD	Total	0	44,769	0	0	0	44,7
PCAS	H6578200	Phase	FY 2008 (\$)	FY 2009 (\$)	FY 2010 (\$)	FY 2011 (\$)	FY 2012 (\$)	To
Class	В	CE	0	50,000	0	0	0	50,0
Name	HIR 58(2) BRDG H216	CONS	0	0	0	0	0	
County	005 - Coconino	PE	0	0	0	0	0	
Project Type	BRIDGE	z	0	0	0	0	0	
Work Type	SD	Total	0	50,000	0	0	0	50,0

25-AUG-2008 10:52 AM

RIND 19-MAR-2008

Page 2 of 3



TER: Reporting one CSTIP.

e conr.



Entity Name Program Class Code STIP Type	H65608 - Hopi F31 CS	Fiscal Year Funding Amount	2008 1474661							
State 04	- Arizona			1.4.1		Projects on the	e CSTIP withn th	is state are liste	d and subtotaled	in this section
Location	H65608 - Hopi						Covers tha	t part of the res	ervation within the	a current state.
PCAS	H6588200			Phase	FY 2008 (\$)	FY 2009 (\$)	FY 2010 (\$)	FY 2011 (\$)	FY 2012 (\$)	Tota
Class	0			CE	0	0	0	0	0	
Name	HIR Road Inve	ntory Data Entry		CONS	0	0	0	0	0	
County	017 - Navajo			PE	0	8,394	0	0	0	8,39
Project Type	PLANING			z	0	0	0	0	0	
Work Type	P8			Total	0	8,394	0	0	0	8,39
Location Subto	tal				1,474,661	729,263	0	0	0	2,203,92
State Subtotal					1,474,661	729,263	0	0	0	2,203,92
STIP Subtotal					1,474,661	729,263	0	0	0	2,203,93



TER: Reporting one CSTIP.

FIRST PAGE FOR CSTIP




tity Name	H68601 - G	amp Verde & P.D.					
ogram Class Code	F31	Fiscal Year	2008				
ТІР Туре	CS	Funding Amount	0				
State	04 - Arizona					Projects on th	ie (
Location	H68601 - Carr	no Verde & P.D.				1967	
PCAS	H6838300			Phase	FY 2008 (\$)	FY 2009 (\$)	f
Class	R			CE	0	5,368	
Name	MVIR 102 (3) Larson Rd		CONS	0	56,500	
County	025 - Yava	pai		PE	0	8.052	
Project Type	RECONS			Z	0	0	
Work Type	7			Total	0	69,920	
PCAS	H6838400			Phase	FY 2008 (\$)	FY 2009 (\$)	F
C1	-			C.E.	0	E 000	

	4 - Arizona			Projects on th			ed and subtotaled i	
Location	H68601 - Camp Verde & P.D.				Covers th	at part of the res	ervation within the	current state.
PCAS	H6838300	Phase	FY 2008 (\$)	FY 2009 (\$)	FY 2010 (\$)	FY 2011 (\$)	FY 2012 (\$)	Tota
Class	R	CE	0	5.368	0	0	0	5.36
Name	MVIR 102 (3) Larson Rd	CONS	0	56,500	0	0	0	56.50
County	025 - Yavapai	PE	0	8.052	0	0	0	8.05
Project Type	RECONS	z	0	0	0	0	0	
Work Type	7	Total	0	69,920	0	0	0	69,92
PCAS	H6838400	Phase	FY 2008 (\$)	FY 2009 (\$)	FY 2010 (\$)	FY 2011 (\$)	FY 2012 (\$)	Tot
Class	R	CE	0	6.983	0	0	0	6.98
Name	YAIR 105 (2) Brown Rd.	CONS	0	73,500	0	0	0	73.5
County	025 - Yavapai	PE	0	10.473	0	0	0	10.4
Project Type	RECONS	Z	0	0	0	0	0	
Work Type	7	Total	0	90,956	0	0	0	90.95
PCAS	H6888300	Phase	FY 2008 (\$)	FY 2009 (\$)	FY 2010 (\$)	FY 2011 (\$)	FY 2012 (\$)	Tot
Class	0	CE	0	0	0	0	0	
Name	YAIR Road Inventory Data Entry	CONS	0	0	0	0	0	
County	025 - Yavapai	PE	0	1,118	0	0	0	1,1
Project Type	PLANING	Z	0	0	0	0	0	
Work Type	P8	Total	0	1,118	0	0	0	1.11
Location Subto	otal		0	161,994	0	0	0	161,99
ate Subtotal			0	161,994	0	0	0	161,9
IP Subtotal			0	161,994	0	0	0	161,95
ort Total			0	161,994	0	0	0	161,99



TER: Reporting one CSTIP.



ty Name gram Class Code fIP Type	H68605 - Ha F31 CS	vasupa) Fiscal Year Funding Amount	2008 18394			FIRST	PAGE FOR CST	TP.	
	- Arizona H68605 - Hava	supai			Projects on th				d in this section the current state.
PCAS	H6847200		Phas	e FY 2008 (5)	FY 2009 (\$)	FY 2010 (S)	FY 2011 (5)	FY 2012 (\$)	Tot
Class	R		CE		0	0	0	0	
Name	HAIR 5 (1)		CON	S 0	0	0	0	0	
County	005 - Coconi	no	PE	0	1,500	2,000	0	0	3.5
Project Type	NEWCON		Z	0	0	0	0	0	
Work Type	6		Tota	0	1,500	2,000	C	0	3,5
PCAS	H6863100		Phas	e FY 2008 (\$)	FY 2009 (\$)	FY 2010 (\$)	FY 2011 (S)	FY 2012 (\$)	To
Class	R		CE	18.394	0	0	C	0	18,3
Name	HAIR 18(8)		CON	S 0	0	0	0	0	
County	005 - Coconi	no	PE	0	0	0	0	0	
Project Type	SEALING		Z	0	0	0		0	
Work Type	\$8		Tota	18.394	0	0	C	0	18,3
PCAS	H6868100		Phas	e FY 2008 (\$)	FY 2009 (\$)	FY 2010 (\$)	FY 2011 (\$)	FY 2012 (\$)	To
Class	R		CE	0	37,985	56,977	C	0	94.9
Name	HAIR 18 (9)		CON	s 0	1,330.000	0	C	0	1,330,0
County	005 - Cocon	no	PE	0	131,138	0	C	0	131,1
Project Type	SEALING		Z	0	0	0	0	0	
Work Type	S8		Tota	0	1,499,123	56,977	C	0	1,556,
PCAS	H6888100		Phas		FY 2009 (\$)	FY 2010 (\$)	FY 2011 (\$)	FY 2012 (\$)	I
Class	0		CE		0	0	C	0	
Name		ventory Data Entry	CON		0	0	C	0	
County	005 - Cocon	no	PE	0	1,785	0	Q	0	1.3
Project Type	PLANING		Z	0	0	0	(0	
Work Type	P8		Tota		1.785			× ×	1.
Location Subtot	al			18,394	1,502,408				1.579.
tate Subtotal	Constant of the second	Section 201	and the second second	18,394	1,502,408	58,977	C	0	1,579.
IP Subtotal				18,394	1,502,408	58,977	0	0	1,579.
ort Total				18,394	1,502,408	58,977	0	0	1,579,1

RUMD 1942AR-2008



Indian Reservation Roads Programs Federal Lands Highway

TER: Reporting one CSTIP.



CSTIP Report

ntity Name	H68606 - Hu	Jalapai					FIRST	PAGE FOR CSTI	p	
rogram Class Code STIP Type	F31 CS	Fiscal Year Funding Amount	2008 2714145							
State 04	- Arizona					Projects on the	e CSTIP withn th	is state are liste	d and subtotaled in	this section
Location	H68606 - Hual	apai					Covers that	t part of the rese	ervation within the c	urrent state.
PCAS	H6844200			Phase	FY 2008 (\$)	FY 2009 (\$)	FY 2010 (\$)	FY 2011 (\$)	FY 2012 (\$)	Tota
Class	R			CE	0	131,476	120,000	0	0	251,476
Name	HUR 1 (30)			CONS	2,484,145	2,000,000	2,000,000	0	0	6,484,145
County	005 - Cocon	onino		PE	230.000	72,820	25,662	0	0	328,482
Project Type	RECONS			z	0	0	0	0	0	0
Work Type	7			Total	2,714,145	2,204,296	2,145,662	0	0	7,064,103
Location Subton	al				2,714,145	2,204,296	2,145,662	0	0	7,064,103
State Subtotal					2,714,145	2,204,296	2,145,662	0	0	7,064,103
					2,714,145	2,204,296	2,145,662	0	0	7,064,103
STIP Subtotal										

	an Reservation Road Federal Lands Hig CSTIP Repor	hway	TER:	Reporting	one CSTIP			
ntity Name rogram Class Code STIP Type	H68618 - Yavapai F31 Fiscal Year CS Funding Amount	2008 122056			FIRST	PAGE FOR CST	p	
	- Arizona H68618 - Yavapai			Projects on th			ed and subtotaled ervation within the	
Location	H68618 - Yavapai	Phase	FY 2008 (5)		Covers the	at part of the res	ervation within the	current state.
Location PCAS		Phase CE	FY 2008 (\$) 1 0	Projects on th				current state. Tota
Location PCAS Class	H68618 - Yavapai H6876100 B		0	FY 2009 (\$)	Covers the	at part of the res	ervation within the	current state. Tota 10,00
Location PCAS Class Name	H68618 - Yavapai H6876100	CE	FY 2008 (5) 1 0 115.908 6,148	FY 2009 (\$)	Covers the	at part of the res	ervation within the	current state.
Location PCAS Class Name County	H68618 - Yavapai H6876100 B YPIR 8 (1) Brdg H250 025 - Yavapai	CE	0 115,908	FY 2009 (\$)	Covers the	at part of the res	ervation within the	current state.
Location PCAS Class Name County Project Type	H68618 - Yavapai H6876100 B YPIR 8 (1) Brdg H250	CE CONS PE Z	0 115.908 6,148 0	FY 2009 (\$) 10,000 0 0 0	Covers the	at part of the res	ervation within the	current state. <u>Tota</u> 10.00 115,90 6.14
Location PCAS Class Name County Project Type Work Type	H68618 - Yavapai H6876100 B YPIR 8 (1) Brdg H250 025 - Yavapai BRIDGE SD	CE CONS PE	0 115.908 6,148 0 122,056	FY 2009 (\$) 10,000 0 0 0 10,000	Covers the FY 2010 (\$) 0 0 0 0 0 0 0	at part of the res FY 2011 (S) 0 0 0 0 0 0 0 0 0 0 0 0 0	ervation within the	current state. <u>Tota</u> 10,00 115,90 6,14 <u>132,05</u>
Location PCAS Class Name County Project Type Work Type Location Subto	H68618 - Yavapai H6876100 B YPIR 8 (1) Brdg H250 025 - Yavapai BRIDGE SD	CE CONS PE Z	0 115.908 6,148 0 122,056 122,056	FY 2009 (\$) 10,000 0 0 0	Covers the FY 2010 (\$) 0 0 0 0 0	at part of the res FY 2011 (S) 0 0 0 0 0 0 0 0 0 0 0 0 0	ervation within the	r current state. 10,00 115,90 6,14 132,05 132,05
Location PCAS Class Name County Project Type Work Type	H68618 - Yavapai H6876100 B YPIR 8 (1) Brdg H250 025 - Yavapai BRIDGE SD	CE CONS PE Z	0 115.908 6,148 0 122,056	FY 2009 (\$) 10,000 0 0 10,000 10,000	Covers the FY 2010 (\$) 0 0 0 0 0	at part of the res FY 2011 (S) 0 0 0 0 0 0 0 0 0 0 0 0 0	ervation within the	

indi	ian Reservation Road Federal Lands Hig CSTIP Repor	ghway	TER	Reporting	one CSTIP			
Entity Name Program Class Code CSTIP Type	H68674 - Yavapai-Tonto Apache F31 Fiscal Year CS Funding Amount	2008 0			FIRST	PAGE FOR CST	P	
State 04 Location	4 - Arizona H68674 - Yavapai-Tonto Apache			Projects on th			ed and subtotaled ervation within the	
Location		Phase	FY 2008 (S)	Projects on th	Covers th	at part of the res		e current state.
	H58674 - Yavapai-Tonto Apache	Phase CE	FY 2008 (\$) 0				ervation within the	e current state.
Location PCAS	H68674 - Yavapai-Tonto Apache H6888600		FY 2008 (5)		Covers th	at part of the res	ervation within the	e current state.
Location PCAS Class	H68674 - Yavapai-Tonto Apache H6888600 O	CE CONS PE	FY 2008 (5) 0 0 0		Covers th	at part of the res	ervation within the	e current state. Total 0 0
Location PCAS Class Name	H68674 - Yavapai-Tonto Apache H6888600 O TAIR Trans Ping 007 - Gila PLANING	CE CONS PE Z	FY 2008 (5) 0 0 0	FY 2009 (\$) 0 72.237 0	Covers th	at part of the res	ervation within the	e current state. Total 0 72.237 0
Location PCAS Class Name County Project Type Work Type	H68674 - Yavapai-Tonto Apache O TAIR Trans Ping 007 - Gila PLANING P10	CE CONS PE	FY 2008 (5) 0 0 0 0	FY 2009 (5) 0 72.237 0 72.237	Covers the FY 2010 (5) 0 0 0 0 0 0 0	at part of the res	ervation within the	e current state. Total 0 72,237 0 72,237
Location PCAS Class Name County Project Type	H68674 - Yavapai-Tonto Apache O TAIR Trans Ping 007 - Gila PLANING P10	CE CONS PE Z	FY 2008 (5) 0 0 0 0 0 0 0	FY 2009 (5) 0 72.237 0 72.237 72.237	Covers th	at part of the res	ervation within the	e current state. Total 0 72.237 0 72.237 72.237 72.237
Location PCAS Class Name County Project Type Work Type	H68674 - Yavapai-Tonto Apache O TAIR Trans Ping 007 - Gila PLANING P10	CE CONS PE Z	FY 2008 (S) 0 0 0 0 0 0 0 0 0 0 0	FY 2009 (5) 0 72.237 0 72.237 72.237 72.237	Covers the FY 2010 (5) 0 0 0 0 0 0 0	at part of the res	ervation within the	e current state. Total 0 72,237 0 72,237 72,237 72,237 72,237 72,237
Location PCAS Class Name County Project Type Work Type Location Subto	H68674 - Yavapai-Tonto Apache O TAIR Trans Ping 007 - Gila PLANING P10	CE CONS PE Z	FY 2008 (S) 0 0 0 0 0 0 0 0 0 0 0	FY 2009 (5) 0 72.237 0 72.237 72.237	Covers the FY 2010 (5) 0 0 0 0 0 0 0	at part of the res	ervation within the	e current state. Total 0 0

" TER: Reporting one CSTIP.



CST	IP	Re	por
031	IP	Re	hoi

ntity Name rogram Class Code STIP Type	H69617 - Kaibab F31 Fiscal Year CS Funding Amou	2008 ant 0				FIRST	PAGE FOR CST		
State 04	- Arizona				Projects on th	e CSTIP withn t	his state are list	ed and subtotale	d in this section
	H69617 - Kaibab							ervation within t	
PCAS	H6963200		Phase	FY 2008 (\$)	FY 2009 (\$)	FY 2010 (\$)	FY 2011 (\$)	FY 2012 (\$)	Tota
Class	R		CE	0	0	0	0	0	
Name	KBIR CS # 1		CONS	0	0	0	0	0	
County	015 - Mohave		PE	0	109,725	0	0	0	109.72
Project Type	SEALING		z	0	0	0	0	0	0.000
Work Type	S8		Total	0	109.725	0	0	0	109,72
PCAS	H6988400		Phase	FY 2008 (\$)	FY 2009 (\$)	FY 2010 (\$)	FY 2011 (\$)	FY 2012 (\$)	Tota
Class	0		CE	0	0	0	0	0	
Name	KBIR Tribal Trans Ping		CONS	0	0	0	0	0	
County	015 - Mohave		PE	0	281,000	0	0	0	281,00
Project Type	PLANING		z	0	0	0	0	0	
Work Type	P9		Total	0	281,000	0	0	0	281,00
Location Subtol	al			0	390,725	0	0	0	390,72
State Subtotal				0	390,725	0	0	0	390,72
TIP Subtotal				0	390,725	0	0	0	390,72
port Total				0	390.725	0	0	0	390,72



" "ER: Reporting one CSTIP.



ntity Name rogram Class Code STIP Type	H69689 - San Juan Southern Palute Tri F31 Fiscal Year 2 CS Funding Amount 0	be 008			FIRST	PAGE FOR CST	P	
	- Arizona H69689 - San Juan Southern Paiute Tribe			Projects on th			d and subtotaled ervation within th	
PCAS	H6988600	Phase	FY 2008 (\$)	FY 2009 (\$)	FY 2010 (\$)	FY 2011 (\$)	FY 2012 (\$)	Total
Class	0	CE	0	0	0	0	0	0
Name	SJPT Trans Plan	CONS	0	0	0	0	0	0
County	005 - Coconino	PE	0	154,602	0	0	0	154,602
Project Type	PLANING	Z	0	0	0	0	0	0
Work Type	P9	Total	_ 0	154,602	0	0	0	154,602
Location Subtot	ai		0	154,602	0	0	0	154,602
State Subtotal			0	154,602	0	0	0	154,602
STIP Subtotal			0	154,602	0	0	0	154,602
eport Total				154,602		0		154,602